Brittany Zimmer Sr. Advisor Regulatory Affairs

tel 519-436-5442 x5004651 Brittany.Zimmer@enbridge.com

Enbridge Gas Inc. 50 Keil Drive North, Canada

VIA EMAIL and RESS

January 18, 2023

Nancy Marconi Registrar Ontario Energy Board 2300 Yonge Street, Suite 2700 Toronto, Ontario, M4P 1E4

Dear Nancy Marconi:

Re: Enbridge Gas Inc. (Enbridge Gas) Ontario Energy Board (OEB) File No. EB-2022-0156 **Selwyn Community Expansion Project Application and Evidence - Redacted**

Enclosed please find the redacted application and evidence for the Selwyn Community Expansion Project ("Project").

In accordance with the OEB's Practice Direction on Confidential Filings, Enbridge Gas is requesting confidential treatment of the following exhibits. Details of the specific information and reasons for confidential treatment are set out below:

Exhibit	Description of Document	Confidential Information Location	Brief Description	Basis for Confidentiality
Exhibit F-1-1 Attachment 1	Environmental Report	Pages 113, 114 Pages 176, 177, 178, 269, 271, 272, 273 to 275. Pages 279, 280, 282, 283, 284, 286, 287, 288, 289, 291 to 297	Personal Information	The redactions relate to the names and contact information of property owners. This information should not be disclosed in accordance with the Freedom of Information and Protection of Privacy Act.

				Pursuant to section 10 of the OEB's Practice Direction on Confidential Filings, such information should not be provided to parties to a proceeding.
Exhibit G-1-1 Attachment 3	Landowner List	Pages 1-10	Personal Information	The redactions relate to the names and contact information of property owners. This information should not be disclosed in accordance with the Freedom of Information and Protection of Privacy Act. Pursuant to section 10 of the OEB's Practice Direction on Confidential Filings, such information should not be provided to parties to a proceeding.

The unredacted confidential Exhibits will be sent separately via email to the OEB.

The above noted submission has been filed electronically through the OEB's RESS and will be made available on Enbridge Gas's website.

If you have any questions, please contact the undersigned.

Sincerely,

(Original Digitally Signed)

Brittany Zimmer Sr. Advisor, Leave to Construct Applications

Filed: 2023-01-18 EB-2022-0156 Exhibit A Tab 1 Schedule 1 Page 1 of 2

EXHIBIT LIST

A –	GENERAL
-----	----------------

G

1

1

<u>A – GENE</u>	<u>RAL</u>		
<u>EXHIBIT</u>	<u>TAB</u>	SCHEDULE	DESCRIPTION
Α	1 2	1 2 1	Exhibit List Glossary Application Attachment 1 – Project Map
<u>B – PROJI</u>	ECT NEE	<u>D</u>	
В	1	1	Project Need Attachment 1 – June 9, 2021 - Ontario Government NGEP Phase 2 Press Release Attachment 2 – March 12, 2020 – Letter of Support Attachment 3 – May 6, 2022 – Letter of Support Attachment 4 – Forum Research Report
C – ALTER	RNATIVES	<u>S</u>	
С	1	1	Alternatives
D – PROP	OSED PF	ROJECT, ENGINE	EERING AND CONSTRUCTION
D	1	1	Proposed Project, Engineering and Construction Attachment 1 – November 7, 2022 – TSSA Letter
	2	1	Proposed Construction Schedule
<u>E – PROJI</u>	ECT COS	TS & ECONOMIC	<u>CS</u>
E	1	1	Cost & Economics Attachment 1 – Key Input Parameters, Values and Assumptions Attachment 2 – DCF Analysis
F – ENVIR	ONMENT	TAL MATTERS	Addominant 2 Doi Analysis
F	1	1	Environmental Matters Attachment 1 – Environmental Report (Redacted) Attachment 2 – Consultation Log
G – LAND	S MATTE	RS AND AGREE	MENTS .

Land Matters and Agreements
Attachment 1 –Temporary Land Use Agreement
Attachment 2 – Pipeline Easement Agreement
Attachment 3 – Landowner List (Redacted)

Filed: 2023-01-18 EB-2022-0156 Exhibit A Tab 1 Schedule 1

Page 2 of 2

H – INDIGENOUS CONSULTATION

H 1 1 Indigenous Consultation

Attachment 1 – Project Description for MOE

Attachment 2 – Delegation Letter Attachment 3 – Sufficiency Letter

Attachment 4 – Indigenous Peoples Policy Attachment 5 – ICR: Summary Tables

Attachment 6 – ICR: Log and Project Correspondence

I – CONDITIONS OF APPROVAL

I 1 Conditions of Approval

Glossary of Acronyms and Defined Terms					
AA	Archaeological Assessment				
Act	Ontario Energy Board Act, 1998, S.O. 1998, c. 15, Schedule B				
Applicant	Enbridge Gas Inc.				
CIAC	Contribution in Aid of Construction				
DCF	Discounted Cash Flow				
Delegation Letter	Letter indicating that the MOE has delegated the procedural aspects of consultation to Enbridge Gas for the Project.				
E.B.O. 188	E.B.O 188 Report of the Board on Natural Gas System Expansion				
Enbridge Gas or The Company	Enbridge Gas Inc.				
EPP	Environmental Protection Plan				
ER	Environmental Report				
Cuidalinas	The OEB's Environmental Guidelines for the Location, Construction, and Operation of Hydrocarbon Pipelines and				
Guidelines	Facilities in Ontario (7 th Edition, 2016)				
HDD	Horizontal Directional Drill				
HPPE	High Pressure Polyethylene				
ICR	Indigenous Consultation Report				
IDC	Interest during construction				
IRM	Incentive Rate Mechanism				
IRP Framework	Integrated Resource Planning Framework				
MCM	Ministry of Citizenship and Multiculturalism				
MOE	Ministry of Energy				
MPAC	Municipal Property Assessment Corporation				
NGEP	Natural Gas Expansion Program				
NPS	Nominal Pipe Size				
NPV	Net Present Value				
OEB	Ontario Energy Board				
OPCC	Ontario Pipeline Coordinating Committee				
PI	Profitability Index				
Policy	Enbridge Inc. Indigenous Peoples Policy				
PR	Preferred Route				
Project	Selwyn Community Expansion Project				
Regulation	Ontario Regulation 24/19, Expansion of Natural Gas Distribution Systems				
RSP	Rate Stability Period				
SES	System Expansion Surcharge				
Specifications	Specifications outlined in Enbridge Gas's Construction and Maintenance Manual				
Stantec	Stantec Consulting Ltd.				
TSSA	Technical Standards & Safety Authority				

Filed: 2023-01-18 EB-2022-0156 Exhibit A Tab 2 Schedule 1 Page 1 of 4 Plus Attachment

ONTARIO ENERGY BOARD

IN THE MATTER OF the *Ontario Energy Board Act, 1998,* S.O. 1998, c. 15, Schedule B; and in particular sections 90(1) and 97 thereof;

AND IN THE MATTER OF an application by Enbridge Gas Inc. for an order granting leave to construct natural gas distribution pipelines and ancillary facilities that make up a Community Expansion Project to serve the Township of Selwyn in the County of Peterborough.

APPLICATION

- 1. Enbridge Gas Inc. ("Enbridge Gas" or the "Company") hereby applies to the Ontario Energy Board ("OEB") pursuant to section 90(1) of the Ontario Energy Board Act, 1998, S.O. 1998, c. 15, Schedule B (the "Act"), for an order granting leave to construct natural gas pipelines and facilities, as described herein, in the Township of Selwyn, Ontario ("Project"). The pipelines consist of:
 - (i) Approximately 1.8 km of Nominal Pipe Size ("NPS") 2 high pressure polyethylene ("HPPE") natural gas pipeline, and
 - (ii) Approximately 6.6 km of NPS 4 HPPE natural gas pipeline.
- 2. For ease of reference and to assist the OEB with preparation of the notice of application for the Project, a map of the proposed facilities is included as Attachment 1 to this Exhibit.
- 3. On June 9, 2021, the proposed Selwyn Community Expansion Project was approved to receive funding assistance as part of Phase 2 of the Government of Ontario's Natural Gas Expansion Program ("NGEP"), which provides financial support to help utilities expand natural gas distribution in communities that are

Filed: 2023-01-18 EB-2022-0156 Exhibit A Tab 2 Schedule 1 Page 2 of 4 Plus Attachment

not currently connected to the natural gas system. The Project will provide approximately 87 forecasted customers located in the Township of Selwyn with access to safe, reliable, and affordable natural gas distribution services.¹

- 4. Enbridge Gas has Franchise Agreements with the Township of Selwyn,² and Peterborough County.³ Enbridge Gas also holds a Certificate of Public Convenience and Necessity for any project work within the Township of Selwyn.⁴ These agreements allow the Company to construct, operate and add to the natural gas distribution system within all parts of the municipality.
- 5. With leave to construct approval from the OEB, construction of the Project is planned to commence in August 2023 and be placed into service by January 2024. The proposed construction schedule can be found at Exhibit D, Tab 2, Schedule 1.
- 6. Enbridge Gas intends to charge a System Expansion Surcharge ("SES") to all new customers taking gas distribution service from the Project. In accordance with the OEB's EB-2020-0094 Decision and Order, the SES will be a fixed volumetric rate of \$0.23 per cubic metre of gas to be charged in addition to Enbridge Gas's base distribution rates as approved by the OEB. The SES is proposed to be charged to all customers taking gas distribution service from the Project for a term of 40 years. Detailed information about the proposed SES and its applicability to the Project can be found in Exhibit E.

¹ 87 customers including: 66 residential and 21 commercial and industrial customers

² Township of Selwyn Franchise Agreement - EB-2011-0006 (expires March 22, 2031)

³ Peterborough County Franchise Agreement - Franchise Agreement - EB-2021-0279 (expiring February 16, 2042)

⁴ Township of Selwyn CPCN - EB-2007-0674 (dated October 25, 2007)

Filed: 2023-01-18 EB-2022-0156 Exhibit A Tab 2 Schedule 1 Page 3 of 4

Plus Attachment

- 7. If the OEB determines that it will conduct a hearing for this application, then Enbridge Gas requests that it proceed by way of written hearing in English.
- 8. Enbridge Gas requests that the OEB make the following orders:
 - (i) pursuant to section 90(1) of the Act, an Order granting leave to construct the Project; and
 - (ii) pursuant to section 97 of the Act, an Order approving the form of temporary land use agreements and easement agreements found at Exhibit G, Tab 1, Schedule 1, Attachments 1 and 2.
- 9. Enbridge Gas requests that copies of all documents filed with the OEB in connection with this proceeding be served on it and on its counsel, as follows:

(a) The Applicant: Brittany Zimmer

Sr Advisor, Leave to Construct

Applications

Address: P.O Box 2001

50 Keil Drive N Chatham, ON N7M 5M1

Telephone: (519) 436-5442

E-Mail: <u>EGIRegulatoryProceedings@enbridge.com</u>

brittany.zimmer@enbridge.com

(b) The Applicant's counsel: Henry Ren

Senior Legal Counsel Enbridge Gas Inc.

Filed: 2023-01-18 EB-2022-0156 Exhibit A Tab 2 Schedule 1 Page 4 of 4 Plus Attachment

Address for personal

nal 500 Consumers Road

Toronto, ON

M2J 1P8

Mailing Address:

P.O. Box 650

Scarborough, ON

M1K 5E3

Telephone:

service:

(416) 495-5924

Fax:

(416) 495-5994

E-Mail:

henry.ren@enbridge.com

DATED at the City of Chatham, Ontario this 18th day of January 2023.

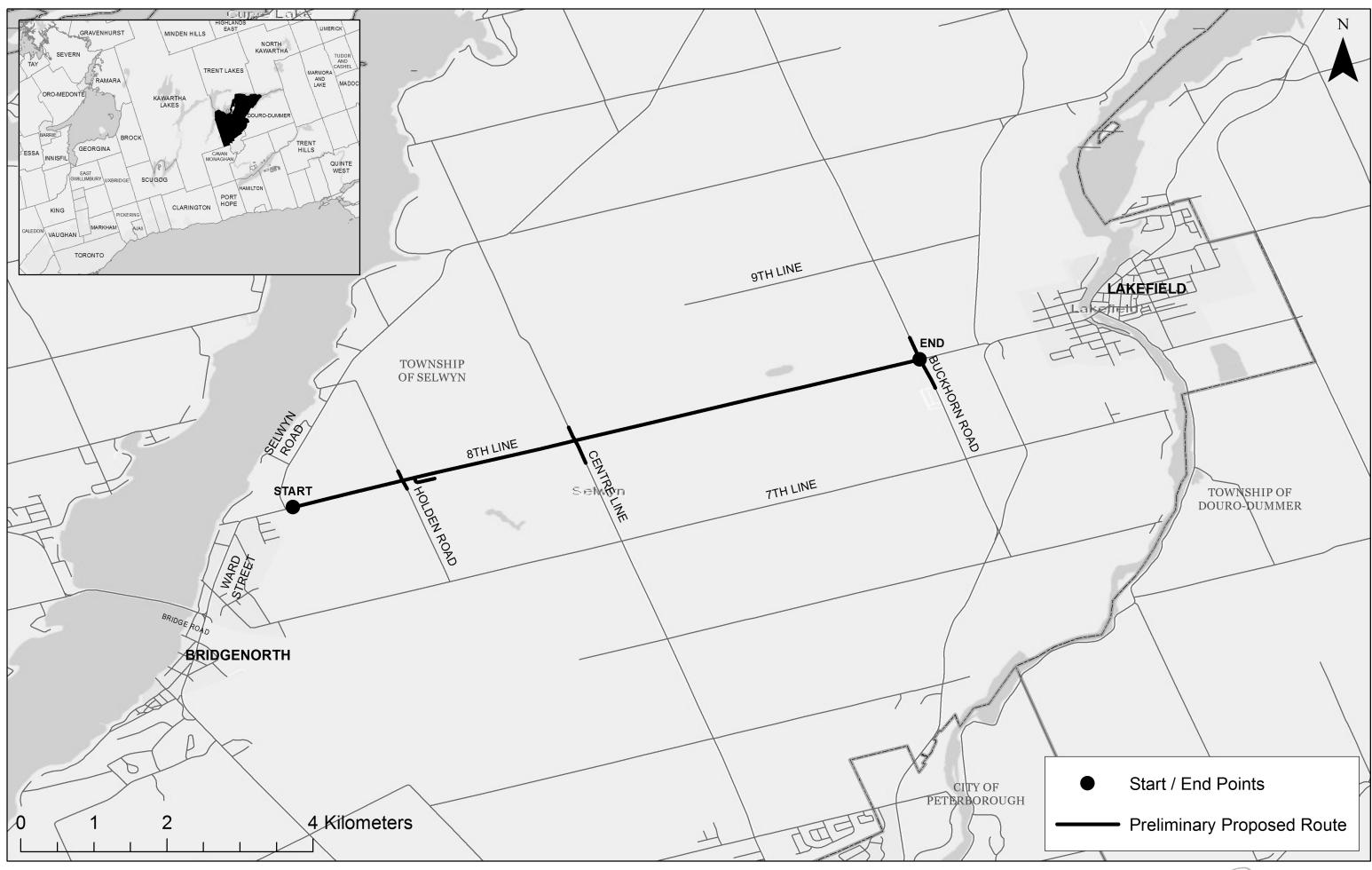
ENBRIDGE GAS INC.

(Original Digitally Signed)

Brittany Zimmer,

Sr Advisor, Leave to Construct Applications

Filed: 2023-01-18, EB-2022-0156, Exhibit A, Tab 2, Schedule 1, Attachment 1, Page 1 of 1 $Township\ of\ Selwyn\ (Eighth\ Line)$







Filed: 2023-01-18 EB-2022-0156 Exhibit B Tab 1 Schedule 1 Page 1 of 7 Plus Attachments

PROJECT NEED

<u>Introduction</u>

- 1. The Selwyn Community Expansion Project will make natural gas available to approximately 87 customers in the Township of Selwyn.¹ Expansion of Enbridge Gas's natural gas distribution system within the Township of Selwyn will further the Government of Ontario's efforts pursuant to its Natural Gas Expansion Program ("NGEP") to have gas service made available to communities in Ontario that are currently not served.
- 2. The Project is composed of:
 - 1.8 km of NPS 2 HPPE natural gas distribution pipeline,
 - 6.6 km of NPS 4 HPPE natural gas distribution pipeline, and
 - Ancillary facilities (including customer services).

The Government of Ontario NGEP

3. The Project is one of those previously approved to receive funding assistance from Phase 2 of the Government of Ontario's NGEP. The Government of Ontario describes the NGEP as follows:

The Natural Gas Expansion Program was created under the *Access to Natural Gas Act, 2018* to help expand access to natural gas to areas of Ontario that currently do not have access to the natural gas distribution system. This program encourages communities to partner with gas distributors on potential expansion projects that would not be built without additional financial support and submit information on these proposals to the Ontario Energy Board.²

¹ 87 customers including: 66 residential and 21 commercial and industrial customers

² https://www.ontario.ca/page/natural-gas-expansion-program

Filed: 2023-01-18 EB-2022-0156 Exhibit B Tab 1 Schedule 1 Page 2 of 7 Plus Attachments

- 4. As part of Phase 2 of the NGEP process, Enbridge Gas filed proposals for 207 potential community expansion and economic development projects. On June 9, 2021, the Government of Ontario announced that 28 projects across 43 communities were selected for funding under Phase 2 of the NGEP, including the Project. The press release is included as Attachment 1 to this Exhibit.
- By proceeding with the Project, Enbridge Gas will expand access to safe, reliable, and affordable natural gas service to the Township of Selwyn in direct support of the NGEP.

Delivering the Energy that Customers Want and Need

- 6. Enbridge Gas has conducted extensive consultation with the Township of Selwyn and the County of Peterborough. The Township of Selwyn has emphasized its support for the Project on multiple occasions via a council resolution dated March 12, 2020 and through a letter of support dated May 6, 2022. These letters are set out as Attachments 2 and 3 to this Exhibit.
- 7. Enbridge Gas has also held customer outreach events within the community.

 These customer-facing events were held in-person on May 4 and October 4, 2022, within the Project area. These events had high levels of attendance, and interactions between the Company and residents were very positive. During the events, interested residents were provided with contact information to follow up with Enbridge Gas's customer attachment team.
- 8. At this time, Enbridge Gas is in various stages of executing applications for natural gas attachment with approximately 40 customers (representing nearly half of the total 10-year forecasted attachments and exceeding the first year of the forecasted

Filed: 2023-01-18 EB-2022-0156 Exhibit B Tab 1 Schedule 1 Page 3 of 7 Plus Attachments

customer attachments for the Project set out at Table 2). Enbridge Gas will continue to engage with stakeholders, including holding additional events within the community and providing information and support to residents to ensure that forecasted customer attachments are realized.

Market Research

- 9. Enbridge Gas also retained Forum Research, a third-party independent research supplier, to conduct surveys by telephone, online and in-person of potential customers in summer 2022.
- 10. The survey informed residents and commercial/industrial consumers about the proposed Project and sought information pertaining to the characteristics of dwellings/buildings, including:
 - their nature (i.e., residential, commercial or industrial space, etc.);
 - the current fuel type relied upon; and
 - interest in converting to natural gas-fueled equipment and/or appliances.
- 11. A total of 49 surveys were completed. Results from the Forum Research Survey indicate that the split between fuel sources for residents in Selwyn is currently approximately 61% propane, 16% oil, 14% electricity, 6% wood and 2% geothermal or ground source heat pumps. 80% of respondents indicated that they would be likely (extremely likely, very likely or likely) to convert to natural gas if it were made available. Of those likely to convert, approximately 77% indicated that they would convert within 1 year of natural gas service becoming available, 21% indicated they would convert within 1-2 years of natural gas service becoming available, and the remaining 3% would convert in 2-3 years of natural gas service becoming available. The results of this survey are summarized in Attachment 4 to this Exhibit.

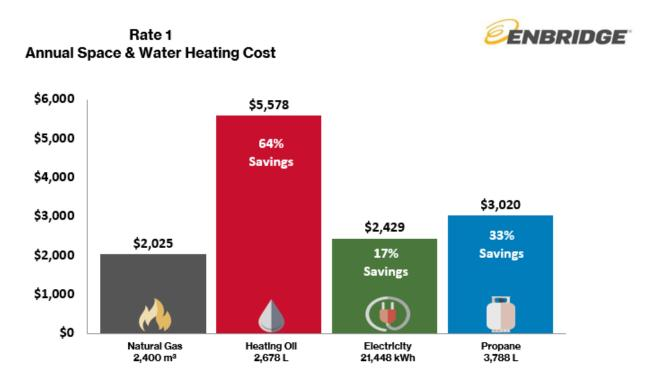
Filed: 2023-01-18
EB-2022-0156
Exhibit B
Tab 1
Schedule 1
Page 4 of 7
Plus Attachments

- 12. Enbridge Gas also conducted in-person surveys of potential commercial/industrial customers within the Project area beginning in fall 2021 to gauge interest in natural gas distribution service and to obtain customer load information.
- 13. Natural gas continues to maintain price competitiveness against other energy alternatives in Ontario. Figure 1 shows this price advantage, including the proposed \$0.23 per m³ System Expansion Surcharge ("SES"). The data set out in Figure 1 is based on January 2023 QRAM rates and is calculated assuming a typical Rate 1 residential customer consuming 2,400 m³ of natural gas per year. Based on the most recent prices available, a typical residential Rate 1 customer saves 64% compared to heating oil, 17% compared to electricity and 33% compared to propane.³ Importantly, the electricity prices utilized in Figure 1 include the Ontario Electricity Rebate which effectively suppresses the cost of electricity.

³ Oil and propane prices are based on the latest available retail prices. Electricity rates are based on Hydro One Distribution rates (Mid-density R1) as of January 1, 2023 and RPP customers that are on TOU pricing. Electricity rates include the new Ontario Electricity Rebate (OER) and exclude fixed charges. Costs have been calculated for the equivalent energy consumed and include all service, delivery and energy charges. The federal carbon charge is included for all energy types as reported. HST is not included.

Filed: 2023-01-18 EB-2022-0156 Exhibit B Tab 1 Schedule 1 Page 5 of 7 Plus Attachments

Figure 1: Annual Energy Costs & Savings Versus Natural Gas, Including SES



14. Recent pricing data for natural gas and alternative fuels continue to show cost savings despite the \$0.23/m³ SES. Table 1 below estimates the average customer in the Project area can achieve annual energy cost savings of approximately \$1,232 through conversion to natural gas. Annual energy costs by fuel type are based on the calculations used to develop Figure 1.

Filed: 2023-01-18 EB-2022-0156 Exhibit B Tab 1 Schedule 1 Page 6 of 7 Plus Attachments

Table 1: Estimated Annual Fuel Costs & Fuel Cost Savings for a Typical Rate 1

Residential Customer

Primary Fuel	Penetration Rate	Annual Bill (\$)	Annual Natural Gas Savings (\$)
Natural Gas	-	\$ 2,025.00	NA
Electricity	14%	\$ 2,429.00	\$ 404.00
Heating Oil	16%	\$ 5,578.00	\$ 3,553.00
Propane	61%	\$ 3,020.00	\$ 995.00
Mood	6%	No data	No date
Wood Geothermal/Ground		available	available
Source Heat	2%	No data	No date
Pumps		available	available
Average Annual Natura			
alternative fuel sources	5)		\$1,232

Note – Customers using wood and geothermal heat-pumps as their primary fuel source have been excluded from this table due to lack of accurate Annual Billing information and the low penetration rate within the project area.

15. Enbridge Gas has promoted and will continue to promote the efficient use of natural gas, current offers, and incentives to all residents and businesses in the Project and surrounding areas. The Company will work cooperatively with local heating contractors to encourage early conversion to natural gas.

Growth Forecast

16. Table 2 below provides the Company's expected ten-year growth forecast for customer additions in the Project area. The ten-year growth forecast has been informed by the ongoing price advantage of natural gas over other energy sources, current Municipal Property Assessment Corporation ("MPAC") data and survey results discussed above, indicating that a high level of conversions is likely.

Filed: 2023-01-18
EB-2022-0156
Exhibit B
Tab 1
Schedule 1
Page 7 of 7
Plus Attachments

Table 2: Forecasted Customer Attachments for the Project

Selwyn Customer	2024	2025	2026	2027	2028	2029	2030	2031	2032	2033	Total Forecasted
Additions											rorecasteu
Residential	25	13	8	6	4	4	2	2	1	1	66
Commercial	6	4	3	1	1						15
Industrial	3	2	1								6
Total	34	19	12	7	5	4	2	2	1	1	87

Related Enbridge Gas Projects

17. While the Project is one of many community expansion projects proposed by Enbridge Gas, the Project itself does not contain any planned future phases and is not dependent upon any previously filed leave to construct application by Enbridge Gas. This Project is designed exclusively to serve the project areas discussed above and throughout the balance of this application.

Conclusion

18. The Project is required to support the NGEP and is designed to expand access to safe, reliable, and affordable natural gas to areas of Ontario that do not currently have it. The need for the Project is directly supported by the Township of Selwyn through their request for natural gas for their constituents, and by the interest in natural gas service within the community as derived from the market research and in-person survey results.

Filed: 2023-01-18, EB-2022-0156, Exhibit B, Tab 1, Schedule 1, Attachment 1, Page 1 of 3

NEWS RELEASE

io Exp ds Access o Nau l G s i Ru l, No he d I dige ous Commu i ies

P ovince makes life mo e affo dable fo families, businesses and fa me s

June 09, 2021

Ene gy, No the n Development and Mines r

To onto — The Onta io gove nment is expanding access to natural gas across the province to help keep the cost of energy low for families, businesses and farmers. Phase 2 of the Natural Gas Expansion Program will allocate more than \$234 million to suppor that approximately 8750 connections in 43 rural, nor the nand Indigenous communities.

"Today we' e celeb ating an impo tant milestone in Onta io's ene gy histo y with Phase 2 of the Natu al Gas Expansion P og am," said P emie Doug Fo d. "We' e making good on ou p omise to delive affo dable ene gy and expand natu al gas pipelines to mo e communities, while at the same time imp oving economic development and c eating thousands of new jobs."

In addition to connecting thousands of esidential custome s ac oss Onta io, Phase 2 will suppo t economic development in the Hamilton and Niaga a a eas with expansion p ojects planned fo G imsby-Lincoln and the Hamilton Ai po t and su ounding a eas. The p ojects a e expected to c eate app oximately 5000 jobs within these communities.

"We' e sending a clea message that Onta io is open fo business," said Bill Walke, Associate Ministe of Ene gy. "As pat of ou gove nment's plan to make life mo e affo dable, we pio itized boad distibution across Onta io to help as many homes and businesses keep the cost of ene gy low, support jobs and attract new investment. This will be a game-change for these 43 communities."

The ave age household could save between \$250 to \$1,500 pe yea in ene gy costs by switching to natu al gas f om costlie fuel sou ces. Businesses a e expected to save up to 30 pe cent on ene gy costs pe yea.

Const uction fo p ojects unde Phase 2 will begin as soon as this yea , with all 28 expansion p ojects expected to be unde way by the end of 2025.

Quick F c s

- Phase 2 of the Natu al Gas Expansion P og am will allocate mo e than \$234 million to suppo t 28 new natu al gas r expansion p ojects, which a e expected to be unde way by the end of 2025.
- Two expansion p ojects will di ectly benefit Indigenous communities, specifically the Red Rock Fi st Nation and the Mohawks of the Bay of Quinte Fi st Nation.
- Since its launch in 2019, Phase 1 of the Natu al Gas Expansion P og am has suppo ted p ojects that a e fo ecast to connect ove 9,000 custome s, in 16 communities, to natu al gas.
- Phase 1 and 2 p ojects a e funded th ough a \$1-pe -month cha ge to existing natu al gas custome s.

Quo es r

Filed: 2023-01-18, EB-2022-0156, Exhibit B, Tab 1, Schedule 1, Attachment 1, Page 2 of 3

"Through ro's Naur I G s Exp so Progr m, hese projec s w II br g much ee e wae ur I g so dd o I commu es while suppor g jobs, help g o r c loc I ves me, d prov d g e erg s v gs o res de s d bus esses. We re hr lled h he Gover me of roselec ed hese projec s d look forward o work g oge her wih he prov ce d loc I mu c p I es o co ue o br g ur I g so more rohomes d bus esses."

- Cynthia Hansen

Executive Vice President & President, Gas Distribution & Storage, Enbridge Inc.

"EPC Re look $\, g$ forw ard $\, o$ exp $\, d$ $\, g$ our $\, u$ r $\, l$ g $\, s$ $\, f$ r $\, s$ ruc $\, u$ re $\, d$ co $\, e$ c $\, g$ e $\, g$ hbours $\, o$ $\, f$ ford ble, rel ble, co ve $\, e$ $\, d$ cle $\, s$ ource of $\, e$ erg $\, .$ U der he prov $\, c$ e's Ph $\, s$ e $\, 2$ exp $\, s$ o $\, ,$ more $\, f$ mil es, $\, f$ rms $\, d$ bus esses hroughou rur $\, l$ $\, r$ o $\, w$ II be ble $\, o$ ccess $\, u$ r $\, l$ g $\, s$ wh $\, l$ e $\, g$ e $\, e$ r $\, g$ eco $\, o$ mic developme $\, h$ e reg $\, o$ $\, .$ " $\, y$

- Susannah Robinson Vice President, Ontario Region, EPCOR

"Naurlgss rel ble d fford ble source of e erg for households d bus esses cross he provice, d s curre l he o l resource wihe ough flex bl d c p c o mee pek demad per odser-roud. We re ple sed o see he rogover me move forward with he exp so of urlgs o e sure bus esses c co ue oper g hroughou eco omic recover d be o d."

- Rocco Rossi

President and CEO, Ontario Chamber of Commerce

"The VGG sple sed ohe r of he ou comes from he Naur I G s Exp so progr m d he effor s of he r o gover me, Mi s ers Walker d R ckford, d ll s ff he Mi s r of E erg, Nor her Developme d Mi es, h w ll e sure cre sed ccess b l for rur l commu es d po e l gree house developme."

- Aaron Coristine

Manager of Science, Regulatory Affairs, Government Relations, Ontario Greenhouse Vegetable Growers

" Æ s ple sed o see he co u o of ur l g s exp s o o rur l d remo e commu es cross r o. N aur l g s ccess s v l o f rms d rur l bus esses, prov d g rel ble, fford ble e erg op o s w i h he po e l o dr s c ll boos bus esses oppor u es b s g fic l lower g e erg cos s."

> - Peggy Brekveld President, Ontario Federation of Agriculture

Additional Resources

- roBr gs Naur IG s o 43 Commu es wih Ph se 2 of he Naur IG s Exp so Progr m
- Naur IG s Exp so Suppor Progr m

Related Topics

Environment and Energy

Le r more bou how roproecs dresores wildlife dheevrome. I cludes forma o o coservoy dheelecrcssem. Le r more

Filed: 2023-01-18, EB-2022-0156, Exhibit B, Tab 1, Schedule 1, Attachment 1, Page 3 of 3

Media Co a

na Sajfert

Associate Ministe 's Office <u>Ana.Sajfe t@onta io.ca</u> 647-924-8720

Natasha Demetriades

Communications B anch (Ene gy) natasha.demet iades@onta io.ca 416-327-3855 r

Accessibility

P ivacy

Contact us

© Queen's P inte fo Onta io, 2012-2022 r

Filed: 2023-01-18, EB-2022-0156, Exhibit B, Tab 1, Schedule 1, Attachment 2, Page 1 of 1



EB-2019-0255 Schedule DDDD5

www.selwyntownship.ca

Via Email Steve.mcgivery@enbridge.com

March 12, 2020

Enbridge Gas Inc 101 Honda Blvd. Markham ON L6C 0M6

Attn: Steve McGivery Director, GTA East Region Operations

Dear Mr. McGivery,

Re: Ontario Energy Board (OEB) Future Natural Gas Expansion Project.

Please be advised that at its meeting held the 10th day of March, 2020 the Council of the Township of Selwyn passed the following resolution:

Resolution No. 2020 – 038 – Municipal Officer's and Staff Reports – Information/Housekeeping/Non-Controversial

Councillor Donna Ballantyne – Councillor Anita Locke – That the correspondence from Enbridge regarding the Natural Gas Expansion Program Update be received for information; and that the Township of Selwyn request that the Eighth Line of Smith from Lakefield to Bridgenorth be submitted as a proposal to the Ontario Energy Board (OEB) to be a part of the future natural gas expansion project in an effort to support local businesses, accommodate future growth and economic development in Selwyn Township and that copy of this Resolution be circulated to MPP Dave Smith and the Township's Economic Development and Business Committee.

Carried.

I trust you find this in order.

Sincerely,

Julie Parnell

Julie Parnell
Office Assistant

cc- MPP Dave Smith
Andy Mitchell – Chair, EDBC

Mailing Address PO Box 270 Bridgenorth Ontario KOL 1H0

Tel: 705 292 9507 Fax: 705 292 8964 Filed: 2023-01-18, EB-2022-0156, Exhibit B, Tab 1, Schedule 1, Attachment 3, Page 1 of 1



www.selwyntownship.ca

May 6, 2022

Enbridge Gas Inc 101 Honda Blvd. Markham ON L6C 0M6

Attn: Steve McGivery Director, GTA East Region Operations

Dear Mr. McGivery,

Re: Ontario Energy Board (OEB) Future Natural Gas Expansion Project.

The Township of Selwyn is providing this letter of support to Enbridge Gas Inc. for its application to the Ontario Energy Board for the expansion of natural gas services along the 8th Line of Smith from Bridgenorth to Lakefield.

The Township has previously stated its support for this project by passing the following resolution on March 10th, 2020:

Resolution No. 2020 – 038 – Municipal Officer's and Staff Reports – Information/Housekeeping/Non-Controversial

Councillor Donna Ballantyne – Councillor Anita Locke – That the correspondence from Enbridge regarding the Natural Gas Expansion Program Update be received for information; and

That the Township of Selwyn request that the Eighth Line of Smith from Lakefield to Bridgenorth be submitted as a proposal to the Ontario Energy Board (OEB) to be a part of the future natural gas expansion project in an effort to support local businesses, accommodate future growth and economic development in Selwyn Township and that copy of this Resolution be circulated to MPP Dave Smith and the Township's Economic Development and Business Committee.

Carried.

The expansion of natural gas along the business cluster of the 8th Line between Bridgenorth and Lakefield will boost economic development and enhance the prosperity of the local businesses along the 8th Line corridor. The Township was pleased to hear on June 9th, 2021 that the Province allocated funding to support this project.

We happily provide this letter of support to Enbridge Gas Inc. for your application to the Ontario Energy Board and trust that this project will be approved in order to support the advancement of businesses in rural Ontario.

Sincerely,

Andy Mitchell

Mayor

Mailing Address PO Box 270 Bridgenorth Ontario KOL 1HO

Tel: 705 292 9507 Fax: 705 292 8964 Filed: 2023-01-18, EB-2022-0156, Exhibit B, Tab 1, Schedule 1, Attachment 4, Page 1 of 5

180 Bloor Street West Suite 1400 Toronto, Ontario M5S 2V6 T (905) 960-3255 F (416) 960-6061 www.forumresearch.com



Natural Gas Pipeline Expansion Study -Selwyn -8th Line-

Research Report Prepared for: Enbridge Gas Limited
September 2022
FINAL

NATURAL GAS PIPELINE EXPANSION STUDY

Community: Selwyn

About the Survey:

Enbridge Gas retained the services of Forum Research, a third party research supplier, to conduct quantitative research to ascertain interest in obtaining natural gas service amongst the residential household and commercial business populations of Selwyn. The research was conducted between August 23 and September 18, 2022. Surveying was conducted door-to-door and via letters distributed to residents, with follow-up online and CATI surveys. A total of 49 surveys were completed from a list of 116 home owners, yielding a +/- 10.7% margin of error at the 95% confidence level. The level of completes represents a 42% response rate.¹

Key Findings:

- The research results indicate that the primary energy source of heat in the Selwyn area is Propane (61%), followed by Oil (16%) and Electricity (14%). Wood and Heat pumps are used by some households (6% and 2% respectively). An array of residential and commercial space heating systems is used in the community. The most prevalent one is propane forced air (55%), followed by oil forced air (14%). The remaining households use a variety of other heating systems including electric baseboard (8%), electric forced air (6%), propane fireplaces (4%), and the following systems, each used by 2% of households: propane boilers, oil fireplaces, wood stoves/fireplaces, wood forced air, outdoor wood furnaces, and geothermal or ground source heat pumps.
- With the equipment conversion cost, an additional surcharge for space and water heating
 equipment and the federal carbon pricing program, 80% of respondents overall are likely
 (extremely likely, very likely or likely) to convert their space heating systems and/or water
 heaters to natural gas (both space heater and water heater or space heating only).
- Of those likely to convert their space heating systems and/or water heaters to natural gas, 77% would do so within the first 12 months, 21% would convert within 1-2 years, and the remaining 3% would convert in 2-3 years.
- Among respondents who are likely to convert their space heating systems and/or water heaters
 to natural gas, the majority is interested (extremely interested, very interested or interested) in
 converting at least one of their other applications to natural gas as well, including their BBQs
 (64%), Fireplaces (64%), Ovens/Ranges/Stoves (54%), and Clothes Dryers (49%).
- The study indicates that the interest in converting to natural gas in the Selwyn area is above average (considering the equipment conversion cost, the additional surcharge and the federal carbon pricing program) compared to other potential conversion rates seen in our research across 42 Ontario communities (overall average interest in converting across the 42 communities is 68%).²

¹ Response Rate = (Completes + Disqualified) [1] Total Contacts. It should be noted that some of the households were seasonal, unoccupied, inaccessible, or vacant lots and were therefore not approached. This is factored into the response rate.

² The 42 Ontario communities included: Allenford, Astorville, Auburn, Augusta, Ayton, Ballinafad, Belwood, Benmiller, Brennan Line (Orillia), Cedar Springs, Cedar Springs-Burlington, Cherry Valley, Edwardsburgh-Cardinal, Eganville, Elmwood, Enniskillen, Featherstone, Glendale, Grafton, Hidden Valley, Kincardine (Lucknow/Ripley), Kincardine (other communities), Kincardine Commercial (Lucknow/Ripley), Kincardine Commercial (other communities), Lambton Shores, Meaford, Milverton, Neustadt (x2), North Bay, Prince Township, Ramara, Salford, Selwyn, Sheffield, Swiss Meadows, Turkey Point, Warwick, Washago-Orillia, Williamsford and Wroxeter Gorrie Fordwich.

Table 1. Current primary energy sources, type of system, and their likelihood to replace.

	Propane (n=30)	Oil (n=8)**	Electric (n=7)**	Wood (n=3)**	Heat Pump (n=1)**
Current primary energy source for heat	61%	16%	14%	6%	2%
Distribution by type of system:					
Propane Forced Air	55%				
Propane Boiler	2%				
Propane Fireplace	4%				
Oil Forced Air		14%			
Oil Fireplace		2%			
Electric Baseboard			8%		
Electric Forced Air			6%		
Wood Stoves/Fireplaces				2%	
Wood Forced Air				2%	
Outdoor Wood Furnace				2%	
Geothermal or Ground Source Heat Pump					2%
Likelihood to replace the heating system in next 2 years *	20%	63%	71%	0%	0%

^{*} At an aggregate level, 33% are likely to replace their heating system (extremely likely, very likely or likely).

Table 2. Likelihood to convert to natural gas.

Heat Pump (n=1)**
Ω0/
1%
3% 0%
7% 0%
1% 0%
1% 0%
3% 0%
ood Pump
2)** (n=0)**
0%
0%
% 0%
% 0%
Clothes Dryer (n=39)
49%
79 19 19 39 2) 99 99 99

^{*} Totals may not add precisely, due to rounding. ** Extremely small base.

⁽¹⁾ Considering the equipment conversion cost, a surcharge for space heating equipment and the federal carbon pricing program

⁽²⁾ Those who indicated they are likely (extremely likely, very likely or likely) to convert their space heating systems and/or water heaters to natural gas with the equipment conversion cost, a surcharge and the federal carbon pricing program

⁽³⁾ Those who are likely to convert their space heating systems and/or water heaters to natural gas with the equipment conversion cost, a surcharge and the federal carbon pricing program

Table 3: Water heating (base: all respondents).

	Total (n=49)	Electric (n=40)	Propane (n=8)**	Oil (n=1)**
1. Penetration		82%	16%	2%
2. Own water heater	80%	83%	63%	100%
3. Likelihood to convert to natural gas: Top-3 Box score (Extremely likely/Very likely/Likely)	53%	48%	83%	100%
Extremely likely	19%	18%	33%	0%
Very likely	13%	8%	33%	100%
Likely	21%	22%	17%	0%

^{*} Totals may not add precisely, due to rounding.

Table 4. Knowledge of heat pumps

(base = those who do not use heat pumps as an energy source =48).

Total: Knowledgeable	52%
Very knowledgeable	21%
Somewhat knowledgeable	31%
Not Knowledgeable	48%
Not very knowledgeable	48%
Never heard of it	0%

Table 5. Likelihood to seek out more information about heat pumps

(base = those who do not use heat pumps as an energy source =48).

Likelihood to seek more information	35%
Top-3 Box score (Extremely likely/Very likely/Likely)	3370
Top-2 Box score (Extremely likely/Very likely)	13%
Extremely likely	8%
Very likely	4%
Likely	23%
Not likely to seek more information	46%
Not very likely	29%
Not at all likely	17%
Don't know	19%

^{**} Extremely small base.

Community demographics:

One storey houses make up the majority of homes in the Selwyn area, accounting for 64% of all respondent households. The average house size is 2,092 square feet and 36% of the houses were built before 1980. All of the homes in the survey sample are used year-round. Community demographics are shown below in Table 4.

Table 4: Demographics (base = all "residence" respondents = 42).

Building Type:		Age of respondent:	
64%		18 to 34 years	9%
14%		35 to 44 years	26%
12%		45 to 54 years	5%
2%		55 to 64 years	24%
0%		65+ years	31%
7%		Refused	5%
		Number of adults 18 years or older living in house:	
2%		1-2	77%
31%		3+	21%
26%		No. of children 17 years or younge	er living in house:
12%		0	48%
5%		1-2	24%
14%		3+	10%
10%		Refused	19%
2,092 sq. ft.		Total Household Income:	
		Less than \$40,000	2%
100%		40,000 to \$79,999	19%
0%		\$80,000 or more	43%
0%		700,000 01 IIIOIC	7370
0%		Refused	36%
		·	
0%		·	
0%		·	
0% 0%		·	
0% 0% 48%		·	
	14% 12% 2% 0% 7% 2% 31% 26% 12% 5% 14% 10% 2,092 sq. ft.	14% 12% 2% 0% 7% 2% 31% 26% 12% 5% 14% 10% 2,092 sq. ft.	64% 18 to 34 years 14% 35 to 44 years 12% 45 to 54 years 2% 55 to 64 years 0% 65+ years 7% Refused Number of adults 18 years or olde 2% 1-2 31% 3+ 26% No. of children 17 years or younge 12% 0 5% 1-2 14% 3+ 10% Refused 2,092 sq. ft. Total Household Income: Less than \$40,000 40,000 to \$79,999

^{*} Totals may not add to 100% due to rounding and/or the exclusion of "don't know" or "refused" responses.

Filed: 2023-01-18 EB-2022-0156 Exhibit C Tab 1 Schedule 1 Page 1 of 2

ALTERNATIVES

Integrated Resource Planning Alternatives

- 1. The Decision and Order for Enbridge Gas's Integrated Resource Planning Framework Proposal (EB-2020-0091) was issued on July 22, 2021. This decision was accompanied by an Integrated Resource Planning Framework for Enbridge Gas ("IRP Framework")¹. The IRP Framework provides guidance from the OEB about the nature, timing and content of IRP considerations for future identified system needs. The IRP Framework provides Binary Screening Criteria in order to focus IRP assessments on identified system needs where there is reasonable expectation that an IRP alternative could efficiently and economically meet a system need.
- 2. Accordingly, Enbridge Gas has applied the Binary Screening Criteria and determined this Project meets the definition of a community expansion project, as defined in the IRP Framework, as the Project has been approved by the Government of Ontario as part of the Phase 2 NGEP, to provide access to natural gas services in the Township of Selwyn. The IRP Framework Decision explains that "Given the goal of the Ontario Government's Access to Natural Gas legislation to extend gas service to designated communities, the OEB will not require Enbridge Gas to develop an IRP Plan or consider alternatives to the infrastructure facilities to meet this need."2
- 3. Consequently, per the IRP Binary Screening Criteria (iv) the need underpinning the Project does not warrant further IRP consideration or assessment:
 - **iv. Community Expansion & Economic Development** If a facility project has been driven by government legislation or policy with related funding explicitly aimed at delivering natural gas into communities, then an IRP evaluation is not required.³

¹ EB-2020-0091, Decision and Order, July 22, 2021, Appendix A

² Ibid., p. 10

³ Ibid., p.11

Filed: 2023-01-18 EB-2022-0156 Exhibit C Tab 1 Schedule 1 Page 2 of 2

Facility Alternatives

- 4. As discussed in Exhibit B, the Project was designed in response to the Government of Ontario's Access to Natural Gas Act, 2018 and NGEP (Phase 2) which called for communities and natural gas distributors to work together to expand access to natural gas in unserved areas of Ontario. Accordingly, a description of the proposed Project (including preliminary facility design and estimated Project costs) was submitted to the OEB and the Government of Ontario. On the basis of this proposal on June 9, 2021, the Government of Ontario announced that the Project (along with 27 others) was selected for funding under Phase 2 of the NGEP.
- 5. Considering that the proposed Project was previously reviewed and approved by the Government of Ontario and the OEB for the purposes of granting funding under Phase 2 of the NGEP, Enbridge Gas did not assess other facility alternatives.

Filed: 2023-01-18
EB-2022-0156
Exhibit D
Tab 1
Schedule 1
Page 1 of 8
Plus Attachments

PROPOSED PROJECT, ENGINEERING AND CONSTRUCTION

Proposed Project

- The Project will tie into the existing NPS 4 HPPE Enbridge Gas system near the intersection of Eighth Line and Selwyn Road and will travel east to the terminal point at Eighth Line and Buckhord Road in Selwyn, Ontario to feed the community in Selwyn.
- 2. The Project consists of approximately 1.8 km of NPS 2 HPPE natural gas pipeline, approximately 6.6 km of NPS 4 HPPE natural gas pipeline, and ancillary facilities including customer services.
- 3. The route and location for the proposed facilities associated with the Project were reviewed by an independent environmental consultant through the process outlined in the Ontario Energy Board's "Environmental Guidelines for the Location, Construction, and Operation of Hydrocarbon Pipelines and Facilities in Ontario" (7th Edition, 2016) (the "Guidelines"). Input from the public was sought during the route selection process and was incorporated into the final route design. Details on the route selection and the Environmental and Socio-Economic Impact Assessment of the proposed facilities can be found in the Environmental Report found at Attachment 1 to Exhibit F. A map of the proposed Project can be found at Attachment 1 to Exhibit A, Tab 2, Schedule 1.

Project Construction

4. Enbridge Gas will ensure that all piping components for the Project will be designed, installed, and tested in accordance with specifications outlined in

Filed: 2023-01-18
EB-2022-0156
Exhibit D
Tab 1
Schedule 1
Page 2 of 8
Plus Attachments

Enbridge Gas's Construction and Maintenance Manual ("Specifications"). This manual meets or exceeds the requirements of CSA Z662 – Oil and Gas Pipeline System standard and Ontario Regulation 210/01, Oil and Gas Pipeline Systems.

- 5. Enbridge Gas will construct the Project using qualified construction contractors and Enbridge Gas employees. Each of these groups will follow approved construction Specifications that reflect the site specific conditions of the Project as per the findings in the Environmental Report and the Environmental Protection Plan discussed in Exhibit F. All construction, installation and testing of the Project will be witnessed and certified by a valid Gas Pipeline Inspection Certificate Holder.
- Pipe may be installed using either the trench method or the trenchless method or a combination of both. Restoration and monitoring will be conducted to ensure successful environmental mitigation for the Project.
- 7. Pipeline construction is divided into several crews that create a mobile assembly line. Each crew performs a different function, with a finished product left behind when the last crew has completed its work.
- 8. Contractors are required to erect safety barricades, fences, signs or flashers, or to use flag persons as may be appropriate, around any excavation across or along a road.
- 9. Construction of the pipeline includes the following activities:

Filed: 2023-01-18 EB-2022-0156 Exhibit D Tab 1 Schedule 1 Page 3 of 8 Plus Attachments

(a) Locating Running Line

The location where the pipeline is to be installed (the running line) is established initially. For pipelines within road allowances, the adjacent property lines are identified, and the running line is set at a specified distance from the property line. For pipelines located on private easement, the easement is surveyed, and the running line is set at the specified distance from the edge of the easement. The distance from the start of the pipeline (or other suitable point) is marked on the pipeline stakes and the drawings.

(b) Clearing and Grading

The right-of-way is prepared for the construction of the pipeline. When required, bushes, trees and crops are removed and the ground is leveled. When required, the topsoil is stripped and stored, and/or sod is lifted.

(c) Stringing

The joints of pipe are laid end-to-end on supports that keep the pipe off the ground to prevent damage to the pipe.

(d) Installation

Pipe may be installed using either the trench method or the trenchless method dependant on site geology. All utilities that will be crossed or paralleled by the pipeline within the identified construction area will be located by the appropriate utility owner prior to installing the pipeline. Prior to construction, all such utilities will be hand-located or hydro vacuumed to identify their location.

Trench Method: Trenching is done by using a trenching machine, backhoe or excavator depending upon the ground conditions. Provisions are made to allow

Filed: 2023-01-18 EB-2022-0156 Exhibit D Tab 1 Schedule 1 Page 4 of 8 Plus Attachments

residents access to their property, as required. All drainage tiles that are cut during the trench excavation are flagged to signify that a repair will be required. All tiles are measured and recorded as to size, depth, type and quality, and this information is kept on file.

Rock Excavation: Rock in solid beds or masses will be fractured and removed using either a Hoe Ram and/or an approved blasting method. The blasting will be permitted in accordance with Enbridge Gas's construction procedures and the federal Explosives Act. The contractor shall obtain all necessary permits and shall comply with all legal requirements in connection with the use, storage and transportation of explosives as well as abiding by Enbridge Gas Specifications for rock excavation.

Trenchless Method: Trenchless methods are alternate methods used to install pipelines under railways, roads, sidewalks, trees and environmentally sensitive areas and watercourses. One of the trenchless methods proposed for this Project is directional drilling. This method involves setting up a receiving hole and an exit hole, drilling a pilot hole on the design path, reaming the pilot hole larger by passing a cutting tool and pulling the pipe back through the bored hole. Other common methods are boring and ploughing which may also be utilized in the installation of the infrastructure for the Project.

(e) Tie-Ins

The sections of pipelines that have been buried using either the trench or trenchless method are joined together (tied-in).

Filed: 2023-01-18 EB-2022-0156 Exhibit D Tab 1 Schedule 1 Page 5 of 8 Plus Attachments

(f) Cleaning and Testing

To complete the construction, the pipeline is cleaned and tested in accordance with Enbridge Gas Specifications and placed into service.

(g) Backfilling and Restoration

The final construction activity is restoration of lands. The work area is backfilled and leveled, sod is replaced in lawn areas and other grassed areas are re-seeded. After the trench is backfilled, drainage tile is repaired as applicable. Where required, concrete, asphalt and gravel are replaced and all areas affected by the construction of the pipeline are returned to as close to original condition as possible. As a guide, to show the original condition of the area, photos and/or a video will be taken before any work commences. When the clean-up is completed, the approval of landowners or appropriate government authority is obtained.

<u>Design Specifications & Testing Procedures</u>

10. The design specifications for the Project are provided in Tables 1 & 2 below. The specifications are representative of the entire Project. Higher wall thickness, higher grade, or higher category piping may also be used in railway and water crossings pending final engineering assessment and calculations. Testing procedures for the Project are discussed below.

Filed: 2023-01-18 EB-2022-0156 Exhibit D Tab 1 Schedule 1 Page 6 of 8 Plus Attachments

Table 1: NPS 4 HPPE Pipeline Design Specifications

<u>Description</u>	Design Specification	<u>Unit</u>			
External Diameter	114.3	mm			
Standard Dimension Ratio	11	-			
Material Specification	CSA B137.4, latest edition	-			
Material Designation	Medium Density PE (PE 2708)	-			
<u>Components</u>					
Fittings	CSA B137.4	-			
Flanges	N/A	-			
Valves	CSA B16.40	-			
	<u>Design Data</u>				
Class Location	4	-			
Design Pressure	690	kPa			
Maximum Operating Pressure	690	kPa			
Minimum Depth of Cover	0.9	m			
Method of Construction	Open Cut/Horizontal Directional Drill/Plough	-			
Strength Test Data					
Test Medium	Air or Nitrogen				
Test Pressure (Min/Max)	966/1050	kPa			
	- 8 hrs for Approved Digital Instrument				
Min Test Duration	- 24 hrs for Approved Mechanical Pressure	Hr			
	and Temperature Chart Recorder				
<u>Leak Test Data</u>					
Test Medium	Air or Nitrogen				
Test Pressure (Min / Max)	966/1,050	kPa			
	- 8 hrs for Approved Digital Instrument				
Min Test Duration	- 24 hrs for approved Mechanical Pressure	Hr			
	and Temperature Chart Recorder				

11. The NPS 4 inch HPPE pipeline will be concurrently strength and leak tested after the installation of the pipe, for a minimum duration as shown in Table 2.

Filed: 2023-01-18 EB-2022-0156 Exhibit D Tab 1 Schedule 1 Page 7 of 8 Plus Attachments

Table 2: NPS 2 inch HPPE Pipeline Design Specifications

Description	Design Specification	<u>Unit</u>				
External Diameter	60.3	mm				
Standard Dimension Ratio	11	-				
(SDR)						
Material Specification	CSA B137.4, latest edition	-				
Material Designation	Medium Density PE (PE 2708)	_				
<u>Components</u>						
Fittings	CSA B137.4	-				
Flanges	N/A	-				
Valves	CSA B16.40	-				
Design Data						
Class Location	4	-				
Design Pressure	690	kPa				
Maximum Operating	690	kPa				
Pressure						
Minimum Depth of Cover	0.9	m				
Method of Construction	Open Cut/Horizontal Directional Drill/Plough	-				
	StrengthTest Data					
Test Medium	Air or Nitrogen					
Test Pressure (Min/Max)	966/1050	kPa				
Min Test Duration	-1 hr for Approved Digital Instrument	Hr				
	-2 hrs. for Spring Gauge					
	-24 hrs for approved Mechanical Pressure and					
	Temperature Chart Recorder					
	Leak Test Data					
Test Medium	Air or Nitrogen					
Test Pressure (Min / Max)	966/1,050	kPa				
Min Test Duration	-1 hr for Approved Digital Instrument	Hr				
	-2 hrs for Spring Gauge					
	-24 hrs for approved Mechanical Pressure and					
	Temperature Chart Recorder					

12. The NPS 2 inch HPPE pipeline will be concurrently strength and leak tested after the installation of the pipe, for a minimum duration as shown in Table 3.

TSSA Correspondance

13. Enbridge Gas has received a letter from the Technical Standards & Safety Authority

Filed: 2023-01-18 EB-2022-0156 Exhibit D Tab 1 Schedule 1 Page 8 of 8 Plus Attachments

("TSSA") indicating that they have completed their review of the design for the proposed facilities and found them to be compliant with the requirements of CSA Z662. This correspondence can be found as Attachment 1 to this Exhibit.

Timing

14. The construction schedule is shown at Exhibit D, Tab 2, Schedule 1. As proposed, the construction schedule will enable residents to use natural gas for the 2024/2025 heating season. To meet the planned in-service date, Enbridge Gas must commence construction by August 2023 and plans to place the Project into service in January 2024.

Filed: 2023-01-18, EB-2022-0156, Exhibit D, Tab 1, Schedule 1, Attachment 1, Page 1 of 1



345 Carlingview Drive Toronto, Ontario M9W 6N9 Tel.: 416.734.3300 Fax: 416.231.1626 Toll Free: 1.877.682.8772

www.tssa.org

Ms. Miranda Pilon Enbridge Gas Inc. PO Box 650, Scarborough, ON, M1K 5E3

Nov 07, 2022

Re: Selwyn Community Expansion Project - TSSA file WO# 817917

The applicable regulation that applies to this Project is Ontario Regulation 210/01: Oil and Gas Pipeline Systems. The applicable standard for this project is CSA Z662-19 which TSSA adopted under Oil and Gas Code Adoption Document (CAD). The mentioned Code Adoption Documents (CAD) specifies the standards that are adopted by TSSA and any changes or addition to the requirements of CSA Z662-19.

TSSA audits all utility companies that are licensed to distribute "gas" in the province of Ontario. TSSA also reviews and audits all new pipeline projects that are submitted to OEB for leave to construct. The review of the new pipeline projects submitted to OEB consist of reviewing the technical aspect of the project and focused on compliance to the adopted standards and O.Reg.210/01. TSSA has authority to issue order to operator for any non-compliances to the regulation and\or adopted standards.

This project so far has been reviewed on the technical aspects of the project including design, material specification, wall thickness calculation and stress on the pipe wall thickness on the maximum operating pressure and appliance inspection for the new customers before delivering Gas. TSSA did not find any non-compliances to the regulation or the adopted standard.

TSSA may audit and inspect the EGI to ensure compliance with applicable technical and safety standards for construction and operation of this project.

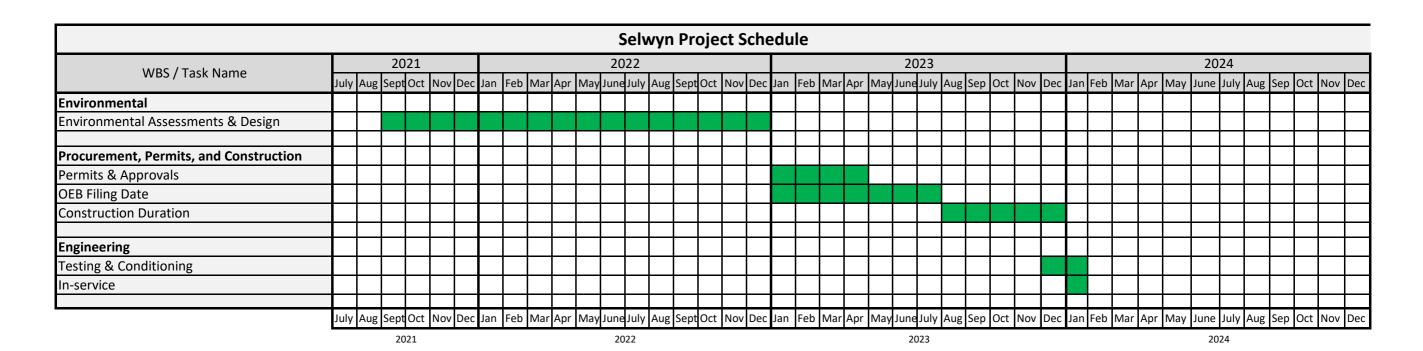
Should you have any questions, please contact me at 416.734.3539 or by e-mail at kmanouchehri@tssa.org. When contacting TSSA regarding this file, please refer to the Service Request number provided above.

Yours truly,

Kourosh Manouchehri, P.Eng.,

Layrond Maleli

Fuels Safety Engineer Tel.: (416) 734-3539 Fax: (416) 231-7525 Filed: 2023-01-18, EB-2022-0156, Exhibit D, Tab 2, Schedule 1, Page 1 of 1



Filed: 2023-01-18 EB-2022-0156 Exhibit E Tab 1 Schedule 1 Page 1 of 5 Plus Attachments

PROJECT COST AND ECONOMICS

Project Cost

1. The total cost for the proposed Selwyn Community Expansion Project is estimated to be \$4.5 million (as set out in Table 1 below), of which \$3.9 million is attributed to pipeline facilities for which the Company is seeking leave to construct via the current Application, and \$0.6 million is attributed to Ancillary Facilities for which the Company is not seeking leave to construct.

Table 1: Estimated Project Costs (\$CAD)

Item No.	Description	Pipeline Costs	Ancillary Costs ¹
1.0	Material	125,794	26,992
2.0	Labour and Construction	2,623,802	481,451
3.0	Outside Services	560,325	0
4.0	Land, Permits, Approvals and Consultations	146,913	0
5.0	Direct Overheads	41,724	0
6.0	Contingency	338,604	45,126
7.0	Sub-Total	3,837,162	553,569
8.0	Interest During Construction	111,694	0
9.0	Total Project Costs	3,948,856	553,569

The Project cost estimate set out in Table 1 above, includes a 10% contingency applied to all direct capital costs commensurate with the current design stage of the Project and related risks/uncertainties. This contingency amount has been calculated based on the risk profile of the Project and is consistent with contingency amounts calculated for other Phase 2 NGEP projects.

2. The cost estimate set out above is lower than the amount estimated in the Company's

_

¹ Ancillary costs include customer services.

Filed: 2023-01-18 EB-2022-0156 Exhibit E Tab 1 Schedule 1 Page 2 of 5 Plus Attachments

original project proposal to the Government of Ontario (2019/2020) for funding under Phase 2 of the NGEP by approximately \$1.5 million (EB-2019-0255). This cost variance is attributed primarily to the refinement and maturity of the Project design and schedule.

Project Economics

- 3. As set out in Table 1 above, the total estimated cost of the Selwyn Community Expansion Project is \$4.5 million (including both pipeline and ancillary facilities). These costs include materials, construction and labour, external costs, contingencies and interest during construction ("IDC").
- 4. An economic analysis has been completed in accordance with the OEB's recommendations in its E.B.O 188 Report of the Board on Natural Gas System Expansion ("E.B.O. 188"). A Discounted Cash Flow ("DCF") analysis for the Project is included at Attachment 2 to this Exhibit.
- 5. The DCF analysis for the Project has been prepared based on the Company's latest feasibility parameters (i.e., long-term debt rates, discount rates, tax rates, etc.), and includes a SES and funding to be obtained from Phase 2 of the Ontario Government's NGEP. Attachment 1 to this Exhibit shows the key inputs, parameters and assumptions used in completing the DCF analysis.
- 6. The Project time horizon is 40 years in accordance with E.B.O. 188 guidelines.

NGEP Funding

7. On July 1, 2019, section 36.2 of the Act came into effect pursuant to the *Access to Natural Gas Act*, *2018*, which establishes a framework for the funding of natural gas

Filed: 2023-01-18 EB-2022-0156 Exhibit E Tab 1 Schedule 1 Page 3 of 5

Plus Attachments

expansion projects by natural gas ratepayers. *Ontario Regulation 24/19, Expansion of Natural Gas Distribution Systems* ("Regulation") sets out projects that are eligible for financial support subject to receiving any necessary OEB approvals, the mechanism by which funding is collected from ratepayers and distributed to the project proponents. The Regulation also requires that rate-regulated natural gas distributors charge each of their customers \$1 per month (for each account that the customer has with the natural gas distributor) to provide funding for the eligible expansion projects. Schedule 2 of the Regulation establishes the Project as one to receive funding up to \$1,674,964.

8. The DCF analysis includes this \$1.7 million of funding, which is treated similarly to a contribution in aid of construction ("CIAC"). The total capital cost net of funding over the 10 year attachment horizon is \$2.8 million.

System Expansion Surcharge

- 9. To assist with the economic feasibility of the Project, Enbridge Gas intends to charge a SES of \$0.23 per m³ to customers attaching to the Project for a term of 40 years. The proposed SES is consistent with the criteria and mechanism contemplated in Enbridge Gas's EB-2020-0094 application for a harmonized SES:
 - The SES is proposed for a community expansion project with a Profitability Index ("PI") of less than 1.0; and
 - The SES is proposed for a project providing first-time natural gas access to more than 50 potential customers.
- 10. As described below, the Project PI prior to inclusion of the proposed SES and NGEP funding is 0.30. The Project is expected to connect approximately 87 new customers to Enbridge Gas's system.

Filed: 2023-01-18 EB-2022-0156 Exhibit E Tab 1 Schedule 1 Page 4 of 5 Plus Attachments

Rate Stability Period

11. Also consistent with the direction in the OEB's EB-2020-0094 Decision, ² upon placing the Project into service, Enbridge Gas will apply a 10-year Rate Stability Period ("RSP") during which the Company will bear the risk of the Project customer attachment and capital expenditure forecasts. In its 2024 Rate Rebasing application (EB-2022-0200), Enbridge Gas has included the forecasted customer additions and capital cost of the Project as outlined in the Company's EB-2019-0255 submission for NGEP funding. At the next rebasing application after the ten-year RSP expires, Enbridge Gas will use actual revenues and actual capital costs of the Project to determine any revenue sufficiency or deficiency for rate-setting purposes. If the expiry of the ten-year RSP occurs during an incentive rate mechanism ("IRM") and not a rebasing year, any excess revenue or shortfall in rates would form part of the utility revenue that is subject to earnings sharing until the next rebasing, depending on the approved IRM framework at the time.

Economic Feasibility

- 12. Detailed calculations of Project feasibility including the SES and NGEP funding are included at Attachment 1 to this Exhibit. Based on the forecast of costs and revenues before SES and NGEP funding, the Project has a PI of 0.30, which improves to 0.68 with the inclusion of the SES. The Company will require the NGEP funding to support the economic feasibility of the Project. After SES and NGEP funding, the Project has a net present value ("NPV") of \$0 and a PI of 1.0.
- 13. The estimated PI of 1.0 is based on Enbridge Gas's most recent estimate of Project capital cost and forecasted revenues. The primary factors affecting the current estimated PI calculation as compared to the estimated PI in the Company's EB-2019-

² EB-2020-0094 Decision and Order, November 5, 2020, pp. 8-9

Filed: 2023-01-18 EB-2022-0156 Exhibit E Tab 1 Schedule 1 Page 5 of 5 Plus Attachments

0255 submission include a reduction in forecasted large volume industrial customers offset by a lower capital cost estimate, an overall increase in customer forecast, higher forecasted distribution rates and lower property taxes. The estimates of Project NPV and PI are subject to change as the Project progresses through the design and construction phase. Any variances from forecasted Project capital cost or revenues, including variances in the customer attachment forecast for the Project, will be managed by Enbridge Gas during the RSP. The final actual PI will be determined using actual information and will be communicated at the next rebasing application after the expiry of the RSP.

14. Based on the results of the E.B.O. 188 analysis outlined above and given the NGEP funding and SES, Enbridge Gas submits that the Project is economically justified.

Township of Selwyn InService Date: Jan-01-2024 **Economic Feasibility Parameters and Results**

40 years

Incremental After Tax Cost of Capital of 4.82%

Key DCF Input Parameters, Values and Assumptions

Operating Cash Flow

Project Time Horizon

Discount Rate

Discounting Assumptions

Revenue:

Incremental Distribution Revenues Rates as per EB-2022-0150 Effective July 1 2022

Expenses:

Operating and Maintenance Expense Estimated incremental costs **Municipal Tax** Estimated incremental cost Income Tax Rate 26.5%

Capital Expenditures

Capital (\$000's) **Gross Capital Costs** 4,502 **Funding** (1,675)**Net Capital Costs** 2,827

Change in Working Capital: 2.986% applied to O&M

CCA Tax Shield

CCA Rates:

CCA Class CCA Rate CCA Classes: Declining balance rates by CCA class Accelerated CCA (Bill C-97) included. Distribution/Reinforcement Mains 51 6% Customer Services & MRI 51 6%

Feasibility Results

NPV (\$000's) Economic Feasibility excluding SES and Funding 0.30 (3,099)Economic Feasibility including SES (1,407)0.68 Economic Feasibility including SES and Funding 1.00 O Funding Required Based on Feasibility Analysis 1,675

DCF Analysis

Project Year (\$000's)	Project Total	1	<u>2</u>	<u>3</u>	<u>4</u>	<u>5</u>	<u>6</u>	<u>7</u>	<u>8</u>	<u>9</u>	<u>10</u>
Operating Cash Flow											
Revenue:											
SES Revenue	4,477	36	103	150	167	170	173	174	175	176	177
Distribution Revenue	2,418	16	44	62	70	73	76	77	78	78	79
Expenses:											
O & M Expense	(304)	(2)	(4)	(6)	(7)	(8)	(8)	(8)	(8)	(9)	(9)
Municipal Tax	(279)	(2)	(7)	(7)	(7)	(7)	(7)	(7)	(7)	(7)	(7)
Income Tax	(1,643)	17	(36)	(53)	(59)	(61)	(62)	(63)	(63)	(63)	(64)
Net Operating Cash Flow	4,669	65	100	146	164	168	171	173	175	176	176
<u>Capital</u>											
Incremental Capital	(2,827)	(2,274)	(202)	(118)	(78)	(46)	(36)	(31)	(13)	(14)	(7)
Change in Working Capital	0		0	0	0	0	0	0	0	0	0
Total Capital	(2,827)	(2,274)	(202)	(118)	(78)	(46)	(36)	(31)	(13)	(14)	(7)
CCA Tax Shield											
CCA Tax Shield	692	38	37	36	35	33	32	30	28	27	25
Net Present Value											
PV of Operating Cash Flow	2,357	62	90	126	135	133	129	124	119	115	110
PV of Capital	(2,748)	(2,264)	(192)	(107)	(68)	(38)	(28)	(24)	(9)	(9)	(5)
PV of CCA Tax Shield	391	36	34	31	29	26	24	22	19	18	16
Total NPV	-	(2,166)	(68)	50	96	120	124	122	130	123	121
Project NPV	0										
Profitability Index		0.04	0.00	0.45	0.04	0.00	0.00	0.07	0.40	0.40	0.54
Cumulative PI	4.00	0.04	0.09	0.15	0.21	0.26	0.32	0.37	0.42	0.46	0.51
Project PI	1.00										

DCF Analysis

Project Year (\$000's)	Project Total	<u>11</u>	<u>12</u>	<u>13</u>	<u>14</u>	<u>15</u>	<u>16</u>	<u>17</u>	<u>18</u>	<u>19</u>	<u>20</u>
Operating Cash Flow											
Revenue:											
SES Revenue	4,477	177	177	177	177	177	177	177	177	177	177
Distribution Revenue	2,418	79	79	79	79	79	79	79	79	79	79
Expenses:	,										
O & M Expense	(304)	(9)	(9)	(9)	(9)	(9)	(9)	(9)	(9)	(9)	(9)
Municipal Tax	(279)	(7)	(7)	(7)	(7)	(7)	(7)	(7)	(7)	(7)	(7)
Income Tax	(1,643)	(64)	(64)	(64)	(64)	(64)	(64)	(64)	(64)	(64)	(64)
Net Operating Cash Flow	4,669	177	177	177	177	177	177	177	177	177	177
<u>Capital</u>											
Incremental Capital	(2,827)	(7)	-	-	-	-	_	-	-	-	-
Change in Working Capital	0	0	-	-	-	-	-	-	-	-	-
Total Capital	(2,827)	(7)	-	-	-	-	-	-	-	-	-
CCA Tax Shield											
CCA Tax Shield	692	24	22	21	20	19	18	16	16	15	14
Net Present Value											
PV of Operating Cash Flow	2,357	105	100	95	91	87	83	79	75	72	69
PV of Capital	(2,748)	(5)	-	-	-	-	-	-	-	-	-
PV of CCA Tax Shield	391	14	13	11	10	9	8	7	7	6	5
Total NPV		115	113	107	101	96	91	86	82	78	74
Project NPV	0										
Profitability Index		^	<u> </u>			4	a = .	a			
Cumulative PI	100	0.55	0.59	0.63	0.67	0.70	0.74	0.77	0.80	0.83	0.85
Project PI	1.00										

DCF Analysis

Project Year	(\$000's)	Project Total	<u>21</u>	<u>22</u>	<u>23</u>	<u>24</u>	<u>25</u>	<u>26</u>	<u>27</u>	<u>28</u>	<u>29</u>	<u>30</u>
Operating Cash	Flow											
Revenue:	<u> 1 10W</u>											
SES Revenue	e.	4,477	151	101	64	52	52	52	52	52	52	52
Distribution R		2,418	72	59	49	47	47	47	47	47	47	47
Expenses:		_,	. —									
O & M Expe	nse	(304)	(8)	(8)	(7)	(7)	(7)	(7)	(7)	(7)	(7)	(7)
Municipal Ta		(279)	(7)	(7)	(7)	(7)	(7)	(7)	(7)	(7)	(7)	(7)
Income Tax		(1,643)	(55)	(38)	(26)	(22)	(22)	(22)	(22)	(22)	(22)	(22)
Net Operating	Cash Flow	4,669	153	106	72	62	62	62	62	62	62	62
Capital												
Incremental Ca	pital	(2,827)	-	_	-	-	_	-	-	-	_	-
Change in Wor	king Capital	0	-	(0)	-	-	-	-	-	-	-	-
Total Capital		(2,827)	-	(0)	-	-	-	-	-	-	-	-
CCA Tax Shield												
CCA Tax Shield		692	13	12	11	11	10	9	9	8	8	7
Net Present Val	<u>ue</u>											
PV of Operating	g Cash Flow	2,357	57	38	24	20	19	18	17	17	16	15
PV of Capital		(2,748)	-	(0)	(0)	(0)	-	-	-	-	-	-
PV of CCA Tax	Shield	391	5	4	4	3	3	3	2	2	2	2
Total NPV		-	62	42	28	23	22	21	20	19	18	17
Project NPV		0										
Profitability Inde	<u>ex</u>		Λ 00	0.00	0.00	0.01	0.02	0.03	0.02	0.04	0.05	0.05
Project Pl		1.00	0.88	0.89	0.90	0.91	0.92	0.93	0.93	0.94	0.95	0.95

DCF Analysis

Project Year (\$000's)	Project Total	<u>31</u>	<u>32</u>	<u>33</u>	<u>34</u>	<u>35</u>	<u>36</u>	<u>37</u>	<u>38</u>	<u>39</u>	<u>40</u>
Operating Cash Flow											
Revenue:											
SES Revenue	4,477	52	52	52	52	52	52	52	52	52	52
Distribution Revenue	2,418	47	47	47	47	47	47	47	47	47	47
Expenses:											
O & M Expense	(304)	(7)	(7)	(7)	(7)	(7)	(7)	(7)	(7)	(7)	(7)
Municipal Tax	(279)	(7)	(7)	(7)	(7)	(7)	(7)	(7)	(7)	(7)	(7)
Income Tax	(1,643)	(22)	(22)	(22)	(22)	(22)	(22)	(22)	(22)	(22)	(22)
Net Operating Cash Flow	4,669	62	62	62	62	62	62	62	62	62	62
Capital_											
Incremental Capital	(2,827)	-	-	-	-	-	-	-	-	-	_
Change in Working Capital	0	-	-	-	-	-	-	-	-	-	-
Total Capital	(2,827)	-	-	-	-	-	-	-	-	-	-
CCA Tax Shield											
CCA Tax Shield	692	7	7	6	6	5	5	5	4	4	39
Net Present Value											
PV of Operating Cash Flow	2,357	14	14	13	12	12	11	11	10	10	9
PV of Capital	(2,748)	-	-	-	-	-	-	-	-	-	-
PV of CCA Tax Shield	391	2	1	1	1	1	1	1	1	1	6
Total NPV	-	16	15	14	14	13	12	12	11	11	15
Project NPV	0										
Profitability Index											
Cumulative PI		0.96	0.96	0.97	0.97	0.98	0.98	0.99	0.99	0.99	1.00
Project PI	1.00										

Filed: 2023-01-18 EB-2022-0156 Exhibit F Tab 1 Schedule 1 Page 1 of 5 Plus Attachments

ENVIRONMENTAL MATTERS

Environmental Report

- Enbridge Gas retained Stantec Consulting Ltd. ("Stantec") to undertake a route evaluation and environmental and socio-economic impact study, which included a cumulative effects assessment and Stage 1 Archaeological Assessment ("AA"), to select the Preferred Route ("PR") for the Project. As part of the development of the study, Enbridge Gas and Stantec implemented a consultation program to receive input from interested and potentially affected parties including Indigenous communities. The consultation program input was evaluated and integrated into the study. Mitigation measures designed to minimize environmental and community impacts resulting from construction and operation of the Project were also developed as part of the study.
- 2. The results of the study are documented in the Environmental Report ("ER") entitled *Selwyn Community Expansion Project: Environmental Report* included at Attachment 1 to this Exhibit. The ER conforms to the OEB's Guidelines.
- 3. Enbridge Gas supports Stantec's findings.
- 4. The objective of the ER is to outline various environmental mitigation and protection measures for the construction and operation of the Project while meeting the intent of the OEB Guidelines. To meet this objective, the ER was prepared to:
 - Undertake a route evaluation process.
 - Identify a PR, that reduces potential environmental impacts.

Filed: 2023-01-18 EB-2022-0156 Exhibit F Tab 1 Schedule 1 Page 2 of 5 Plus Attachments

- Complete a detailed review of environmental features along the PR and assess the potential environmental impacts of the Project on these features.
- Establish mitigation and protective measures that may be used to minimize or eliminate potential environmental impacts of the project.
- Develop and implement a consultation and engagement program to receive input from interested and potentially affected parties.
- Identify any necessary supplemental studies, monitoring and contingency plans.
- 5. An initial Notice of Study Commencement for the Project was emailed to Indigenous communities on December 13, 2021. The Notice of Study Commencement was also emailed to the Ontario Pipeline Coordinating Committee ("OPCC"), the Township of Selwyn and various federal, provincial, and municipal government agencies on January 18, 2022. Letters describing the Project and the environmental study process, providing a map showing the PR and alternative routes, as well as details regarding the virtual open house were mailed to landowners on January 24, 2022. The Notice of Study Commencement was also published in The Peterborough This Week on January 20 and 27, 2022 and The Lakefield Herald newspaper on January 21 and 28, 2022.
- 6. During the consultation process for development of the ER, Enbridge Gas and Stantec received comments from the public, agencies, interest groups, municipal and elected officials, and Indigenous communities. Information pertaining to the input received can be found in Section 2.5 of the ER.

Filed: 2023-01-18 EB-2022-0156 Exhibit F Tab 1 Schedule 1 Page 3 of 5 Plus Attachments

- 7. The ER identifies two watercourses that will be crossed by the PR. Each watercourse will be crossed once using the horizontal directional drill method ("HDD"). Mitigation measures associated with water crossings via HDD can be found in Section 5.2, Table 5.1 of the ER. The necessary permits will be obtained from the Otonabee Region Conservation Authority prior to the start of construction. Measures to protect fish and fish habitat will also be implemented and will meet Fisheries and Oceans Canada requirements.
- 8. Enbridge Gas sent an email with a link to access the ER to OPCC members, Municipalities, Conservation Authorities, and Indigenous communities on April 4, 2022, with a request for comments by May 16, 2022. The comments received were acknowledged and where required, responses were provided. All such correspondence is recorded in the consultation log set out at Attachment 2 to this Exhibit.

Routing

9. Enbridge Gas retained Stantec to review the potential route for the Project using existing municipal right of way (where possible) and with consideration for environmental and socio-economic constraints. Details on the route evaluation and selection process can be found in Section 4.0 of the ER.

Environmental Protection Plan

10. Construction of the Project will be conducted in accordance with Enbridge Gas's Construction and Maintenance Manual, the recommendations in the ER, and recommendations from permitting agencies. An Environmental Protection Plan ("EPP") will be developed for the Project prior to mobilization and construction. The EPP will incorporate recommended mitigation measures contained in the ER

Filed: 2023-01-18
EB-2022-0156
Exhibit F
Tab 1
Schedule 1
Page 4 of 5
Plus Attachments

and those mitigation measures obtained from agency consultation for the environmental matters associated with the proposed works. These mitigation measures will be communicated to the construction contractor prior to the commencement of construction of the Project. A qualified Environmental Inspector or suitable representative will be available to assist the Construction Supervisor in seeing that mitigation measures identified in the EPP as well as requirements established by permitting agencies and any OEB conditions of approval are adhered to and that commitments made to the public, landowners and agencies are honored. The Environmental Inspector and Project Manager will also mitigate any unforeseen environmental circumstances that arise before, during and after construction.

- 11. Recommended mitigation measures for potential effects have been developed in the ER to address environmental and socio-economic features found along the PR. A summary of potential effects and recommended mitigation measures and protective measures can be found in Section 5.2, Table 5.1 of the ER.
- 12. Using the mitigation measures and monitoring and contingency plans found within the ER, EPP and additional mitigation measures provided by regulatory agencies through the permitting and approval process, construction of this Project will have negligible impacts on the environment. No significant environmental or cumulative effects are anticipated from development of the Project.

Cultural Heritage Assessment

13. A Cultural Heritage Checklist was completed by Stantec for the Project prior submission of this Application and it was recommended based on the checklist that

Filed: 2023-01-18 EB-2022-0156 Exhibit F Tab 1 Schedule 1 Page 5 of 5 Plus Attachments

a "Cultural Heritage Report: Existing Conditions and Preliminary Impact Assessment" be completed for the Project. The report has been submitted and accepted by the Ministry of Citizenship and Multiculturalism ("MCM").

<u>Archaeological Assessment</u>

14. A Stage 1 AA was completed by Stantec on March 24, 2022 and was submitted and accepted by the MCM on October 20, 2022. The reviewed and accepted Stage 1 AA can be found in Appendix E of the ER. A Stage 2 AA has also been completed for this Project based on the recommendations from the Stage 1 AA and it will be submitted and approved by the MCM prior to construction commencement. Any mitigation or recommendations for construction from the Stage 2 AA will be outlined in the EPP.

Filed: 2023-01-18 EB-2022-0156 Exhibit F Tab 1 Schedule 1 Attachment 1 Page 1 of 1

ENVIRONMENTAL REPORT

1. The ER for the Project can be found electronically by accessing the link below.

https://www.enbridgegas.com/about-enbridge-gas/projects/selwyn

Filed: 2023-01-18, EB-2022-0156, Exhibit F, Tab 1, Schedule 1, Attachment 2, Page 1 of 3

Last Updated: August 17, 2022

Selwyn Community Expansion Project Correspondence Tracking - Post Environmental Report Submission Ontario Pipeline Coordinating Committee (OPCC)

Comments from OPPC Members, Agency Representatives, and other Stakeholders N/A - Not Applicable Summary of Response Summary of Comment Appendix A Stakeholder Group Stakeholder Method of Date of Date of Communication Representative Communication Response Name 1.0 All OPCC contacts on Email April 4, 2022 Enbridge Gas emailed a notice of the Environmental N/A N/A the Project's Contact Report (ER) and a link to the Report, with a request for List and comments to be submitted by May 16, 2022. representatives from select Agency and Municipal contacts (i.e., representatives from the Conservation Authority and Township of Selwyn and Municipality of Peterborough). 1.1 All OPCC contacts on N/A Email May 2, 2022 Enbridge Gas emailed a reminder to review the ER and May 16, 2022 Enbridge Gas emailed a second reminder to review the Project's Contact submit associated comments/questions by May 16, 2022. the ER and submit associated comments/questions. List and To accommodate a longer review time, Enbridge Gas extended the deadline to receive comments and representatives from advised reviewing agencies to provide comments by select Agency and Municipal contacts May 23, 2022. (i.e., representatives from the Conservation Authority and Township of Selwyn and Peterborough County). 2.0 Ministry of Alexandre Email May 5, 2022 MTO thanked Enbridge Gas for circulating the ER. MTO N/A N/A Transportation (MTO) re-confirmed that the proposed project is outside MTO Gitkow jurisdiction and/or property; however, MTO has a designation (designated but not owned) on and around Buckhorn Road south of 7th Line. MTO advised that if the work limit changes and should fall within 400m of Buckhorn Road and 7th line, MTO will need to re-review the Project details at that time. Otherwise, MTO indicated that they have no concerns or further comments on the Project.

^{*} Copies of original correspondence summarized in the above table can be provided upon request.

Filed: 2023-01-18, EB-2022-0156, Exhibit F, Tab 1, Schedule 1, Attachment 2, Page 2 of 3

3.0	МТО	Amanda Rodek	Email	May 13, 2022	MTO confirmed with the Enbridge Gas Project Lead (George Tatolis), that MTO provided a response to the ER (dated May 5, 2022) and have no further comments.	May 13, 2022	Enbridge Gas Project Lead confirmed they had already received the letter (dated May 5, 2022, and provided by Alexandre Gitkow), which outlines MTO's comments on the Project.
4.0	MHSTCI	Laura Romeo	Email	May 16, 2022	MHSTCI provided comments on the ER to the Enbridge Gas Project Lead. In their letter addressed to George Tatolis (Project Lead), MHSTCI had the following comments and observations: Archaeological Resources MHSTCI acknowledged that a Stage 1 archaeological assessment (under Project Information Form Number P256- 0706-2021) dated March 24, 2022, was undertaken by Stantec. and included in Appendix E of the ER. However, the archaeological assessment has yet to be submitted by the licensed archaeologist for MHSTCI review. MHSTCI noted that archaeological concerns have not been addressed until reports have been entered into the Ontario Public Register of Archaeological Reports where those reports recommend that: 1. the archaeological assessment of the project area is complete and 2. all archaeological sites identified by the assessment are either of no further cultural heritage value or interest (as per Section 48(3) of the Ontario Heritage Act) or that mitigation of impacts has been accomplished through an avoidance and protection strategy. MHSTCI noted that approval authorities (such as the OEB, MECP or a municipality) typically wait to receive the ministry's review letter for an archaeological assessment report before issuing a decision on the application as it can be used, for example, to document that due diligence has been undertaken. Given the above, MHSTCI noted they may have additional comments once the archaeological assessment has been accepted into the Register. Built Heritage Resources and Cultural Heritage Landscapes A Cultural Heritage Report: Existing Conditions and Preliminary Impact Assessment should be undertaken for the entire study area during the planning phase and summarized in the EA	May 16, 2022	Enbridge Gas Project Lead thanked the Ministry for their comments and noted that they would be providing a response shortly. June 28, 2022, Enbridge Gas Project Lead provided a response to MHSTCI. Archaeological Resources The Project Lead acknowledged MHSTCI's questions and comments and noted Enbridge Gas/Stantec will be finalizing and submitting the Stage 1 archaeological assessment for review to MHSTCI. Based on the current Project schedule, it was advised that Enbridge Gas intends to submit the archaeological assessment once the Leave to Construction (LTC) application is submitted to the Ontario Energy Board OEB (OEB) in August 2022. Enbridge Gas advised that no work on the Project will begin until all necessary approvals, (i.e., such as approval from MHSTCI) and permits are received. Built Heritage Resources and Cultural Heritage Landscapes The Project Lead advised that, given the tight Project timeline, only a Checklist could be completed for the Project during the planning stage. Enbridge Gas acknowledged MHSTCI's response and noted that Enbridge Gas/Stantec will be completing a Cultural Heritage Report (CHR): Existing Conditions and Preliminary Impact Assessment for the study area after the ER has been filed with the OEB and those existing conditions will be compiled during spring/summer 2022 and the impact analysis will be generated upon final design. In addition to the above, the Enbridge Gas Project Lead outlined anticipated potential impacts on heritage resources and the purpose of completing the CHR to identify and mitigate these impacts. The Project Lead noted that the CHR will be prepared by qualified person(s)

^{*} Copies of original correspondence summarized in the above table can be provided upon request.

Filed: 2023-01-18, EB-2022-0156, Exhibit F, Tab 1, Schedule 1, Attachment 2, Page 3 of 3

5.0	Peterborough County	Doug	Email	May 24, 2022	Report. If it is not feasible to complete the preliminary impact assessment prior to the finalization of the ER, then MHSTCI recommends that, at a minimum, the Cultural Heritage Report be completed including the existing conditions only at this time. • A commitment in the ER is required to complete the preliminary impact assessment as part of the final Cultural Heritage Report once the project design is finalized and prior to construction. Community input should be sought to identify locally recognized and potential cultural heritage resources. Sources include, but are not limited to, municipal heritage committees, historical societies and other local heritage organizations. • Cultural heritage resources are often of critical importance to Indigenous communities. Indigenous communities may have knowledge that can contribute to the identification of cultural heritage resources, and we suggest that any engagement with Indigenous communities includes a discussion about known or potential cultural heritage resources that are of value to them. • The Cultural Heritage Report will be prepared by qualified person(s) and submitted for review and comment to MHSTCI, Indigenous communities and other interested groups and organizations. In addition to the above comments, MHSTCI provided a table (attached to their letter dated May 16, 2022) outlining proposed action items and language which should be considered for the Project ER, and ER's moving forward. The proposed actions items and language were namely focused on how Enbridge Gas / Stantec should discuss findings, proposed work, and regulatory requirements relating to Stage 1 and 2 AA and cultural heritage. Peterborough County thanked Enbridge Gas for circulating the ER and reted that a Municipal Consent application will	N/A	and submitted for review and comment to MHSTCI, indigenous communities and other interested groups and organizations identified in the consultation log for the Project. Lastly, the Project Lead thanked MHSTCI for their comments provided in the table (attached to the letter dated May 16, 2022) outlining proposed action items and language which should be considered for the Project ER, and ER's moving forward. It was noted while Enbridge Gas/Stantec are unable to incorporate the action items and changes to language into the ER for the Selwyn Project, they will be incorporated into ER's currently being for other projects.
		Saccoccia, Manager of Engineering and Design			the ER and noted that a Municipal Consent application will be required as part of the regulatory approval stage for the Project.		

^{*} Copies of original correspondence summarized in the above table can be provided upon request.

Filed: 2023-01-18 EB-2022-0156 Exhibit G Tab 1 Schedule 1 Page 1 of 3

Plus Attachments

LAND MATTERS & AGREEMENTS

Land Requirements

1. The PR for the Project is summarized in Exhibit D and described in more detail in Section 4.0 of the ER, found at Attachment 1 to Exhibit F.

2. The PR for the Project follows the public road allowance for the majority of the PR. Enbridge Gas will obtain municipal concent to construct in road allowance from the Township of Selwyn and the County of Peterborough.

3. Temporary working areas may be required along the PR where the road allowance is too narrow or confined to facilitate construction. These areas will be identified with the assistance of the contractor that will perform the construction. Agreements for temporary working rights will be negotiated where required.

<u>Authorizations and Permits Required</u>

4. Enbridge Gas's preliminary work on the Project has identified the following potential required authorizations:

Federal

- Environment and Climate Change Canada
- Fisheries and Oceans Canada

Provincial:

- Ontario Energy Board
- Infrastructure Ontario

Filed: 2023-01-18 EB-2022-0156 Exhibit G Tab 1 Schedule 1 Page 2 of 3 Plus Attachments

- Ministry of Tourism, Culture and Sport
- Ministry of Environment, Conservation and Parks
- Ministry of Energy
- Otonabee Region Conservation Authority

Municipal:

- Township of Selwyn
- Peterborough County

Other:

- Indigenous engagement
- Landowner agreements
- 5. Other authorizations, notifications, permits and/or approvals may be required in addition to those identified above.
- 6. Enbridge Gas will obtain all required permits, easements and temporary land use agreements if and as required for the route and location of the proposed facilities prior to the commencement of construction.
- 7. Attachment 1 to this Exhibit contains the standard form Temporary Land Use Agreement that will be provided to landowners for temporary working space requirements. This standard form Temporary Land Use Agreement is the same

Filed: 2023-01-18 EB-2022-0156 Exhibit G Tab 1 Schedule 1 Page 3 of 3 Plus Attachments

agreement approved for use in Enbridge Gas's Haldimand Shores Community Expansion Project.¹

8. Attachment 2 to this Exhibit contains the standard form Easement Agreement that will be provided to landowners. The standard form Easement Agreement is the same agreement approved for use in Enbridge Gas's Haldimand Shores Community Expansion Project.²

Landowner List

9. Attachment 3 to this Exhibit identifies the directly and indirectly impacted landowners. Indirectly impacted landowners are those landowners with property adjacent to the PR (for example, those bordering the muncipal road allowance), where no land rights are required as part of the proposed Project. Directly impacted landowners are those landowners whose lands are directly impacted by the Project work and therefore are those from which the Company requires land rights for the proposed Project. Enbridge Gas will provide notice of this Application to all landowners listed in Attachment 3.

¹ EB-2022-0088, Exhibit F-1-1, Attachment 1

² EB-2022-0088, Exhibit F-1-1, Attachment 2

Filed: 2023-01-18 EB-2022-0156 Exhibit G Tab 1 Schedule 1 Attachment 1 Page 1 of 2

	TEMPORARY LAND USE AGREEMENT (hereinafter called the "Agreement")
Between	
	(hereinafter called the "Owner")
	and
	ENBRIDGE GAS INC. (hereinafter called the "Company")
Company to the Own	sum ofXX/100 Dollars (\$), payable by the part within thirty (30) days of signing of this Agreement in accordance with the as Appendix " D " hereto.
the Owner of PIN:	
agents, employees, co on foot and/or with veh the term of this Agreen more particularly descr Agreement, the Lands	labelled as Appendix "B" hereto, hereby grants to the Company, its servants, ntractors and sub-contractors and those engaged in its and their business, the right nicles, supplies, machinery and equipment at any time and from time to time during ment to enter upon, use and occupy a parcel of land (hereinafter called the "Lands") ibed on the Sketch attached hereto labelled as Appendix "A" and forming part of this being immediately adjacent to and abutting the Choose an item. for any purpose e Company may require in conjunction with, the construction by or on behalf of the
	ed Choose an item. and appurtenances on the Lands including, without limiting the
generality of the forego	ing, the right to make temporary openings in any fence (if applicable) along or across

the Lands and to remove any other object therein or thereon interfering with the free and full enjoyment of the right hereby granted and further including the right of surveying and placing, storing, levelling and removing earth, dirt, fill, stone, debris of all kinds, pipe, supplies, equipment, vehicles and machinery and of

1. This Agreement is granted upon the following understandings:

movement of vehicles, machinery and equipment of all kinds.

- a) The rights hereby granted terminate on the day of , 20.
- b) The Company shall make to the person entitled thereto due compensation for any damages resulting from the exercise of the right hereby granted and if the compensation is not agreed upon it shall be determined in the manner prescribed by Section 100 of The Ontario Energy Board Act, R.S.O. 1998 S.O. 1998, c.15 Schedule B, as amended or any Act passed in amendment thereof or substitution there for;
- c) As soon as reasonably possible after the construction, the Company at its own expense will level the Lands, remove all debris therefrom and in all respects, restore the Lands to their former state so far as is reasonably possible, save and except for items in respect of which compensation is due under paragraph (b) and the Company will also restore any gates and fences interfered with around, (if applicable) the Lands as closely and as reasonably possible to the condition in which they existed immediately prior to such interference by the Company.
- d) It is further agreed that the Company shall assume all liability and obligations for any and all loss, damage or injury, (including death) to persons or property that would not have happened but for this Agreement or anything done or maintained by the Company hereunder or intended so to be and the Company shall at all times indemnify and save harmless the Owner from and against all such loss, damage or injury and all actions, suits, proceedings, costs, charges, damages, expenses, claims or demands arising therefrom or connected therewith provided that the Company shall not be liable under the Clause to the extent to which such loss, damage or injury is caused or contributed to by the negligence or wilful misconduct of the Owner.

The Company and the Owner agree to բ	perform the covenants on its part herein contained.
Dated this day of	20 .

Filed: 2023-01-18 EB-2022-0156 Exhibit G Tab 1 Schedule 1 Attachment 1 Page 2 of 2

[Insert name of individual or corporation]	
Signature (Owner)	Signature (Owner)
Print Name(s) (and position held if applicable)	Print Name(s) (and position held if applicable)
Choose an item	Choose an item.
Address (Owner)	Address (Owner)
	ENBRIDGE GAS INC.
	Signature (Company)
	, Choose an item.
	Name & Title (Enbridge Gas Inc.)
	I have authority to bind the Corporation.
	519-436-4673
	Telephone Number (Enbridge Gas Inc.)
	Additional Information: (if applicable):
	Property Address:
	HST Registration Number:

Filed: 2023-01-18 EB-2022-0156 Exhibit G Tab 1 Schedule 1 Attachment 2 Page 1 of 5

PIPELINE EASEMENT

	(hereinafter called the "Easement"
Between	(hereinafter called the "Transferor")
	and
	ENBRIDGE GAS INC. (hereinafter called the "Transferee")
This is an Easement in	Gross.
WHEREAS the Transfe described as:	ror is the owner in fee simple of those lands and premises more particularly
PIN:	
Legal Description:	
(hereinafter called the "	Transferor's Lands").

The Transferor does hereby GRANT, CONVEY, TRANSFER AND CONFIRM unto the Transferee, its successors and assigns, to be used and enjoyed as appurtenant to all or any part of the lands, the right, liberty, privilege and easement on, over, in, under and/or through a strip of the Transferor's Lands more particularly described as:

BEING PIN/PART OF THE PIN:

Legal Description:

(hereinafter called the "Lands") to survey, lay, construct, maintain, brush, clear trees and vegetation, inspect, patrol, alter, remove, replace, reconstruct, repair, move, keep, use and/or operate one pipeline for the transmission of Pipeline quality natural gas as defined in The Ontario Energy Board Act S.O. 1998 (hereinafter called the "Pipeline") including therewith all such buried attachments, equipment and appliances for cathodic protection which the Transferee may deem necessary or convenient thereto, together with the right of ingress and egress at any and all times over and upon the Lands for its servants, agents, employees, those engaged in its business, contractors and subcontractors on foot and/or with vehicles, supplies, machinery and equipment for all purposes necessary or incidental to the exercise and enjoyment of the rights, liberty, privileges and easement hereby granted. The Parties hereto mutually covenant and agree each with the other as follows:

1. In Consideration of the sum of ---- 00/100 Dollars (\$) (hereinafter called the "Consideration"), which sum is payment in full for the rights and interest hereby granted and for the rights and interest, if any, acquired by the Transferee by expropriation, including in either or both cases payment in full for all such matters as injurious affection to remaining lands and the effect, if any, of registration on title of this document and where applicable, of the expropriation documents, subject to Clause 12 hereof to be paid by the Transferee to the Transferor within 90 days from the date of these presents or prior to the exercise by the Transferee of any of its rights hereunder other than the right to survey (whichever may be the earlier date), the rights, privileges and easement hereby granted shall continue in perpetuity or until the Transferee, with the express written consent of the Transferor, shall execute and deliver a surrender thereof. Prior to such surrender, the Transferee shall remove all debris as may have resulted from the Transferee's use of the Lands from the Lands and in all respects restore the Lands to its previous productivity and fertility so far as is reasonably possible, save and except for items in respect of which compensation is due under Clause 2, hereof. As part of the Transferee's obligation to restore the Lands upon surrender of its easement, the Transferee agrees at the option of the Transferor to remove the Pipeline from the Lands. The Transferee and the Transferor shall surrender the Easement and the Transferee shall remove the Pipeline at the Transferor's option where the Pipeline has been abandoned. The Pipeline shall be deemed to be abandoned where: (a) corrosion protection is no longer applied to the Pipeline, or, (b) the Pipeline becomes unfit for service in accordance with Ontario standards. The Transferee shall, within 60 days of either of these events occurring, provide the Transferor with notice of the event. Upon removal of the Pipeline and restoration of the Lands as required by this agreement, the Transferor shall release the Transferee from further obligations in respect of restoration.

Filed: 2023-01-18 EB-2022-0156 Exhibit G Tab 1 Schedule 1 Attachment 2 Page 2 of 5

- 2. The Transferee shall make to the Transferor (or the person or persons entitled thereto) due compensation for any damages to the Lands resulting from the exercise of any of the rights herein granted, and if the compensation is not agreed upon by the Transferee and the Transferor, it shall be determined by arbitration in the manner prescribed by the Expropriations Act, R.S.O. 1990, Chapter E-26 or any Act passed in amendment thereof or substitution therefore. Any gates, fences and tile drains curbs, gutters, asphalt paving, lock stone, patio tiles interfered with by the Transferee shall be restored by the Transferee at its expense as closely as reasonably possible to the condition and function in which they existed immediately prior to such interference by the Transferee and in the case of tile drains, such restoration shall be performed in accordance with good drainage practice and applicable government regulations.
- 3. The Pipeline (including attachments, equipment and appliances for cathodic protection but excluding valves, take-offs and fencing installed under Clause 9 hereof) shall be laid to such a depth that upon completion of installation it will not obstruct the natural surface run-off from the Lands nor ordinary cultivation of the Lands nor any tile drainage system existing in the Lands at the time of installation of the Pipeline nor any planned tile drainage system to be laid in the Lands in accordance with standard drainage practice, if the Transferee is given at least thirty (30) days' notice of such planned system prior to the installation of the Pipeline. The Transferee agrees to make reasonable efforts to accommodate the planning and installation of future tile drainage systems following installation of the Pipeline so as not to obstruct or interfere with such tile installation. In the event there is a change in the use of all, or a portion of the Transferor Lands adjacent to the Lands which results in the pipeline no longer being in compliance with the pipeline design class location requirements, then the Transferee shall be responsible for any costs associated with any changes to the Pipeline required to ensure compliance with the class location requirements.
- 4. As soon as reasonably possible after the construction of the Pipeline, the Transferee shall level the Lands and unless otherwise agreed to by the Transferor, shall remove all debris as may have resulted from the Transferee's use of the Lands therefrom and in all respects restore the Lands to its previous productivity and fertility so far as is reasonably possible, save and except for items in respect of which compensation is due under Clause 2 hereof.
- 5. It is further agreed that the Transferee shall assume all liability and obligations for any and all loss, damage or injury, (including death) to persons or property that would not have happened but for this Easement or anything done or maintained by the Transferee hereunder or intended so to be and the Transferee shall at all times indemnify and save harmless the Transferor from and against all such loss, damage or injury and all actions, suits, proceedings, costs, charges, damages, expenses, claims or demands arising therefrom or connected therewith provided that the Transferee shall not be liable under the clause to the extent to which such loss, damage or injury is caused or contributed to by the negligence or wilful misconduct of the Transferor.
- 6. In the event that the Transferee fails to comply with any of the requirements set out in Clauses 2, 3, or 4 hereof within a reasonable time of the receipt of notice in writing from the Transferor setting forth the failure complained of, the Transferee shall compensate the Transferor (or the person or persons entitled thereto) for any damage, if any, necessarily resulting from such failure and the reasonable costs if any, incurred in the recovery of those damages.
- 7. Except in case of emergency, the Transferee shall not enter upon any of the Transferor's Lands, other than the Lands, without the consent of the Transferor. In case of emergency the right of entry upon the Transferor's Lands for ingress and egress to and from the Lands is hereby granted. The determination of what circumstances constitute an emergency, for purposes of this paragraph is within the absolute discretion of the Transferee, but is a situation in which the Transferee has a need to access the Pipeline in the public interest without notice to the Transferor, subject to the provisions of Clause 2 herein. The Transferee will, within 72 hours of entry upon such lands, advise the Transferor of the said emergency circumstances and thereafter provide a written report to Transferor with respect to the resolution of the emergency situation The Transferee shall restore the lands of the Transferor at its expense as closely as reasonably practicable to the condition in which they existed immediately prior to such interference by the Transferee and in the case of tile drains, such restoration shall be performed in accordance with good drainage practice.

Filed: 2023-01-18 EB-2022-0156 Exhibit G Tab 1 Schedule 1 Attachment 2 Page 3 of 5

- 8. The Transferor shall have the right to fully use and enjoy the Lands except for planting trees over the lesser of the Lands or a six (6) meter strip centered over the Pipeline, and except as may be necessary for any of the purposes hereby granted to the Transferee, provided that the Transferor shall not excavate, drill, install, erect or permit to be excavated, drilled, installed or erected in, on, over or through the Lands any pit, well, foundation, building, mobile homes or other structure or installation and the Transferor shall not deposit or store any flammable material, solid or liquid spoil, refuse, waste or effluent on the Lands. Notwithstanding the foregoing the Transferee upon request shall consent to the Transferor erecting or repairing fences, hedges, pavement, lockstone constructing or repairing tile drains and domestic sewer pipes, water pipes, and utility pipes and constructing or repairing lanes, roads, driveways, pathways, and walks across, on and in the Lands or any portion or portions thereof, provided that before commencing any of the work referred to in this sentence the Transferor shall (a) give the Transferee at least (30) clear days' notice in writing describing the work desired so as to enable the Transferee to evaluate and comment on the work proposed and to have a representative inspect the site and/or be present at any time or times during the performance of the work, (b) shall follow the instructions of such representative as to the performance of such work without damage to the Pipeline, (c) shall exercise a high degree of care in carrying out any such work and, (d) shall perform any such work in such a manner as not to endanger or damage the Pipeline as may be required by the Transferee.
- 9. The rights, privileges and easement herein granted shall include the right to install, keep, use, operate, service, maintain, repair, remove and/or replace in, on and above the Lands any valves and/or take-offs subject to additional agreements and to fence in such valves and/or take-offs and to keep same fenced in, but for this right the Transferee shall pay to the Transferor (or the person or persons entitled thereto) such additional compensation as may be agreed upon and in default of agreement as may be settled by arbitration under the provisions of The Ontario Energy Board Act, S.O. 1998, or any Act passed in amendment thereof or substitution therefore. The Transferee shall keep down weeds on any lands removed from cultivation by reason of locating any valves and/or take-offs in the Lands.
- 10. Notwithstanding any rule of law or equity and even though the Pipeline and its appurtenances may become annexed or affixed to the realty, title thereto shall nevertheless remain in the Transferee.
- 11. Neither this Agreement nor anything herein contained nor anything done hereunder shall affect or prejudice the Transferee's rights to acquire the Lands or any other portion or portions of the Transferor's lands under the provisions of The Ontario Energy Board Act, S.O. 1998, or any other laws, which rights the Transferee may exercise at its discretion in the event of the Transferor being unable or unwilling for any reason to perform this Agreement or give to the Transferee a clear and unencumbered title to the easement herein granted.
- 12. The Transferor covenants that he has the right to convey this Easement notwithstanding any act on his part, that he will execute such further assurances of this Easement as may be requisite and which the Transferee may at its expense prepare and that the Transferee, performing and observing the covenants and conditions on its part to be performed, shall have quiet possession and enjoyment of the rights, privileges and easement hereby granted. If it shall appear that at the date hereof the Transferor is not the sole owner of the Lands, this Easement shall nevertheless bind the Transferor to the full extent of his interest therein and shall also extend to any after-acquired interest, but all moneys payable hereunder shall be paid to the Transferor only in the proportion that his interest in the Lands bears to the entire interest therein.
- 13. In the event that the Transferee fails to pay the Consideration as hereinbefore provided, the Transferor shall have the right to declare this Easement cancelled after the expiration of 15 days from personal service upon the Lands Department of the Transferee at its Executive Head Office in Chatham, Ontario, (or at such other point in Ontario as the Transferee may from time to time specify by notice in writing to the Transferor) of notice in writing of such default, unless during such 15 day period the Transferee shall pay the Consideration; upon failing to pay as aforesaid, the Transferee shall forthwith after the expiration of 15 days from the service of such notice execute and deliver to the Transferor at the expense of the Transferee, a valid and registrable release and discharge of this Easement.

Filed: 2023-01-18 EB-2022-0156 Exhibit G Tab 1 Schedule 1 Attachment 2 Page 4 of 5

Signature (Transferee)

14.	may be made to the Transferor	nts may be made either in cash or by cheque of the Transferee and (or person or persons entitled thereto) either personally or by mail. Int to these presents shall be addressed to:					
	the Transferor at:						
	and to the Transferee at:	Enbridge Gas Inc. P.O. Box 2001 50 Keil Drive North Chatham, Ontario N7M 5M1 Attention: Lands Department					
	or to such other address in eith time to time appoint in writing.	er case as the Transferor or the Transferee respectively may from					
15.	5. The rights, privileges and easement hereby granted are and shall be of the same force and effect as a covenant running with the Transferor's Land and this Easement, including all the covenants and conditions herein contained, shall extend to, be binding upon and inure to the benefit of the heirs, executors, administrators, successors and assigns of the Parties hereto respectively; and, wherever the singular or masculine is used it shall, where necessary, be construed as if the plural, or feminine or neuter had been used, as the case may be.						
16.	6. (a) The Transferee represents that it is registered for the purposes of the Harmonized Goods and Services Tax (hereinafter called "HST") in accordance with the applicable provisions in that regard and pursuant to the Excise Tax Act, (R.S.C., 1985, c. E-15), (hereinafter called "Excise Tax Act"), as amended.						
	(b) The Transferee shall undertake to self-assess the HST payable in respect of this transaction pursuant to subparagraphs 221(2) and 228(4) of the Excise Tax Act, and to remit and file a return in respect of HST owing as required under the said Act for the reporting period in which the HST in this transaction became payable.						
	(c) The Transferee shall indemnify and save harmless the Transferor from and against any and all claims, liabilities, penalties, interest, costs and other legal expenses incurred, directly or indirectly, in connection with the assessment of HST payable in respect of the transaction contemplated by this Easement. The Transferee's obligations under this Clause shall survive this Easement.						
17.	The Transferor hereby acknowl	edges that this Easement will be registered electronically.					
18.	hydrocarbon line within the mea	t this easement is being acquired by Transferee for the purpose of a ning of Part VI of the Ontario Energy Board Act, 1998 and/or a the Ontario Energy Board Act, 1998.					
Dated t	his day of	20					
	Signature (Transferor)	Signature (Transferor)					
	Print Name(s) (and position held if applicable)	Print Name(s) (and position held if applicable)					
	Address (Transferor)	Address (Transferor)					
		ENBRIDGE GAS INC.					

Filed: 2023-01-18 EB-2022-0156 Exhibit G Tab 1 Schedule 1 Attachment 2 Page 5 of 5

, Choose an item. Name & Title (Enbridge Gas Inc.)

I have authority to bind the Corporation.

519-436-4673 Telephone Number (Enbridge Gas Inc.)

Additional Information: (if applicable):

Property Address:

HST Registration Number:

Directly Affected (D)	PIN Firs	rst Name	Last Name	Company Name	Address Line 1	Address Line 2	City	Province	Postal Code	IDroporty Doccription	Mortgage,	Address Line 1	Address Line 2	City	Province	Postal Code
Indirectly Affected (I)	PIN FIE	rst Name	Last Name	сопрану маше	Address Line 1	Address Line 2	City	Province	Postal Code	PT RDAL BTN CONS 7 & 8 SMITH ABUTTING	Lien/Lease/Encumbrances	Address Line 1	Address Line 2	City	Province	Postal Code
										LTS 12, 13, 14, 15, 16, 17 & 18 CONS 7 & 8						
										SMITH; PT NE1/4 LT 13 CON 7 SMITH; PT						
										E1/2 LT 14 CON 7 SMITH; PT W1/2 LT 14						
										CON 7 SMITH; PT NE1/4 LT 15 CON 7						
										SMITH; PT NW1/4 LT 15 CON 7 SMITH; PT LT 16 CON 7 SMITH; PT LT 17 CON 7						
										SMITH; PT LT 18 CON 7 SMITH; PT LT 13						
										CON 8 SMITH; PT LT 14 CON 8 SMITH; PT LT						
										15 CON 8 SMITH; PT LT 16 CON 8 SMITH;						
										PT LT 17 CON 8 SMITH; PT SE 1/4 LT 18						
										CON 8 SMITH; PT SW 1/4 LT 18 CON 8						
										SMITH PTS 1, 2, 3, 4, 5, 6, 7, 8, 9, 10, 11,						
				THE CORPORATION OF THE						12, 13, 14, 15, 16, 17, 18, 19, 20, 21, 22 & 23 R170267 & AS IN SCHEDULE B IN						
				TOWNSHIP OF SMITH-ENNISMORE.						R153840 EXCEPT BEAVIS BLVD, RAE AV,						
					Selwyn Township Office					JOPLING DR & SMITH CT ; SMITH-						
Directly Affected (D)	28399 0002			TOWNSHIP OF SMITH	1310 Centre Line		Peterborough	ON	K9J 6X5	ENNISMORE						
										PT LT 16 CON 7 SMITH BEING A FORCED RD						
					Selwyn Township Office					LYING S OF RDAL BTN CON 7 & 8, SMITH;						
Directly Affected (D)	28424-0005			TOWNSHIP OF SMITH	1310 Centre Line		Peterborough	ON	K9J 6X5	PT 1, 45R10252; SMITH-ENNISMOR						
										FORCED ROAD_PT LT 16 CON 8 SMITH AS						
										IN R250196 EXCEPT R135977, R170267 &						
Directly Affected (D)	28399-0313					R.R. #4	Peterborough	ON	K9J 6X5	PT 1, 45R13715; SMITH-ENNISMORE- LAKEFIELD	No. PE121460		R.R. #4	Peterborough	ON	K9J 6X5
Directly ranceted (b)	20333 0313					1	receisorough	011	103 070	D.W.L. TEES	110.7 222100			receiborough	011	NOS ONO
										FORCED ROAD_PT LT 16 CON 8 SMITH AS	DENIEVA A DI E DOVA / ED					
										IN R250196 EXCEPT R135977, R170267 & PT 1, 45R13715; SMITH-ENNISMORE-	HOLDINGS INC. Inst. No.	215 Spadina Avenue, Suite				
Directly Affected (D)	28399-0313					R.R. #4	Peterborough	ON	к9Ј 6Х5		PE267283	417,		Toronto	ON	M5T 2C7
										PT LT 16 CON 7 SMITH PT 1 45R6257 & PTS		,				
				THE CORPORATION OF THE	Selwyn Township Office					2, 4, 6 & 8, 45R9980, BEING MERLENOR						
Directly Affected (D)	28424-0008			TOWNSHIP OF SMITH	1310 Centre Line		Peterborough	ON	K9J 6X5	COURT; SMITH-ENNISMOR						
										FIRSTLY: RDAL BTN LTS 18 & 19 CON 7						
										SMITH; RDAL BTN LTS 18 & 19 CON 6 SMITH; PT LT 19 CON 6 SMITH, PT 4,						
										45R9541; SECONDLY: PT LT 19 CON 6						
										SMITH, , PTS 32 TO 41, 45R372,; PT LT 19						
										CON 7 SMITH , PT 48, 45R372; PT LT 18						
										CON 7 SMITH , PTS 50 TO 52, 45R372; PT N						
										1/2 LT 18 CON 6 SMITH , PT 47, 45R372; PT						
										S 1/2 LT 18 CON 6 SMITH , PTS 42 TO 46, 45R372; COUNTY RD # 24 BTN RDAL BTN						
										CONS 7 & 8 SMITH A.K.A COUNTY RD NO.						
				THE CORPORATION OF THE COUNTY						18 AND RDAL BTN CONS 5 & 6 SMITH;						
Directly Affected (D)	28409-0001			OF PETERBOROUGH	470 Water Street		Peterborough	ON	K9H 3M3	SMITH-ENNISMORE						
										PT RDAL BTN CONS 7 & 8 SMITH AS IN R196357; RDAL BTN LTS 24 & 25 CON 7						
										SMITH; PT N 1/2 LT 24 CON 7 SMITH AS IN						
										R196357; PT S 1/2 LT 24 CON 7 SMITH AS						
										IN R196357 & PT 17, EXPROP PL R166989;						
										PT W 1/2 LT 25 CON 7 SMITH AS IN						
										R196357 AND PT 16, EXPROP PL R166989;						
										PT RDAL BTN CONS 6 & 7 SMITH AS IN						
										R196357; PT RDAL BTN LTS 24 & 25 CON 6 SMITH AS IN R196357; PT N 1/2 LT 24 CON						
										6 SMITH AS IN R196357; PT N 1/2 LT 24 CON						
										1/2 LT 24 CON 6 SMITH AS IN R196357						
										AND PT 3, EXPROP PL R166989; PT N 1/2 LT						
										25 CON 6 SMITH AS IN R196357 AND PT						
										14, EXPROP PL R166989; PT S 1/2 LT 25						
				HER MAJESTY THE QUEEN IN RIGHT						CON 6 SMITH AS IN R196357 AND PT 1,						
				OF THE PROVINCE OF ONTARIO, REPRESENTED BY THE MINISTER OF						EXPROP PL R187501; SECONDARY HWY NO. 507 A.K.A. BUCKHORN RD BTN RDAL						
				TRANSPORTATION FOR THE						BTN CONS 7 & 8 SMITH AND THE KING'S						
Directly Affected (D)	28409-0080				777 Bay Street, 5th floor		Toronto	ON	M7A 1Z8	HWY NO. 28 ; SMITH-ENNISMORE						
										PT W 1/2 LT 20 CON 7 SMITH , PT 4,						
Directly Affected										45R1045; T/W R430342 ; SMITH–ENNISMORE	MOORE HOLDINGS INC Inst.					
(D)Temporary							Peterborough	ON	K9K 2L9		No. PE300562	159 Cheverie Street		Oakville	ON	L6J 6C3
Workspace Required.	28409 0019			-			.,			17 19 91 COO						

Discostly, Afforded (D)											D. A. outros and					
Directly Affected (D) Indirectly Affected (I)	PIN	First Name	Last Name	Company Name	Address Line 1	Address Line 2	City	Province	Postal Code	Property Description	Mortgage, Lien/Lease/Encumbrances	Address Line 1	Address Line 2	City	Province	Postal Code
Discorting Afforday (1)										PT LT 16 CON 7 SMITH; PT LT 17 CON 7						
Directly Affected (I) Temporary Workspace										SMITH AS IN R450819 ; SMITH- ENNISMORE						
Required.	28424-0028						Lakefield	ON	K0L 2H0							
Directly Affected (I) Temporary Workspace										PT LT 16 CON 7 SMITH; PT LT 17 CON 7 SMITH AS IN R450819; SMITH-	Farm Credit Canada Inst No.	Suito 200, 1122 St Goorge				
Required.	28424-0028						Lakefield	ON	KOL 2HO	ENNISMORE	PE38932	Blvd.		Moncton	NB	E1E 4E1
Directly Affected (I)										PT E 1/2 LT 24 CON 8 SMITH AS IN						
Temporary Workspace Required.	28400-0044						Lakefield	ON	KOL 2HO	R125748, EXCEPT R167385 & R170267; SMITH-ENNISMORE	Farm Credit Canada Inst No. PE38932	Suite 200, 1133 St George		Moncton	NR	E1E 4E1
Directly Affected (I)	20100 0011						Zukerreru		NOE ZITO	PT E 1/2 LT 24 CON 8 SMITH AS IN	1 250332	Diva.		Wienecon	110	
Temporary Workspace	20400 0044									R125748, EXCEPT R167385 & R170267;		Suite 200, 1133 St George				545.454
Required.	28400-0044						Lakefield	ON	KOL 2HO	SMITH-ENNISMORE	PE38932	Blvd.		Moncton	NB	E1E 4E1
										PT LT 13 CON 8 SMITH; PT LT 14 CON 8						
Indirectly Affected (I)	28399 0157					RR # 4	Smith-Ennismore- Lakefield	ON	KOL 2HO	SMITH AS IN R579668; SMITH- ENNISMORE						
munectly Affected (i)	20399 0137					NN # 4	Lakerieiu	ON	KOL ZHO	PT LT 13 CON 8 SMITH; PT LT 14 CON 8						
							Smith-Ennismore-			SMITH AS IN R579668 ; SMITH-						
Indirectly Affected (I)	28399 0157					RR # 4	Lakefield	ON	KOL 2H0	PT LT 13 CON 8 SMITH; PT LT 14 CON 8						
							Smith-Ennismore-			SMITH AS IN R579668 ; SMITH-						
Indirectly Affected (I)	28399 0157					RR # 4	Lakefield	ON	KOL 2HO	ENNISMORE DE LA COMPONICIONAL DEL LA COMPONICIONAL DE LA COMPONICI	No PE121461		RR # 4	Peterborough	ON	K9J 6X5
										PT LT 14 CON 8 SMITH, BEING PT 5 PL 45R15176; PT LT 15 CON 8 SMITH, AS IN						
										R294131, EXCEPT R653262, R613446,						
							Consists Francisco			R236894 & R258181, EXCEPT PTS 1 & 2 PL 45R13491; TOWNSHIP OF SMITH-		21E Consider Assess C. C.				
Indirectly Affected (I)	28399-0348					RR # 4	Smith-Ennismore- Lakefield	ON	KOL 2HO	ENNISMORE-LAKEFIELD	HOLDINGS INC. Inst. No. PE267282	215 Spadina Avenue, Suite 417,		Toronto	ON	M5T 2C7
(7										PT E 1/2 LT 14 CON 7 SMITH; PT S 1/2 LT 15		,			-	
Indirectly Affected (I)	20425 0211						CELVANANI	ON	KOI EVE	CON 7 SMITH AS IN R561233; SMITH- ENNISMORE						
Indirectly Affected (I)	28425-0211						SELWYN	ON	K9J 6X5	PT LT 14 CON 8 SMITH, BEING PT 5 PL						
										45R15176; PT LT 15 CON 8 SMITH, AS IN						
										R294131, EXCEPT R653262, R613446,						
							Smith-Ennismore-			R236894 & R258181, EXCEPT PTS 1 & 2 PL 45R13491; TOWNSHIP OF SMITH-						
Indirectly Affected (I)	28399-0348					RR # 4	Lakefield	ON	K0L 2H0	ENNISMORE-LAKEFIELD						
Indirectly Affected (I)	28399 0247			*NO OWNERSHIP INFORMATION*						PT LT 15 CON 8 SMITH; SMITH- ENNISMORE						
munectly Affected (i)	20333 0247			NO OWNERSHIP INFORMATION			1			PT LT 15 CON 8 SMITH AS IN R558780				+		
							Smith-Ennismore-			EXCEPT PT 1 PL 45R12950; SMITH-						
Indirectly Affected (I)	28339 0297					RR # 4	Lakefield	ON	KOL 2HO	PT LT 15 CON 8 SMITH AS IN R558780				<u> </u>		
							Smith-Ennismore-			EXCEPT PT 1 PL 45R12950 ; SMITH-						
Indirectly Affected (I)	28339 0297					RR # 4	Lakefield	ON	K0L 2H0	ENNISMORE-LAKEFIELD	DOVAL BANK OF CANADA	400 14 11: 1 0: 1				
Indirectly Affected (I)	28339 0147						Bridgenorth	ON	KOL 1HO	PT LT 15 CON 8 SMITH PT 1, 45R2379; SMITH-ENNISMORE	ROYAL BANK OF CANADA Inst. No. PE153300	180 Wellington Street West, 2nd Floor		Toronto	ON	M5J 1J1
(1)											CANADIAN IMPERIAL BANK			1		
										DT LT 15 CON 9 CMITH DT 1 45D2270 .	OF COMMERCE Inst. No.	DO Doy 115 Commons				
Indirectly Affected (I)	28339 0147						Bridgenorth	ON	KOL 1HO	PT LT 15 CON 8 SMITH PT 1, 45R2379; SMITH-ENNISMORE	PE267160 Lender Reference Number: 7475397661	Court Postal Stn		Toronto	ON	M5L 1E5
,											CANADIAN IMPERIAL BANK					
										PT LT 15 CON 8 SMITH, PT 1 PL 45R12950 ;	OF COMMERCE Inst. No. PE267160 Lender Reference	PO Box 115 Commerce				
Indirectly Affected (I)	28399 0296						Peterborough	ON	K9J 6X5	SMITH-ENNISMORE-LAKEFIELD	Number: 7475397661	Court Postal Stn		Toronto	ON	M5L 1E5
							1			PT LT 16 CON 8 SMITH DESIGNATED AS PT						
Indirectly Affected (I)	28399-0312					R.R. #4	Peterborough	ON	K9J 6X5	1, 45R13715 ; SMITH-ENNISMORE- LAKEFIELD	THE TORONTO-DOMINION BANK Inst. No. PE303263	4720 TAHOE BLVD. BUILDING 1		MISSISSAUGA	ON	L4W 5P2
manectly Affected (I)	2000000012					1 n- 1	. etc. borougii		1.53 5/5	PT LT 17 CON 8 SMITH AS IN R453829 ;	I .	4720 TAHOE BLVD.		ITIIOOIOOA		LTVV JI L
Indirectly Affected (I)	28399 0142					R.R. #4	Peterborough	ON	K9J 6X5	SMITH-ENNISMORE	BANK Inst. No. PE303263	BUILDING 1		MISSISSAUGA	ON	L4W 5P2
										PT LT 17 CON 8 SMITH PTS 1 & 3, 45R7516,	THE TORONTO-DOMINION	4720 TAHOE BLVD.				
Indirectly Affected (I)	28399 0141					<u> </u>	SELWYN	ON	K9J 6X5	S/T & T/W R509335 ; SMITH-ENNISMORE		BUILDING 1		MISSISSAUGA	ON	L4W 5P2
										DT T 47 CON 0 CONT 270 2 0 0 0 0 0 0 0 0 0 0 0 0 0 0 0 0 0	THE BOYAL BANK CT COLOR					
Indirectly Affected (I)	28399 0141						SELWYN	ON	K9J 6X5	PT LT 17 CON 8 SMITH PTS 1 & 3, 45R7516, S/T & T/W R509335 ; SMITH-ENNISMORE		50 Queen Street		Lakefield	ON	KOL 2HO
										PT LT 17 CON 8 SMITH PTS 2 & 4, 45R7516,						
Indianal Afficial C	20202 21 12						CELVAN	ON	1401.575	S/T & T/W R526696 ; TOWNSHIP OF						
Indirectly Affected (I)	28399 0140						SELWYN	ON	K9J 6X5	SELWYN PT LT 17 CON 8 SMITH PTS 2 & 4, 45R7516,						
										S/T & T/W R526696 ; TOWNSHIP OF						
Indirectly Affected (I)	28399 0140						SELWYN	ON	K9J 6X5	SELWYN			-			
										PT LT 17 CON 8 SMITH PTS 2 & 4, 45R7516, S/T & T/W R526696; TOWNSHIP OF						
Indirectly Affected (I)	28399 0140						SELWYN	ON	K9J 6X5	SELWYN						

Directly Affected (D)											Mortgogo					
Indirectly Affected (I)	PIN	First Name	Last Name	Company Name	Address Line 1	Address Line 2	City	Province	Postal Code	Property Description	Mortgage, Lien/Lease/Encumbrances	Address Line 1	Address Line 2	City	Province	Postal Code
Indicatly Affacted (I)	28399 0139					RR #4	Peterborough	ON	K9J 6X5	PT LT 17 CON 8 SMITH AS IN R648722 ; SMITH-ENNISMORE	Royal Trust Mortgage Of Canada Inst. No. R451073	260 Coorgo Stroot N		Dotorborough	ON	K9H 2H6
Indirectly Affected (I)	20399 0139					KK #4	Peterborougn	ON	K91 0V2	PT LT 17 CON 8 SMITH AS IN T18279	Callada IIISt. No. K451075	360 George Street N.		Peterborough	ON	K9H ZHO
										EXCEPT R170267, R558846 & R648722;						
Indirectly Affected (I)	28399 0138					RR #4	Peterborough	ON	K9J 6X5	SMITH-ENNISMORE						
											CANADIAN IMPERIAL BANK OF COMMERCE Inst. No.					
											PE305731					
										PT LT 17 CON 8 SMITH AS IN R558846	Lender Reference Number:	PO Box 115 Commerce				
Indirectly Affected (I)	28399 0137					RR #4	Peterborough	ON	K9J 6X5	EXCEPT R170267 ; SMITH-ENNISMORE	5686829570	Court Postal Stn		Toronto	ON	M5L 1E5
										PT LT 17 CON 8 SMITH AS IN R558846	CANADIAN IMPERIAL BANK OF COMMERCE Inst. No.					
Indirectly Affected (I)	28399 0137					RR #4	Peterborough	ON	K9J 6X5	EXCEPT R170267 ; SMITH-ENNISMORE	PE332057	399 George Street North		Peterborough	ON	K9H 3R3
, , , ,										SW 1/4 LT 18 CON 8 SMITH; PT SE 1/4 LT				Ŭ Ü		
										18 CON 8 SMITH AS IN R592718 EXCEPT	CANADIAN IMPERIAL BANK					
Indirectly Affected (I)	28399 0135					RR #4	Peterborough	ON	К9Ј 6Х5	R146956, R170267 & PT 1, 45R4873 ; SMITH-ENNISMORE	OF COMMERCE Inst. No. PE332057	399 George Street North		Peterborough	ON	K9H 3R3
manectly Affected (i)	28333 0133					Μ π-4	reterborough	ON	103 000	PT SE 1/4 LT 18 CON 8 SMITH PT 1,	1 2332037	333 George Street North		reterborough	ON	13113113
Indirectly Affected (I)	28399 0136					RR #4	Peterborough	ON	K9J 6X5	45R4873 ; SMITH-ENNISMORE						
										PT S 1/2 LT 19 CON 8 SMITH AS IN R375980 & R375981 EXCEPT PT 1 45R6060, PT 1	THE TORONTO-DOMINION					
											BANK Transit No. 3432 inst.					
Indirectly Affected (I)	28400 0007						BUCKHORN	ON	KOL 1JO	45R10635; TOWNSHIP OF SELWYN	No. PE369554	830 Monaghan Road		Peterborough	ON	K9J 5K3
										1405 8TH LINE LAKEFIELD PT S 1/2 LT 19						
Indirectly Affected (I)	28400 0008			ENDICOTT FUELS & PROPANE LIMITED	700 Ashhurnham Drive		Peterborough	ON	K9L 1T7	CON 8 SMITH PT 1 45R10635; SMITH- ENNISMORE	Inst. No. PE265693		P.O. Box 719	Lakefield	ON	KOL 2HO
a.reary / irrected (i)				2.73.33 T T OELS & TROUGHTE LIMITEL			. etc. sorougii			1405 8TH LINE LAKEFIELD PT S 1/2 LT 19				Lancheld		1.02 2110
										CON 8 SMITH PT 2, 45R10635; SMITH-						
Indirectly Affected (I)	28400 0009			ENDICOTT FUELS & PROPANE LIMITED	700 Ashburnham Drive,		Peterborough	ON	K9L 1T7	ENNISMORE			_		_	
										PT S 1/2 LT 19 CON 8 SMITH PT 1 45R8143, PT 1 45R6060; PT LT 20 CON 8 SMITH AS IN	•					
				THE CORPORATION OF THE						R356975 & R392998; TOWNSHIP OF						
Indirectly Affected (I)	28400 0005			TOWNSHIP OF SELWYN	1280 Centre Line Road		Peterborough	ON	K9L 1P1	SELWYN						
										PT LT 21 CON 8 SMITH AS IN R122120 EXCEPT R170267; PT LT 22 CON 8 SMITH						
										AS IN R139950, R164105, R232058 &						
					2130 8th Line Road, North					R371870 EXCEPT R170267 & R244256; PT						
	22402 2244				Dummer				1401 0110		BANK OF MONTREAL Inst.					1.71.000
Indirectly Affected (I)	28400 0011			DRAIN BROS. EXCAVATING LIMITED			Douro-Dummer	ON	KOL 2H0	R232058 & R244255 ; SMITH-ENNISMORE PT LT 22 CON 8 SMITH AS IN R320734 ;	ROYAL BANK OF CANADA	865 Harrington Court		Burlington	ON	L7N 3P3
Indirectly Affected (I)	28400-0018			946799 ONTARIO LTD.	1648 8th Line		Selwyn	ON	KOL 2HO	SMITH-ENNISMORE	Inst. No. PE139371	180 Wellington Street Wes	st	Toronto	ON	M5J 1J1
										PT LT 22 CON 8 SMITH PTS 1 & 2, 45R9404,						
La dina atha Affa ata da (1)	20400 0040					DD #4	Data de avante	ON	KOL CVE	T/W & S/T R563265 ; SMITH-ENNISMORE;		400 M/allianton Charat M/a		Tananta	0.11	NAT 1 4 14
Indirectly Affected (I)	28400-0019					RR #4	Peterborough	ON	K9J 6X5	TOWNSHIP OF SELWYN PT LT 22 CON 8 SMITH PTS 1 & 2, 45R9404,	Inst. No. PE139371	180 Wellington Street We	St	Toronto	ON	M5J 1J1
										T/W & S/T R563265 ; SMITH-ENNISMORE;						
Indirectly Affected (I)	28400-0019					RR #4	Peterborough	ON	K9J 6X5	TOWNSHIP OF SELWYN						
										PT LT 22 CON 8 SMITH PTS 3 & 4, 45R9404, T/W & S/T R562619;						
Indirectly Affected (I)	28400-0020						Lakefield	ON	KOL 2H0	SMITH-ENNISMORE						
()											CANADIAN IMPERIAL BANK					
											OF COMMERCE Inst. No.					
										PT LT 22 CON 8 SMITH PTS 5 & 6, 45R9404, T/W & S/T R555556;	PE301558 Lender Reference Number:	PO Box 115 Commerce				
Indirectly Affected (I)	28400-0021					R. R. #3	Lakefield	ON	KOL 2H0	SMITH-ENNISMORE	6541395009	Court Postal Stn		Toronto	ON	M5L 1E5
,							1		-		CANADIAN IMPERIAL BANK	1	1			-
											OF COMMERCE Inst. No.					
										PT LT 22 CON 8 SMITH PTS 5 & 6, 45R9404, T/W & S/T R555556;	PE301558 Lender Reference Number:	PO Box 115 Commerce				
Indirectly Affected (I)	28400-0021					R. R. #3	Lakefield	ON	KOL 2HO	SMITH-ENNISMORE	6541395009	Court Postal Stn		Toronto	ON	M5L 1E5
,(-)								1	1	-	CANADIAN IMPERIAL BANK					
										PT LT 22 CON 8 SMITH PTS 1 & 2, 45R9428,	•	PO Box 115 Commerce				
Indirectly Affected (I)	28400-0022					RR #4	Peterborough	ON	K9J 6X5	T/W & S/T R562886 ; SMITH-ENNISMORE	PE305671 CANADIAN IMPERIAL BANK	Court Postal Stn		Toronto	ON	M5L 1E5
										PT LT 22 CON 8 SMITH PTS 1 & 2, 45R9428,		PO Box 115 Commerce				
Indirectly Affected (I)	28400-0022					RR #4	Peterborough	ON	K9J 6X5	T/W & S/T R562886 ; SMITH-ENNISMORE		Court Postal Stn		Toronto	ON	M5L 1E5
										PT LT 23 CON 8 SMITH AS IN R664680 AS						
Indirectly Affected (1)	20400 0022					D D # 2	Solvers	ON	VOI 100	AMENDED BY R665939 ;SMITH-						
Indirectly Affected (I)	28400 0023					R. R. # 3	Selwyn	ON	KOL 1BO	PT LT 23 CON 8 SMITH AS IN R664680 AS	1	1				
										AMENDED BY R665939 ;SMITH-						
Indirectly Affected (I)	28400 0023					R. R. # 3	Selwyn	ON	KOL 1BO	ENNISMORE						
										PT LT 23 CON 8 SMITH AS IN R427188						
Indirectly Affected (I)	28400 0024						Peterborough	ON	K9L 1X1	LYING WEST OF 45R7319, S/T R427188, EXCEPT PTS 1, 2 & 3, 45R7319; SELWYN						
Imairectly Affected in	ZUTUU !!!! -						1. C.C. P.S	10.1	1110	ILVOCI I I IO TI E CE OI IONIZZA I INTERNATIONA			•	•	1	•

Directly Affected (D)						1	1			Mortgage,					
Indirectly Affected (I)	First Name	Last Name	Company Name	Address Line 1	Address Line 2	City	Province	Postal Code	IDroporty Description	Lien/Lease/Encumbrances	Address Line 1	Address Line 2	City	Province	Postal Code
									PT LT 23 CON 8 SMITH AS IN R427188						
Indirectly Affected (I) 28400 002	24					Peterborough	ON	K9L 1X1	LYING WEST OF 45R7319, S/T R427188, EXCEPT PTS 1, 2 & 3, 45R7319; SELWYN						
, , , ,									PT LT 23 CON 8 SMITH PTS 1, 2 & 3,						
Indirectly Affected (I) 28400 002	25				R. R. # 3	Selwyn	ON	KOL 1BO	45R7319, S/T R504949 ; SMITH- ENNISMORE						
indirectly Affected (i) 28400 00.	23				N. N. # 3	Serwyri	ON	KOL 1BO	PT LT 23 CON 8 SMITH PTS 1, 2 & 3,						
									45R7319, S/T R504949 ; SMITH-						
Indirectly Affected (I) 28400 002	25				R. R. # 3	Selwyn	ON	KOL 1BO	ENNISMORE						
									PT LT 23 CON 8(SMITH), PT 1 PL 45R11932 ;						
Indirectly Affected (I) 28400 002	26				R. R. # 3	Selwyn	ON	KOL 1BO	SMITH-ENNISMORE-LAKEFIELD						
									PT LT 23 CON 8(SMITH), PT 1 PL 45R11932 ;						
Indirectly Affected (I) 28400 002	26				R. R. # 3	Selwyn	ON	KOL 1BO	SMITH-ENNISMORE-LAKEFIELD						
Indirectly Affected (I) 28400-00	127				R. R. # 3	Selwyn	ON	KOL 1BO	PT LT 23 CON 8 SMITH AS IN R228850 ; SMITH-ENNISMORE						
indirectly Affected (i) 28400-00	027				K. K. # 5	Seiwyii	ON	KUL 1BU	SWITH-ENNISWORE	CANADIAN IMPERIAL BANK		_			
										OF COMMERCE Inst. No.					
									PT LT 23 CON 8 SMITH AS IN R228850 ;	PE334180 Lender Reference Number:	PO Box 115 Commerce				
Indirectly Affected (I) 28400-00	27				R. R. # 3	Selwyn	ON	KOL 1BO	· ·	003407938	Court Postal Stn		Toronto	ON	M5L 1E5
, , , , ,						1				CANADIAN IMPERIAL BANK					
										OF COMMERCE Inst. No.					
									PT LT 23 CON 8 SMITH AS IN R363172 ;	PE334180 Lender Reference Number:	PO Box 115 Commerce				
Indirectly Affected (I) 28400-00	28					Lakefield	ON	KOL 2HO	SMITH-ENNISMORE	003407938	Court Postal Stn		Toronto	ON	M5L 1E5
									DT T 22 CON 0 CONTU / C 2022	CANADIAN IMPERIAL BANK					
Indirectly Affected (I) 28400-00	28					Lakefield	ON	KOL 2HO	PT LT 23 CON 8 SMITH AS IN R363172 ; SMITH-ENNISMORE	OF COMMERCE Inst. No. R603498	37 Queen St	Box 29	Lakefield	ON	KOL 2HO
maneetry rinested (i) 20 100 00	720					Lakeriera		NOL ZITO	SIMITI EMMSINGNE	CANADIAN IMPERIAL BANK	37 Queense	50.7.23	Lakeriela	0.11	102 2110
			Doughty Aggregates (Peterborough)						PT W 1/2 LT 24 CON 8(SMITH), AS IN	OF COMMERCE Inst. No.					
Indirectly Affected (I) 28400-00)29		Limited	1566 Youngs Point Rd		Lakefield	ON	KOL 2H0	R432009 ; SMITH-ENNISMORE PT W 1/2 LT 24 CON 8 SMITH AS IN	R603498	37 Queen St	Box 29	Lakefield	ON	KOL 2H0
										ROYAL BANK OF CANADA	10 York Mills Road, 3rd				M2P 0A2
Indirectly Affected (I) 28400 003	38					SELWYN	ON	KOL 2HO		Inst. No. PE374482	Floor		Toronto	ON	
									PT W 1/2 LT 24 CON 8 SMITH AS IN R276604; SMITH-ENNISMORE	ROYAL BANK OF CANADA	10 York Mills Road, 3rd				M2P 0A2
Indirectly Affected (I) 28400 003	38					SELWYN	ON	KOL 2HO	N270004 , SIVITTI-ENNISIVIONE	Inst. No. PE374482	Floor		Toronto	ON	IVIZF UAZ
									PT W 1/2 LT 24 CON 8 SMITH AS IN						
Indirectly Affected (I) 28400 003	39					SELWYN	ON	KOL 2HO	R276603 ; SMITH-ENNISMORE PT W 1/2 LT 24 CON 8 SMITH AS IN	Inst. No. E289194			Buckhorn	ON	KOL 1JO
Indirectly Affected (I) 28400 003	39					SELWYN	ON	KOL 2HO	R276603; SMITH-ENNISMORE	Inst. No. E289194			Buckhorn	ON	KOL 1JO
, , ,									PT LT 24 CON 8(SMITH) DESIGNATED AS PT						
Indirectly Affected (I) 28400 014	40					Lakefield	ON	KOL 2HO	5, 45R3260 & PT 1, 45R13499 ;SMITH- ENNISMORE-LAKEFIELD	THE ROYAL BANK OF CANADA Inst. No. PE34589	50 Queen Street		Lakefield	ON	KOL 2HO
indirectly Affected (i) 20400 01	40					Lakellelu	014	ROL 2110	PT LT 24 CON 8(SMITH) DESIGNATED AS PT		30 Queen street		Lakeneid		ROL 2110
									5, 45R3260 & PT 1, 45R13499 ;SMITH-	THE ROYAL BANK OF CANADA					
Indirectly Affected (I) 28400 014	40					Lakefield	ON	KOL 2HO	PT LT 24 CON 8(SMITH), BEING PT 6,	Inst. No. PE34589	50 Queen Street		Lakefield	ON	KOL 2HO
									45R3260 EXCEPT PT 1, 45R13499 ;SMITH-	ROYAL BANK OF CANADA	10 York Mills Road, 3rd				M2P 0A2
Indirectly Affected (I) 28400 013	38				R.R. #1	Lakefield	ON	KOL 2H0	ENNISMORE-LAKEFIELD	Inst. No. PE308122	Floor		Toronto	ON	
									PT LT 24 CON 8(SMITH), BEING PT 6, 45R3260 EXCEPT PT 1, 45R13499 ;SMITH-	TOWNSHIP OF SELWYN					
Indirectly Affected (I) 28400 013	38				R.R. #1	Lakefield	ON	KOL 2HO	ENNISMORE-LAKEFIELD	Inst. No. PE374809		PO Box 270	Bridgenorth	ON	KOL 1HO
									PT E 1/2 LT 24 CON 8 SMITH AS IN R661513						
Indirectly Affected (I) 28400 004	41					Lakefield	ON	KOL 2HO	; SMITH-ENNISMORE	No. PE4721		RR # 1	Reaboro	ON	KOL 2X0
manceary Arrected (1) 20400 004	·-					Luncifelu		NOL ZIIU	PT E 1/2 LT 24 CON 8 SMITH AS IN R661513			Т.Т. Т.	Incaporo	014	NOL ZAU
									; SMITH-ENNISMORE	Inst.					
Indirectly Affected (I) 28400 004	41					Lakefield	ON	KOL 2H0	PT OF E 1/2 LT 24 CON 8 (SMITH), BEING PT	No. PE4721		RR # 1	Reaboro	ON	KOL 2X0
									8 PL 45R3260-LESS PT 1 PL 45R12984	THE TORONTO-DOMINION	4720 Tahoe Boulevard				
Indirectly Affected (I) 28400 013	33					Lakefield	ON	KOL 2HO	;SMITH-ENNISMORE-LAKEFIELD	BANK Inst. No. PE190799	5th Floor		Mississauga	ON	L4W 5P2
									PT OF E 1/2 LT 24 CON 8 (SMITH), BEING PT 8 PL 45R3260-LESS PT 1 PL 45R12984	THE TORONTO-DOMINION	4720 Tahoe Boulevard				
Indirectly Affected (I) 28400 013	33					Lakefield	ON	KOL 2HO	I	BANK Inst. No. PE190799	5th Floor		Mississauga	ON	L4W 5P2
, , , , , , , , , , , ,							1								
									CONSOLIDATION OF VARIOUS PROPERTIES						
									PT E 1/2 LT 24 CON 8 (SMITH) AS IN R461454 & PT 1 PL 45R12984 ; SMITH-	KAWARTHA CREDIT UNION LIMITED Inst. No. PE296920					
Indirectly Affected (I) 28400-01	.34				RR # 3	Lakefield	ON	KOL 2HO	ENNISMORE-LAKEFIELD		14 Hunter Street East	<u></u>	Peterborough	ON	K9J 7B2
									CONCOLIDATION						
									CONSOLIDATION OF VARIOUS PROPERTIES PT E 1/2 LT 24 CON 8 (SMITH) AS IN	KAWARTHA CREDIT UNION					
									R461454 & PT 1 PL 45R12984 ; SMITH-	LIMITED Inst. No. PE296920					
Indirectly Affected (I) 28400-01	.34				RR # 3	Lakefield	ON	KOL 2HO	ENNISMORE-LAKEFIELD		14 Hunter Street East		Peterborough	ON	K9J 7B2

Directly Affected (D) Indirectly Affected (I)	PIN	First Name	Last Name	Company Name	Address Line 1	Address Line 2	City	Province	Postal Code	Property Description	Mortgage, Lien/Lease/Encumbrances	Address Line 1	Address Line 2	City	Province	Postal Code
indirectly Affected (i)											KAWARTHA CREDIT UNION					
										PT E 1/2 LT 24 CON 8 SMITH AS IN	LIMITED Inst. No. PE199217	645 Lansdowne Street				
Indirectly Affected (I) 2	28400 0045					_	Lakefield	ON	KOL 2HO	R649935; TOWNSHIP OF SELWYN	KAWARTHA CREDIT UNION	West		Peterborough	ON	K9J 7Y7
										PT E 1/2 LT 24 CON 8 SMITH AS IN	1	645 Lansdowne Street				
Indirectly Affected (I) 2	28400 0045						Lakefield	ON	KOL 2H0	R649935; TOWNSHIP OF SELWYN		West		Peterborough	ON	K9J 7Y7
										PT E 1/2 LT 24 CON 8 SMITH PT 4, 45R3260	CONCENTRA FINANCIAL					
2	28400 0037				,		Lakefield	ON	KOL 2HO	; SMITH-ENNISMORE	No. PE106468	333–3rd Avenue North		Saskatoon	ON	S7K 2M2
Indirectly Affected (I) 2	28400 0037						Lakefield	ON	KOL 2HO	PT E 1/2 LT 24 CON 8 SMITH PT 4, 45R3260 ; SMITH-ENNISMORE	ROYAL BANK OF CANADA Inst. No. PE242102	10 York Mills Road, 3rd Floor		Toronto	ON	M2P 0A2
maneetty / tireeted (i)	20400 0037				,		Lakericia		NOE ZITO	PT E 1/2 LT 24 CON 8 SMITH AS IN R321965		11001		Toronto	014	
										EXCEPT PT 1, 45R2918;						
Indirectly Affected (I) 2	28400 0036					RR #1	Lakefield	ON	KOL 2HO	PT E 1/2 LT 24 CON 8 SMITH PT 1,						
										45R2918, S/T INTEREST IN R594412 ;						
Indirectly Affected (I) 2	28400 0035						SELWYN	ON	KOL 2HO	SMITH-ENNISMORE						
Indirectly Affected (I) 2	28400 0034						SELWYN	ON	KOL 2HO	PT E 1/2 LT 24 CON 8 SMITH PT 3, 45R3260 ; SMITH-ENNISMORE						
maneety / tireeted (i)	20100 0031						32244114		102 2110	PT E 1/2 LT 24 CON 8 SMITH PT 3, 45R3260						
Indirectly Affected (I) 2	28400 0034				,		SELWYN	ON	KOL 2HO	; SMITH-ENNISMORE						
										PT S/W 1/4 LT 25 CON 8 SMITH AS IN R436443 EXCEPT R611603 ; SMITH-	SAYYIDAH ZAINAB MUSLIM COMMUNITY CENTRE Inst					
Indirectly Affected (I) 2	28400 0047						Lakefield	ON	KOL 2HO	ENNISMORE	No. PE375282	1349 Buckhorn Rd		Lakefield	ON	KOL 2HO
										PT S/W 1/4 LT 25 CON 8 SMITH AS IN	SAYYIDAH ZAINAB MUSLIM					_
Indirectly Affected (I) 2	28400 0047						Lakefield	ON	KOL 2HO	R436443 EXCEPT R611603; SMITH- ENNISMORE	COMMUNITY CENTRE Inst No. PE375282	1349 Buckhorn Rd		Lakefield	ON	KOL 2HO
mancetty Affected (I)	_0 700 0047					1	Lunciiciu	014	NOE ZI IO	ETTTOTIONE	SAYYIDAH ZAINAB MUSLIM	25 15 Buckforff Nu		Lunciiciu		100 2110
										PT S/W 1/4 LT 25 CON 8 SMITH PT 1,	COMMUNITY CENTRE Inst					
Indirectly Affected (I) 2	28400 0049					_	Brampton	ON	L6Y 5T2	45R8766 ; SMITH-ENNISMORE	No. PE375282 SAYYIDAH ZAINAB MUSLIM	1349 Buckhorn Rd		Lakefield	ON	KOL 2H0
										PT S/W 1/4 LT 25 CON 8 SMITH PT 1,	COMMUNITY CENTRE Inst					
Indirectly Affected (I) 2	28400 0049				,		Manotick	ON	K4M 1B2	45R8766 ; SMITH-ENNISMORE	No. PE375282	1349 Buckhorn Rd		Lakefield	ON	K0L 2H0
										PT S/W 1/4 LT 25 CON 8 SMITH PT 1,	THE BANK OF NOVA SCOTIA	Retail Service Center				
Indirectly Affected (I) 2	28400 0049						Brampton	ON	L6Z 3T7	45R8766 ; SMITH-ENNISMORE	Inst. No. PE367300	10 Wright Boulevard		Stratford	ON	N4Z 1H3
Indirectly Affected (I) 2	28400 0049						Brampton	ON	L6Z 3T7	PT S/W 1/4 LT 25 CON 8 SMITH PT 1, 45R8766; SMITH-ENNISMORE	THE BANK OF NOVA SCOTIA Inst. No. PE367300	10 Wright Boulevard		Stratford	ON	N4Z 1H3
manesay / messes (i)	20 100 00 13						Drampton.		202 3 17	isheree yearning Enniement	COMPUTERSHARE TRUST	20 Wilging Bodievara		otrationa -		17.12.27.10
											COMPANY OF CANADA C/O					
										PT S/W 1/4 LT 25 CON 8 SMITH PT 2,	FIRST NATIONAL FINANCIAL GP CORPORATION Inst. No	100 UNIVERSITY AVENUE				
Indirectly Affected (I) 2	28400 0050						Lakefield	ON	KOL 2HO	45R8766; SMITH-ENNISMORE	PE312284 AND PE314256	SUITE 700, NORTH TOWER		Toronto	ON	M5J 1V6
											COMPUTERSHARE TRUST COMPANY OF CANADA C/O					
											FIRST NATIONAL FINANCIAL					
										PT S/W 1/4 LT 25 CON 8 SMITH PT 2,	GP CORPORATION Inst. No	100 UNIVERSITY AVENUE				
Indirectly Affected (I) 2	28400 0050						Lakefield	ON	KOL 2HO	45R8766 ; SMITH-ENNISMORE	PE312284 AND PE314256 COMPUTERSHARE TRUST	SUITE 700, NORTH TOWER		Toronto	ON	M5J 1V6
											COMPANY OF CANADA C/O					
											FIRST NATIONAL FINANCIAL					
Indirectly Affected (I)	20400 0051						Lakefield	ON	KOL 2HO	PT S/W 1/4 LT 25 CON 8 SMITH PT 2, 45R7068 ; TOWNSHIP OF SELWYN	GP CORPORATION Inst. No PE312284 AND PE314256	100 UNIVERSITY AVENUE SUITE 700, NORTH TOWER		Toronto	ON	MEL 1VG
Indirectly Affected (I) 2	28400 0051				,		Lakeneid	ON	KUL ZHU	PT S/W 1/4 LT 25 CON 8 SMITH PT 2,	THE TORONTO-DOMINION	4720 Tahoe Boulevard		Toronto	UN	M5J 1V6
Indirectly Affected (I) 2	28400 0051				,		Lakefield	ON	KOL 2HO	45R7068 ; TOWNSHIP OF SELWYN	BANK Inst No. PE214278	5th Floor		Mississauga	ON	L4W 5P2
											CANADIAN IMPERIAL BANK OF COMMERCE Inst. No.					
											PE334180					
										PT S/W 1/4 LT 25 CON 8 SMITH PT 2,	Lender Reference Number:	PO Box 115 Commerce				
Indirectly Affected (I) 2	28400 0051						Lakefield	ON	KOL 2HO	45R7068 ; TOWNSHIP OF SELWYN PT S/W 1/4 LT 25 CON 8 SMITH PT 1,	003482160 Inst	Court Postal Stn		Toronto	ON	M5L 1E5
Indirectly Affected (I) 2	28400 0052						Lakefield	ON	KOL 2HO	45R1415 ; SMITH-ENNISMORE	No. PE346646		R.R. #1	Lakefield	ON	K0L 2H0
								_		PT S/W 1/4 LT 25 CON 8 SMITH AS IN	ROYAL BANK OF CANADA					
Indirectly Affected (I) 2	28400 0053						Lakefield	ON	KOL 2HO	R423547 ; TOWNSHIP OF SELWYN	Inst. No. PE323009	7101 Park Avenue 5th Floor MTL SD BSC Commercial		Montreal,	QC	H3N 1X9
										PT S/W 1/4 LT 25 CON 8 SMITH PT 1,	ROYAL BANK OF CANADA	Coll Proc,101 AV DU PARC				
Indirectly Affected (I) 2	28400 0054			1771452 ONTARIO LTD.	1858 8th Line		Lakefield	ON	KOL 2HO	45R3251 ; SELWYN	Inst. No. PE342126	5TH FLR		Montreal,	QC	H3N 1X9
T										PT W 1/2 LT 25 CON 7 SMITH AS IN R439191 EXCEPT PTS 16 & 18, EXPROP		MTL SD BSC Commercial				
										PLR166989 ; SMITH-ENNISMORE; 1241	ROYAL BANK OF CANADA	Coll Proc,101 AV DU PARC				
Indirectly Affected (I)	28409 0082			KD PROPERTIES LIMITED	2235 Old Norwood Road		Peterborough	ON	K9J 6X8	HWY 507	Inst. No. PE342126	5TH FLR		Montreal,	QC	H3N 1X9
				LAKEFIELD CEMETERY &						PT N 1/2 LT 24 CON 7 SMITH PTS 2 & 3 45R 13065 & PT 1 45R-5933 ; SMITH-	1					
Indirectly Affected (I) 2	28409 0058			CREMATORIUM INC.	1331 BUCKHORN ROAD		Lakefield	ON	KOL 2HO	ENNISMORE-LAKEFIELD						
		•	•	•	•	•	•	•	•	•	•	<u>. </u>		•	•	

Directly Affected (D) Indirectly Affected (I)	PIN	First Name	Last Name	Company Name	Address Line 1	Address Line 2	City	Province	Postal Code	Property Description	Mortgage, Lien/Lease/Encumbrances	Address Line 1	Address Line 2	City	Province	Postal Code
Indirectly Affected (I)	28409-0171			LAKEFIELD CEMETERY & CREMATORIUM INC.	1331 BUCKHORN ROAD		Lakefield	ON	KOL 2HO	PT N 1/2 LT 24 CON 7 SMITH PT 4 45R13065; SMI-ENN-LAK						
								1		PT N 1/2 LT 24 CON 7 SMITH AS IN						
Indirectly Affected (I)	28409 0057						Lakefield	ON	KOL 2HO	R637328 ; SMITH-ENNISMORE PT N 1/2 LT 24 CON 7 SMITH AS IN					1	
										R632130 ; SMITH-ENNISMORE; TOWNSHIP						
Indirectly Affected (I)	28409 0056				,		Lakefield	ON	KOL 2HO	OF SELWYN PT N 1/2 LT 24 CON 7 SMITH AS IN						
										R632130 ; SMITH-ENNISMORE; TOWNSHIP						
Indirectly Affected (I)	28409 0056				,		Lakefield	ON	KOL 2HO	OF SELWYN PT N 1/2 LT 24 CON 7 SMITH , PT 1,						
Indirectly Affected (I)	28409 0055						Lakefield	ON	KOL 2HO	45R1209; SMITH-ENNISMORE						
								.		PT N 1/2 LT 24 CON 7 SMITH AS IN						
Indirectly Affected (I)	28409 0054						Lakefield	ON	KOL 2HO	R555625 ; SMITH-ENNISMORE	COMPUTERSHARE TRUST					
											COMPANY OF CANADA C/O					
										PT N 1/2 LT 24 CON 7 SMITH; SMITH-	FIRST NATIONAL FINANCIAL GP CORPORATION Inst. No	100 UNIVERSITY AVENUE				
Indirectly Affected (I)	28409 0196						Lakefield	ON	KOL 2HO	ENNISMORE	R741035	SUITE 700, NORTH TOWER		Toronto	ON	M5J 1V6
											COMPUTERSHARE TRUST					
											COMPANY OF CANADA C/O FIRST NATIONAL FINANCIAL					
			<u> </u>							PT N 1/2 LT 24 CON 7 SMITH; SMITH-	GP CORPORATION Inst. No	100 UNIVERSITY AVENUE				
Indirectly Affected (I)	28409 0196						Lakefield	ON	KOL 2H0	ENNISMORE	R741035 CANADIAN IMPERIAL BANK	SUITE 700, NORTH TOWER		Toronto	ON	M5J 1V6
											OF COMMERCE Inst. No.					
										PT N 1/2 LT 24 CON 7 SMITH AS IN	PE316419 Lender Reference Number:	PO Box 115 Commerce				
Indirectly Affected (I)	28409 0198						Lakefield	ON	KOL 2HO	R741034; SMITH-ENNISMORE	2006424284	Court Postal Stn		Toronto	ON	M5L 1E5
	20400 0400									PT N 1/2 LT 24 CON 7 SMITH AS IN						
Indirectly Affected (I)	28409 0198						Lakefield	ON	KOL 2HO	R741034; SMITH-ENNISMORE	CANADIAN IMPERIAL BANK				1	
											OF COMMERCE Inst. No.					
										PT N 1/2 LT 24 CON 7 SMITH AS IN	PE288189	PO Box 115 Commerce				
Indirectly Affected (I)	28409 - 0051						Lakefield	ON	KOL 2HO	R574229; SMITH-ENNISMORE		Court Postal Stn		Toronto	ON	M5L 1E5
											SCOTIA MORTGAGE					
Indirectly Affected (I)	28409 0050			MARTIN MUSIAL & ASSOCIATES LTD	13501 Mississauga Road		Caledon	ON	L7C 1X3	PT N 1/2 LT 24 CON 7 SMITH , PT 1, 45R6268 ; SELWYN TOWNSHIP	CORPORATION Inst No. PE323711	Portage Place S.C 1154 Chemong Rd Unit 42		Peterborough	ON	К9Н 7Ј6
(,											SCOTIA MORTGAGE					
Indirectly Affected (I)	28409 0049						Lakefield	ON	KOL 2HO	PT N 1/2 LT 24 CON 7 SMITH AS IN R591822 ; SMITH-ENNISMORE	CORPORATION Inst No. PE323711	Portage Place S.C 1154 Chemong Rd Unit 42		Peterborough	ON	K9H 7J6
maneetry Arrected (i)	20403 0043						Lakeneid	ON	ROL 2110	N331022, SWITT ENVISIONE	12323711	Chemong Na Onic 42		reterborough	014	18311 730
La Parath Affanta I (I)	20400 0040								KO1 2110		Inst. No. PE372272			IK tal	ON	LAD 250
Indirectly Affected (I)	28409 0048						Lakefield	ON	KOL 2HO	45R7329 ; SMITH-ENNISMORE				Keswick	ON	L4P 3E9
			<u> </u>								Inst. No. PE372272					
Indirectly Affected (I)	28409 0048						Lakefield	ON	KOL 2HO	45R7329 ; SMITH-ENNISMORE	c/o			Keswick	ON	L4P 3E9
										PT N 1/2 LT 24 CON 7 SMITH , PTS 1 & 2,	Assured mortgages Inst. No					
Indirectly Affected (I)	28409 0047						Lakefield	ON	KOL 2HO	45R7329 ; SMITH-ENNISMORE	PE292957 and PE373715 c/o			Brampton	ON	L6X 1A8
											Assured Mortgages/Works					
Indirectly Affected (I)	28409 0047						Lakefield	ON	KOL 2HO	PT N 1/2 LT 24 CON 7 SMITH , PTS 1 & 2, 45R7329 ; SMITH-ENNISMORE	Inst. No PE292957 and PE373715			Bramaton	ON	L6X 1A8
mairectly Affected (1)	20409 0047						Lakeneid	UN	KUL ZHU	43K7329 , SIVITIT-ENNISIVIORE	PES/3/13			Brampton	ON	LOX 1Ao
										PT N 1/2 LT 24 CON 7 SMITH , PT 4,	ROYAL BANK OF CANADA	10 York Mills Road, 3rd				M2P 0A2
Indirectly Affected (I)	28409 0046						Lakefield	ON	KOL 2HO	45R2965 ; SMITH-ENNISMORE	Inst. No. PE201377	Floor		Toronto	ON	
										PT N 1/2 LT 24 CON 7 SMITH , PT 4,	ROYAL BANK OF CANADA	10 York Mills Road, 3rd				M2P 0A2
Indirectly Affected (I)	28409 0046						Lakefield	ON	KOL 2HO	45R2965 ; SMITH-ENNISMORE	Inst. No. PE201377	Floor		Toronto	ON	
											KAWARTHA LAKES					
											INVESTMENTS LTD c/o					
											Mortgage Plus, Inst No PE308859 and PE326985 and					
	20.105.55									PT N 1/2 LT 24 CON 7 SMITH , PT 3,	PE349702 and PE375023.					We
Indirectly Affected (I)	28409 0045						Lakefield	ON	KOL 2HO	45R2965 ; SMITH-ENNISMORE		329 Reid St.		Peterborough	ON	K9H 4G3
											KAWARTHA LAKES					
											INVESTMENTS LTD c/o Mortgage Plus, Inst No					
											PE308859 and PE326985 and					
Indirectly Affected (1)	20400 0045						l akofiald	ON	KOL 3UG	PT N 1/2 LT 24 CON 7 SMITH, PT 3,	PE349702 and PE375023.	220 Beid C+		Dotorbara	ON	KOLL 4.C.2
Indirectly Affected (I)	28409 0045					1	Lakefield	ON	KOL 2HO	45R2965 ; SMITH-ENNISMORE	1	329 Reid St.		Peterborough	ON	K9H 4G3

Directly Affected (D)	PIN	First Name	Last Name	Company Name	Address Line 1	Address Line 2	City	Province	Postal Code	Property Description	Mortgage,	Address Line 1	Address Line 2	City	Province	Postal Code
Indirectly Affected (I)	PIIN	First Name	Last Name	Company Name	Address Line 1	Address Line 2	City	Province	Postal Code	PT N 1/2 LT 24 CON 7 SMITH , PTS 4 TO 6,	Lien/Lease/Encumbrances	Address Line 1	Address Line 2	City	Province	Postal Code
										45R10579, S/T & T/W R624409; SMITH-	ROYAL BANK OF CANADA	10 York Mills Road, 3rd				M2P 0A2
Indirectly Affected (I)	28409 0044						Lakefield	ON	KOL 2H0	PT N 1/2 LT 24 CON 7 SMITH , PTS 4 TO 6,	Inst. No. PE234905	Floor		Toronto	ON	
										45R10579, S/T & T/W R624409; SMITH-						
Indirectly Affected (I)	28409 0044						Lakefield	ON	KOL 2H0	ENNISMORE-LAKEFIELD PT N 1/2 LT 24 CON 7 SMITH , PTS 1 TO 3,				-		
										45R10579, S/T & T/W R624409;						
Indirectly Affected (I)	28409 0043						Lakefield	ON	KOL 2HO	SMITH-ENNISMORE-LAKEFIELD	FIRST MATIONAL FINANCIAL					
										PT N 1/2 LT 24 CON 7 SMITH , PT 2,	FIRST NATIONAL FINANCIAL GP CORPORATION Inst. No.	100 UNIVERSITY AVENUE				
Indirectly Affected (I)	28409 0042						Lakefield	ON	KOL 2HO	45R2965 ; SMITH-ENNISMORE	PE338346	SUITE 700, NORTH TOWER	₹	Toronto	ON	M5J 1V6
Indirectly Affected (I)	28409 0042						Lakefield	ON	KOL 2HO	PT N 1/2 LT 24 CON 7 SMITH , PT 2, 45R2965 ; SMITH-ENNISMORE	THE TORONTO-DOMINION BANK Inst. No. R738872	4720 Tahoe Boulevard 5th Floor		Mississauga	ON	L4W 5P2
, , , ,											KAWARTHA CREDIT UNION					
Indirectly Affected (I)	28409 0041						Lakefield	ON	KOL 2H0	PT N 1/2 LT 24 CON 7 SMITH , PT 1, 45R2965; TOWNSHIP OF SELWYN	LIMITED Inst. No. R738995	1054 Monaghan Rd	BOX 116	Peterborough	ON	K9J 6Y5
,										PT N 1/2 LT 24 CON 7 SMITH; PT E 1/2 LT				- consensus		
Indirectly Affected (I)	28409 0039						Lakefield	ON	KOL 2H0	23 CON 7 SMITH; SMITH-ENNISMORE PT N 1/2 LT 24 CON 7 SMITH; PT E 1/2 LT						
Indirectly Affected (I)	28409 0039						Lakefield	ON	KOL 2HO	23 CON 7 SMITH ; SMITH-ENNISMORE						
										PT E 1/2 LT 23 CON 7 SMITH , PT 1,						
										45R7052; SMITH-ENNISMORE; SUBJECT TO EXECUTION 98-0553, IF ENFORCEABLE.	ROYAL BANK OF CANADA	10 York Mills Road, 3rd				M2P 0A2
Indirectly Affected (I)	28409 0035						Lakefield	ON	KOL 2HO	;	Inst. No. PE332774	Floor		Toronto	ON	
										PT E 1/2 LT 23 CON 7 SMITH, PT 1, 45R7052; SMITH-ENNISMORE; SUBJECT						
										TO EXECUTION 98-0553, IF ENFORCEABLE.						
Indirectly Affected (I)	28409 0035						Lakefield	ON	KOL 2H0	; PT E 1/2 LT 22 CON 7 SMITH; PT W 1/2 LT	Inst. No. PE335629	PO Box 2581 STN Central		Calgary	AB	T2P 1C8
										23 CON 7 SMITH AS IN R223789						
										EXCEPTR606336 AND PT 37, EXPROP PL	THE DANK OF NOVA COOTIA	Ratail Coming Contain				
Indirectly Affected (I)	28409 0195						Lakefield	ON	KOL 2H0	R170267 AND PT 1 45R9982; TOWNSHIP OFSELWYN	THE BANK OF NOVA SCOTIA Inst. No.PE359211	Retail Service Center 10 Wright Boulevard		Stratford	ON	N4Z 1H3
										PT E 1/2 LT 22 CON 7 SMITH; PT W 1/2 LT						
										23 CON 7 SMITH AS IN R223789 EXCEPTR606336 AND PT 37, EXPROP PL						
										R170267 AND PT 1 45R9982; TOWNSHIP	THE BANK OF NOVA SCOTIA					
Indirectly Affected (I)	28409 0195						Lakefield	ON	KOL 2H0	OFSELWYN	Inst. No. PE359211 CANADIAN IMPERIAL BANK	10 Wright Boulevard		Stratford	ON	N4Z 1H3
											OF COMMERCE Inst. No.					
Indirectly Affected (I)	28409 0194						Lakefield	ON	KOL 2H0	PT LT 23 CON 7 SMITH, PART 1 45R9982; TOWNSHIP OF SELWYN	PE371913	PO Box 115 Commerce Court Postal Stn		Toronto	ON	M5L 1E5
manectly Affected (i)	28409 0194						Lakelleid	ON	ROL 2110	TOWNSHIP OF SELWTIN	CANADIAN IMPERIAL BANK	Court Postal Stil		Toronto	ON	IVISE IES
										DT 17 32 CON 7 CMITH DADT 4 45 D0022.	OF COMMERCE Inst. No.	DO Day 115 Commons				
Indirectly Affected (I)	28409 0194						Lakefield	ON	KOL 2HO	PT LT 23 CON 7 SMITH, PART 1 45R9982; TOWNSHIP OF SELWYN	PE371913	PO Box 115 Commerce Court Postal Stn		Toronto	ON	M5L 1E5
											CANADIAN IMPERIAL BANK					
										PT E 1/2 LT 22 CON 7 SMITH AS IN R606336	OF COMMERCE Inst. No. 6 PE371913	PO Box 115 Commerce				
Indirectly Affected (I)	28409 0032						Lakefield	ON	KOL 2HO	; SMITH-ENNISMORE		Court Postal Stn		Toronto	ON	M5L 1E5
										PT E 1/2 LT 22 CON 7 SMITH AS IN R606336	CANADIAN IMPERIAL BANK					
Indirectly Affected (I)	28409 0032						Lakefield	ON	KOL 2HO	; SMITH-ENNISMORE	Inst. No. 636538	PO Box 119, Ward Street		Bridgenorth	ON	K0L 1HO
Indirectly Affected (I)	28409 0032						Lakefield	ON	KOL 2HO	PT E 1/2 LT 22 CON 7 SMITH AS IN R606336 ; SMITH-ENNISMORE	6					
manectly Affected (I)					,			OIN OIN		PT E 1/2 LT 22 CON 7 SMITH , PT 1,		1				
Indirectly Affected (I)	28409 0031					RR # 3	Lakefield	ON	KOL 2HO	45R1091 ; SMITH-ENNISMORE W 1/2 LT 22 CON 7 SMITH; PT E 1/2 LT 22						
										CON 7 SMITH AS IN R660822 EXCEPT PT						
Indianal ACC + 100	20400 0000			DUEN HOLDINGS ING	2368 Armstrong Lane East		I alication I	ON	WOL 2112	35, EXPROP PL R170267; SMITH-						
Indirectly Affected (I)	28409 0030			RIJEN HOLDINGS INC.			Lakefield	ON	KOL 2HO	PT E 1/2 LT 21 CON 7 SMITH , PT 1,	ROYAL BANK OF CANADA	3rd Floor, 401 George				
Indirectly Affected (I)	28409 0027			RIJEN HOLDINGS INC.	2368 Armstrong Lane East		Lakefield	ON	KOL 2HO	45R6921; SMITH-ENNISMORE	Inst. No. PE36189	Street N		Peterborough	ON	K9H 3R4
Indirectly Affected (I)	28409 0027						Lakefield	ON	KOL 2HO	PT E 1/2 LT 21 CON 7 SMITH , PT 1, 45R6921 ; SMITH-ENNISMORE	THE BANK OF NOVA SCOTIA Inst. No. PE305433	111 Hunter Street West,		Peterborough	ON	K9H 7G5
(1)										PT E 1/2 LT 21 CON 7 SMITH , PTS 4 & 8,		13.23.23.33.4	1	12.22.00		
Indirectly Affected (I)	28409-0026			RIJEN HOLDINGS INC.	2368 Armstrong Lane East		Lakefield	ON	KOL 2H0	45R7488; S/T & T/W R513686; SMITH- ENNISMORE						
manectly Affected (I)	20709-0020			MUSER HOLDHAGO HAC.	2500 Amstrong Lane East		LUNCHEIU	OIN .	NOL ZIIU	PT E 1/2 LT 21 CON 7(SMITH), PTS 3 & 7			+			
Indirectly Affected (1)	20400 0025			KAWARTHA STAIR & RAIL INC.	1500 EICHTH LINE		Lakofiold	ON	KOL 3LIO	45R7488; S/T & T/W R512713; SMITH- ENNISMORE-LAKEFIELD	ROYAL BANK OF CANADA	Place Ville-Marie		Montroal	00	H3C 3A0
Indirectly Affected (I)	28409 0025			Formerly 2675510 ONTARIO LIMITED	TOOS CIOU I H LINE		Lakefield	UN	KOL 2HO	PT E 1/2 LT 21 CON 7 SMITH , PTS 2 & 6,	Inst. No. PE176275 CANADIAN IMPERIAL BANK	2nd Floor, North Wing	+	Montreal	ις.	H3C 3A9
1.11. 11.10.	20.400.000			DDEC CTAR DELL'EST	4577 5100-00-00-			0.11		45R7488; S/T & T/W R638588 ; SMITH-	OF COMMERCE	DO D. 442 W. 15				
Indirectly Affected (I)	28409 0024			PRES-STAR PEWTER LIMITED	1577 EIGHTH LINE]	Lakefield	ON	KOL 2HO	ENNISMORE	Inst. No. R675508	PO Box 119, Ward Street		Bridgenorth	UN	KOL 1HO

Directly Affected (D)	PIN	First Name	Last Name	Company Name	Address Line 1	Address Line 2	City	Province	Postal Code	Property Description	Mortgage,	Address Line 1	Address Line 2	City	Province	Postal Code
Indirectly Affected (I)	1 114	That Name	Last Warrie	Company Name	Address Ellie I	Address Line 2	City	Trovince	l ostal code	PT E 1/2 LT 21 CON 7(SMITH), PTS 1 & 5,	Lien/Lease/Encumbrances CANADIAN IMPERIAL BANK	Address Line 1	Audiess Eine 2	City	Trovince	i ostai couc
										45R7488; S/T & T/W R606730;	OF COMMERCE					,
Indirectly Affected (I)	28409 0023			ROTO SPA INCORPORATED	1565 COUNTY ROAD 18		Lakefield	ON	KOL 2HO	SMITH-ENNISMORE-LAKEFIELD	Inst. No. R675508	PO Box 119, Ward Street		Bridgenorth	ON	K0L 1HO
										W 1/2 LT 21 CON 7 SMITH; E 1/2 LT 21 CON	N .					!
										7 SMITH EXCEPT R633017, PT 1 45R6921, PT 1 - 8 45R7488 & EXPROP PL R170627;						,
										SMI-ENN-LAK						!
Indirectly Affected (I)	28409 0028						Lakefield	ON	KOL 2H0	PROPERTY						
										W 1/2 LT 21 CON 7 SMITH; E 1/2 LT 21 CON 7 SMITH EXCEPT R633017, PT 1 45R6921,	N					!
										PT 1 - 8 45R7488 & EXPROP PL R170627;						!
										SMI-ENN-LAK						!
Indirectly Affected (I)	28409 0028						Lakefield	ON	KOL 2HO	PROPERTY		MATI CD DCC Communication				
												MTL SD BSC Commercial Coll Proc				,
										E 1/2 LT 20 CON 7 SMITH EXCEPT PT 30,	ROYAL BANK OF CANADA	630 Rene Levesque Blvd.				!
Indirectly Affected (I)	28409-0022						Lakefield	ON	KOL 2HO	EXPROP PL R170267 ; SMITH-ENNISMORE	Inst. No. PE136069	W. 6th Floor		Montreal	QC	H3B 1S6
										E 1/2 LT 20 CON 7 SMITH EXCEPT PT 30,						!
Indirectly Affected (I)	28409-0022						Lakefield	ON	KOL 2HO	EXPROP PL R170267 ; SMITH-ENNISMORE						!
										PT LT 19 CON 7 SMITH; PT W 1/2 LT 20						
In divided by Afforday (1)	20400 0010						ا مادمان ماط	ON	KOL 3110	CON 7 SMITH , PTS 1 TO 3, 45R1045; S/T						!
Indirectly Affected (I)	28409 0018						Lakefield	ON	KOL 2HO	R375778 ; TOWNSHIP OF SELWYN PT LT 19 CON 7 SMITH , PT 9, 45R6968;				+	+	
										TOWNSHIP OF SELWYN Address:						!
Indirectly Affected (I)	28409-0012						Lakefield	ON	KOL 2HO	DT IT 10 CON 7 CONTIN DTG 1 C C		ļ		1		
Indirectly Affected (I)	28409 0011						Lakefield	ON	KOL 2HO	PT LT 19 CON 7 SMITH , PTS 4 & 8, 45R6968; TOWNSHIP OF SELWYN						,
maneetly reflected (i)	20103 0011						Editeriora		INOL 2110	PT LT 19 CON 7 SMITH , PTS 4 & 8,						
Indirectly Affected (I)	28409 0011						Lakefield	ON	KOL 2HO	45R6968; TOWNSHIP OF SELWYN						
Indirectly Affected (1)	28409 0010						Lakefield	ON	KOL 2HO	PT LT 19 CON 7 SMITH , PTS 3 & 7, 45R6968; TOWNSHIP OF SELWYN						,
Indirectly Affected (I)	28409 0010						Lakeneiu	ON	KUL ZHU	PT LT 19 CON 7 SMITH , PTS 3 & 7,	Inst No.			+		
Indirectly Affected (I)	28409 0010						Lakefield	ON	KOL 2H0	45R6968; TOWNSHIP OF SELWYN	PE247755 and PE286322		P.O. Box 1387	Peterborough	ON	K9J 7H6
La dina atha Affa ata da (1)	20400 0000			THE CORPORATION OF THE	1210 Cantus Line		Calama	ON.	KOL CVE	PT LT 19 CON 7 SMITH , PTS 1, 2, 5 & 6,	Inst No.		D O D - : 1207	Data de avante	ON	KO1 7116
Indirectly Affected (I)	28409 0009			TOWNSHIP OF SMITH MICHAEL BATTAGLIA ENTERPRISES	1310 Centre Line		Selwyn,	ON	K9J 6X5	45R6968; SMITH-ENNISMORE PT LT 19 CON 7 SMITH, PT 2, 45R8764;	PE247755 Inst No.		P.O. Box 1387	Peterborough	ON	K9J 7H6
Indirectly Affected (I)	28409 0008				2109 Katchewanooka Cr.	R.R. #4	Selwyn	ON	K0H 1L0	SMITH-ENNISMORE-LAKEFIELD	PE247755		P.O. Box 1387	Peterborough	ON	к9Ј 7Н6
				MICHAEL BATTAGLIA ENTERPRISES						PT LT 19 CON 7 SMITH , PT 2, 45R8764 ;	1601673 ONTARIO INC. Inst					
Indirectly Affected (I)	28409 0008			MICHAEL BATTAGLIA ENTERPRISES	2109 Katchewanooka Cr.	R.R. #4	Selwyn	ON	KOH 1LO	SMITH-ENNISMORE-LAKEFIELD PT LT 19 CON 7 SMITH , PT 2, 45R8764 ;	No. PE247755 THE BANK OF NOVA SCOTIA	121 George St. N. 1154 Chemong Road	P.O. Box 1387	Peterborough	ON	К9Ј 7Н6
Indirectly Affected (I)	28409 0008				2109 Katchewanooka Cr.	R.R. #4	Selwyn	ON	K0H 1L0	SMITH-ENNISMORE-LAKEFIELD	Inst. No. PE359952	Portage Place, Unit 42		Peterborough	ON	к9Н 7Ј6
				MICHAEL BATTAGLIA ENTERPRISES						PT LT 19 CON 7 SMITH , PT 2, 45R8764 ;						
Indirectly Affected (I)	28409 0008			LTD.	2109 Katchewanooka Cr.	R.R. #4	Selwyn	ON	KOH 1LO	SMITH-ENNISMORE-LAKEFIELD PT LT 19 CON 7 SMITH, BEING PTS 3 & 4					_	
										45R8764 ; S/T & T/W R606416 ; SMITH-						,
										ENNISMORE-LAKEFIELD-LAKEFIELD 1293						,
Indirectly Affected (I)	28409 0180			DURABLE FENCE LTD.	286 Lindsay Road		Peterborough	ON	K9J 6X3	EIGHTH LINE	BANK OF MONTREAL Inst.	100 King Chroat West D1				
Indirectly Affected (I)	28409-0007			JON BURMAN HOLDINGS LTD.	1293 CENTER LINE RD		Selwyn,	ON	K9J 6X5	PT LT 19 CON 7 SMITH , PT 1, 45R8764 ; SMITH-ENNISMORE-LAKEFIELD	No. PE310996	100 King Street West, B1 Level		Toronto	ON	M5X 1A1
()							, ,			PT LT 19 CON 7 SMITH , PT 1, 45R2976						
Ladinard Afficial (I)	20400 0004								KO11410	EXCEPT PT 1, 45R6993; SMITH-						,
Indirectly Affected (I)	28409 0004			+			Selwyn	ON	KOH 1LO	PT LT 19 CON 7 SMITH, PT 1, 45R6993;		1		+	+	
				.	5484 Tomken Road Suite					SMITH-ENNISMORE Address 1393 8TH						!
Indirectly Affected (I)	28409 0003		1	2692465 ONTARIO INC.	7		Mississauga	ON	L4W 2Z6	LINE		ļ		1	1	'
				MARSHALLS AGGREGATE EQUIPMENT						PT LT 19 CON 7 SMITH, BEING PTS 1, 2, 3 & 4 45R8173; S/T & T/W R606416; SMITH-						!
Indirectly Affected (I)	28409 0179			.	1293 CENTER LINE RD		Selwyn,	ON	K9J 6X5	ENNISMORE-LAKEFIELD						!
Indirectly Affected (I)	28409 0006			THE CORPORATION OF THE COUNTY OF PETERBOROUGH	470 Water Street		Peterborough	ON	K9H 3M3	PT LT 19 CON 7 SMITH, PT 1, 45R2213; SMITH-ENNISMORE; 1275 CENTRE LINE RD						!
manectly Affected (I)	20403 0000			OI TETENBOROUGH	יייס ייימובו אוופפנ		i erei noi ongli	OIN	CINIC LIEVI	PT LT 19 CON 7 SMITH AS IN R398308;	<u> </u>	 	1	+		
Indirectly Affected (I)	28409 0013						Selwyn,	ON	K9J 6X5	SMITH-ENNISMORE						
Indirectly Affected (1)	28400 0012						Solvers	ON	KOLEVE	PT LT 19 CON 7 SMITH AS IN R398308;						!
Indirectly Affected (I)	28409 0013						Selwyn,	ON	K9J 6X5	SMITH-ENNISMORE PT LT 18 CON 7 SMITH PT 2, 45R6337				1	1	
Indirectly Affected (I)	28424 0141						Selwyn,	ON	K9J 6X5	EXCEPT PT 1, 45R15102			<u> </u>	<u> </u>		<u> </u>
	20.12.							01:	W2 : 5::-	PT LT 18 CON 7 SMITH PT 2, 45R6337						
Indirectly Affected (I)	28424 0141						Selwyn,	ON	K9J 6X5	EXCEPT PT 1, 45R15102	CANADIAN IMPERIAL BANK			1	1	
											OF COMMERCE Inst. No.					<u>'</u>
				THE CORPORATION OF THE						PT LT 18 CON 7 SMITH PT 1 ON PL	PE363070 Lender Reference					<u>'</u>
Indirectly Affected (1)	20424 0140			TOWNSHIP OF SMITH-ENNISMORE LAKEFIELD	1210 Contro Lina		Dotorborough	ON	KOLEVE	45R15102; TOWNSHIP OF SMITH- ENNISMORE-LAKEFIELD	Number: 8922384858	PO Box 115 Commerce Court Postal Stn		Toronto	ON	NACI 155
Indirectly Affected (I)	28424 0140	<u> </u>	1	LANLITELD	1310 Centre Line	<u> </u>	Peterborough	ON	K9J 6X5	TEIMINIONE-PAVELIEFD	1	COULT FUSIAL SUI		Toronto	JOIN	M5L 1E5

Directly Affected (D)							I			Mortgage,	Ī				
Indirectly Affected (I)	I First Name	Last Name	Company Name	Address Line 1	Address Line 2	City	Province	Postal Code	Property Description	Lien/Lease/Encumbrances	Address Line 1	Address Line 2	City	Province	Postal Code
									PART OF LOT 18, CONCESSION 7 SMITH AS IN R364551 & R157234, SAVE & EXCEPT	CANADIAN IMPERIAL BANK					
									PART 51, 45R372 & PART 1, 45R16268; S/T						
			THE CORPORATION OF THE						BENEFICIARIES INTEREST IN R364551; TOWNSHIP OF SELWYN 1280 CENTRE	PE363070 Lender Reference Number: 8922384858	PO Box 115 Commerce				
Indirectly Affected (I) 284	124 0143		TOWNSHIP OF SELWYN	1310 Centre LineRD		Peterborough	ON	К9Ј 6Х5	LINE	Wallisel. 0322304030	Court Postal Stn		Toronto	ON	M5L 1E5
									DT 17 40 CON 7 CANTU DT 4 45 D2744	CANADIAN IMPERIAL BANK					
									PT LT 18 CON 7 SMITH PT 1, 45R3714 EXCEPT PT 1, 45R4311; SMITH-	OF COMMERCE Inst. No. PE235785 Lender Reference	33 Yonge Street				
Indirectly Affected (I) 284	124 0040					SELWYN	ON	K9J 6X5	ENNISMORE	Number: 115012382	Suite 700		Toronto	ON	M5E 1G4
									PT LT 18 CON 7 SMITH PT 1, 45R3714	CANADIAN IMPERIAL BANK OF COMMERCE Inst. No.					
									EXCEPT PT 1, 45R4311; SMITH-	PE235785 Lender Reference	33 Yonge Street				
Indirectly Affected (I) 284	124 0040					SELWYN	ON	K9J 6X5	ENNISMORE	Number: 115012382	Suite 700		Toronto	ON	M5E 1G4
Indirectly Affected (I) 284	124 0039					SELWYN	ON	K9J 6X5	PT LT 18 CON 7 SMITH PT 4 45R303, PT 1 45R4311; SMI-ENN-LAK	KAWARTHA CREDIT UNION LIMITED Inst. No. LT109048	1054 Monaghan Rd	BOX 116	Peterborough	ON	K9J 6Y5
									PT LT 18 CON 7 SMITH PT 4 45R303, PT 1	KAWARTHA CREDIT UNION					1.00 0.0
Indirectly Affected (I) 284	124 0039					SELWYN	ON	K9J 6X5	45R4311; SMI-ENN-LAK	LIMITED Inst. No. LT109048	1054 Monaghan Rd	BOX 116	Peterborough	ON	K9J 6Y5
Indirectly Affected (I) 284	124 0038					SELWYN	ON	K9J 6X5	PT LT 18 CON 7 SMITH PT 3, 45R303; SMITH-ENNISMORE						
, ,									PT LT 18 CON 7 SMITH PT 3, 45R303 ;						
Indirectly Affected (I) 284	124 0038					SELWYN	ON	K9J 6X5	SMITH-ENNISMORE PT LT 18 CON 7 SMITH PT 2 45R303; S/T						
									EXECUTION 10-0000573, IF ENFORCEABLE	; THE BANK OF NOVA SCOTIA	Retail Service Center				
Indirectly Affected (I) 284	124 0037					SELWYN	ON	K9J 6X5	SMI-ENN-LAK	Inst. No.PE212137	10 Wright Boulevard		Stratford	ON	N4Z 1H3
									PT LT 18 CON 7 SMITH PT 2 45R303; S/T EXECUTION 10-0000573, IF ENFORCEABLE						
Indirectly Affected (I) 284	124 0037					SELWYN	ON	К9Ј 6Х5	SMI-ENN-LAK	,					
									PT LT 18 CON 7 SMITH PT 1, 45R2128;						
Indirectly Affected (I) 284	124 0036					SELWYN	ON	K9J 6X5	SMITH-ENNISMORE PT LT 17 CON 7 SMITH; PT LT 18 CON 7						
									SMITH AS IN R526555; SMITH-						
Indirectly Affected (I) 284	124 0029				R. R. #3	Lakefield	ON	KOL 2HO	ENNISMORE						
									PT LT 17 CON 7 SMITH; PT LT 18 CON 7 SMITH AS IN R526555; SMITH-						
Indirectly Affected (I) 284	124 0029				R. R. # 3	Lakefield	ON	KOL 2HO	ENNISMORE						
									PT LT 16 CON 7 SMITH; PT LT 17 CON 7						
									SMITH AS IN R507437, AS IN R445473 EXCEPT PT 1, 45R6804 ;; TOWNSHIP OF	BANK OF MONTREAL Inst.					
Indirectly Affected (I) 284	124-0024					SELWYN	ON	K9J 6X5	SELWYN	No. PE329334	865 Harrington Court		Burlington	ON	L7N 3P3
									PT LT 16 CON 7 SMITH; PT LT 17 CON 7 SMITH AS IN R507437, AS IN R445473						
									EXCEPT PT 1, 45R6804 ;; TOWNSHIP OF	BANK OF MONTREAL Inst.					
Indirectly Affected (I) 284	124-0024					SELWYN	ON	K9J 6X5	SELWYN	No. PE329334	865 Harrington Court		Burlington	ON	L7N 3P3
										COMPUTERSHARE TRUST COMPANY OF CANADA C/O					
										FIRST NATIONAL FINANCIAL					
Ladina athu Affa at ad (I)	124 0422					CELVAN/AL	l _{ov}	KOL CVE	PT LT 16 CON 7(SMITH) P7 7 PL 45R9980;	GP CORPORATION Inst. No	100 UNIVERSITY AVENUE		T	ON	NATI ANG
Indirectly Affected (I) 284	124 0122					SELWYN	ON	K9J 6X5	TOWNSHIP OF SELWYN	PE334744	SUITE 700, NORTH TOWE	K	Toronto	ON	M5J 1V6
										THE BANK OF NOVA SCOTIA					
Indirectly Affected (I) 284	124 0121					SELWYN	ON	K9J 6X5	PT LT 16 CON 7 SMITH PT 5, 45R9980; SMITH-ENNISMORE	Inst. No. PE349157 (Lender Reference Number:3151733)	Service780 Clonsilla		Peterborough	ON	K9J 5Y3
indirectly Affected (i) 28	+24 0121					SLLVVIIV	ON	K9J 0A3	SWITT-ENVISIONE	Reference Number.3131733)	Avenue		reterborough	ON	K93 313
										THE BANK OF NOVA SCOTIA					
Indirectly Affected (I) 284	424 0121					SELWYN	ON	K9J 6X5	PT LT 16 CON 7 SMITH PT 5, 45R9980; SMITH-ENNISMORE	Inst. No. PE349157 (Lender Reference Number:3151733)	780 Clonsilla Avenue		Peterborough	ON	K9J 5Y3
man coary rarected (i) 25	1210121					SELVIII	011	ikss oxs	PT LT 16 CON 7 SMITH PT 3, 45R9980 ;	THE TORONTO-DOMINION	4720 Tahoe Boulevard		receiveredgii		1133 313
Indirectly Affected (I) 284	124 0018					SELWYN	ON	K9J 6X5	SMITH-ENNISMORE	BANK Inst. No. PE172509	5th Floor		Mississauga	ON	L4W 5P2
Indirectly Affected (I) 284	124 0019					SELWYN	ON	K9J 6X5	PT LT 16 CON 7 SMITH PT 2, 45R10252; SMITH-ENNISMORE	The Royal Bank of Canada Inst. No. LT118966	180 Wellington Street We 2nd Floor	est	Toronto	ON	K9J 6X5
									PT LT 16 CON 7 SMITH PT 2, 45R10252 ;	The Royal Bank of Canada	180 Wellington Street We	est			
Indirectly Affected (I) 284	124 0019					SELWYN	ON	K9J 6X5	SMITH-ENNISMORE PT LT 16 CON 7 SMITH AS IN R327805;	Inst. No. LT118966	2nd Floor		Toronto	ON	K9J 6X5
Indirectly Affected (I) 284	124 0021					SELWYN	ON	K9J 6X5	SMITH-ENNISMORE						
									PT LT 16 CON 7 SMITH AS IN R327805;						
Indirectly Affected (I) 284	124 0021					SELWYN	ON	K9J 6X5	SMITH-ENNISMORE	KAWARTHA CREDIT UNION					
									PT LT 16 CON 7 SMITH AS IN R357106;	LIMITED Inst. No. PE367029					
Indirectly Affected (I) 284	124-0022			,		SELWYN	ON	K9J 6X5	SMITH-ENNISMORE		14 Hunter Street East		Peterborough	ON	K9J 7B2
									PT LT 16 CON 7 SMITH AS IN R357106;	KAWARTHA CREDIT UNION LIMITED Inst. No. PE367029					
Indirectly Affected (I) 284	124-0022			<u> </u>		SELWYN	ON	к9Ј 6Х5	SMITH-ENNISMORE		14 Hunter Street East		Peterborough	ON	K9J 7B2
						CELLANA	011	1/01 0//5	PT LT 16 CON 7 SMITH AS IN R634976;	The Royal Bank of Canada	180 Wellington Street We	est	T	011	V01 0V5
In although the second tree leads	1340000		•		i	SELWYN	ION	K9J 6X5	SMITH-ENNISMORE	Inst. No. PE53372	2nd Floor	i i	LLOronto	ION	K9J 6X5
Indirectly Affected (I) 284	124 0006					SELVVIIV		1833 075	PT LT 16 CON 7 SMITH AS IN R634976;	The Royal Bank of Canada	180 Wellington Street We	est	Toronto		

Directly Affected (D) Indirectly Affected (I)	PIN	First Name	Last Name	Company Name	Address Line 1	Address Line 2	City	Province	Postal Code	Property Description	Mortgage, Lien/Lease/Encumbrances	Address Line 1	Address Line 2	City	Province	Postal Code
											BANK OF MONTREAL Inst.					
										PT LT 16 CON 7 SMITH PT 8, 45R6854;	No. PE331099	1154 CHEMONG ROAD,				
Indirectly Affected (I) 2	28424-0007					,	SELWYN	ON	K9J 6X5	SMITH-ENNISMORE		Unit C001,		Peterborough	ON	K9H 7J6
										PT LT 16 CON 7 SMITH PT 8, 45R6854;	BANK OF MONTREAL Inst.	1154 CHEMONG ROAD,				
Indirectly Affected (I) 2	28424-0007						SELWYN	ON	K9J 6X5	SMITH-ENNISMORE	No. PE331099	Unit C001,		Peterborough	ON	K9H 7J6
										PT LT 16 CON 7 SMITH PT 8, 45R6854;	BANK OF MONTREAL Inst.					
Indirectly Affected (I) 2	28424-0007						SELWYN	ON	К9Ј 6Х5	SMITH-ENNISMORE	No. PE181968	865 Harrington Court,		Burlington	ON	L7N 3P3
										PT LT 16 CON 7 SMITH PT 8, 45R6854;	BANK OF MONTREAL Inst.					
Indirectly Affected (I) 2	28424-0007					,	SELWYN	ON	K9J 6X5	SMITH-ENNISMORE	No. PE181968	865 Harrington Court,		Burlington	ON	L7N 3P3
										PT LT 16 CON 7 SMITH PT 7, 45R6854;	EQUITABLE BANK Inst. No	30 St. Clair Avenue West,				
Indirectly Affected (I) 2	28424 - 0010						SELWYN	ON	K9J 6X5	TOWNSHIP OF SELWYN	PE362922.	Suite 700		TORONTO	ON	M4V 3A1
										PT LT 16 CON 7 SMITH PT 6, 45R6854;	THE BANK OF NOVA SCOTIA	Retail Service Center				
Indirectly Affected (I) 2	28424-0011						SELWYN	ON	K9J 6X5	SMITH-ENNISMORE	Inst. No. PE192277	10 Wright Boulevard		Stratford	ON	N4Z 1H3
						_				PT LT 16 CON 7 SMITH PT 5, 45R6854;	ROYAL BANK OF CANADA	10 York Mills Road, 3rd				
Indirectly Affected (I) 2	28424-0012						SELWYN	ON	K9J 6X5	SMITH-ENNISMORE	Inst. No. PE321036	Floor		Toronto	ON	M2P 0A2
										PT LT 16 CON 7 SMITH PT 5, 45R6854 ;	ROYAL BANK OF CANADA	10 York Mills Road, 3rd				
Indirectly Affected (I) 2	28424-0012						SELWYN	ON	K9J 6X5	SMITH-ENNISMORE	Inst. No. PE321036	Floor		Toronto	ON	M2P 0A2
										PT LT 16 CON 7 SMITH PT 4, 45R6854 ;	NATIONAL BANK OF CANADA	2 County Court Blvd., Suite	2			
Indirectly Affected (I) 28	28424 0013					RR #4	SELWYN	ON	К9Ј 6Х5	SMITH-ENNISMORE	Inst. No. PE142845	100		Brampton	ON	L6W 3W8
											CANADIAN IMPERIAL BANK					
										PT LT 16 CON 7 SMITH; SMITH-	OF COMMERCE Inst. No.					
Indirectly Affected (I) 2	28424-0014						SELWYN	ON	K9J 6X5	ENNISMORE	R707011	871 Ward Street		Bridgenorth	ON	K9J 6X5
											CANADIAN IMPERIAL BANK					
										PT LT 16 CON 7 SMITH; SMITH-	OF COMMERCE Inst. No.					
Indirectly Affected (I) 2	28424-0014						SELWYN	ON	К9Ј 6Х5	ENNISMORE	R707011	871 Ward Street		Bridgenorth	ON	K9J 6X5
										PT LT 16 CON 7 SMITH PT 2, 45R6854;	THE TORONTO-DOMINION	4720 Tahoe Boulevard				
Indirectly Affected (I) 2	28424-0015						SELWYN	ON	К9Ј 6Х5	SMITH-ENNISMORE	BANK Inst. No. PE313883	5th Floor		Mississauga	ON	L4W 5P2
											CANADIAN IMPERIAL BANK					
										PT LT 16 CON 7 SMITH PT 1, 45R6854;	OF COMMERCE Inst. No.	PO Box 115 Commerce				
Indirectly Affected (I) 2	28424 0016						SELWYN	ON	к9Ј 6Х5	TOWNSHIP OF SELWYN	PE340570	Court Postal Stn		Toronto	ON	M5L 1E5
, , , , , , , , , , , , , , , , , , , ,											CANADIAN IMPERIAL BANK					
										PT LT 16 CON 7 SMITH PT 1, 45R6854;	OF COMMERCE Inst. No.	PO Box 115 Commerce				
Indirectly Affected (I) 2	28424 0016						SELWYN	ON	К9Ј 6Х5	TOWNSHIP OF SELWYN	PE340570	Court Postal Stn		Toronto	ON	M5L 1E5
								1	1.00 0.10	PT NW1/4 LT 15 CON 7 (SMITH), PT NE1/4	1	1	+	10.0	1	
										LT 15 CON 7 (SMITH), AS IN R623419,	CANADIAN IMPERIAL BANK					
										, , ,	OF COMMERCE. Inst. No.					
Indirectly Affected (I) 2	28425-0216					R.R. #4	PETERBOROUGH	ON	K9J 6X5	ENNISMORE-LAKEFIELD	PE4818	399 George Street North		Peterborough	ON	K9J 6Z6
mancetry / meeted (i)	20423 0210					11.11.11-4	TETERBOROGGI		103 0/3	PT NW1/4 LT 15 CON 7 (SMITH), PT NE1/4	1 1 1 1 1 1 1 1 1 1 1 1 1 1 1 1 1 1 1 1	333 deorge street Worth		reterborough	014	1833 020
										LT 15 CON 7 (SMITH), AS IN R623419,	CANADIAN IMPERIAL BANK					
										EXCEPT PT 1 PL 45R12702; SMITH-	OF COMMERCE Inst. No.					
Indirectly Affected (I) 2	28425-0216					R.R. #4	PETERBOROUGH	ON	K9J 6X5	ENNISMORE-LAKEFIELD	PE130215	871 Ward Street		Bridgenorth	ON	K9J 6X5
indirectly Affected (i)	20425-0210					K.K. #4	PETERBURUUGH	ON	K91 0V2		PE130213	671 Ward Street		bridgenorui	ON	K91 0V2
										PT NE 1/4 LT 13 CON 7 SMITH; PT W 1/2 LT 14 CON 7 SMITH AS IN R77801 &						
										l						
In discostly, Afficiated (1)	20425 0242						CELVADAN	ON	VOL CVE	R99858,EXCEPT PT 2, R170267 ; SMITH-						
Indirectly Affected (I) 2	28425 0210						SELWYN	ON	К9Ј 6Х5	ENNISMORE						
				END								1				

Filed: 2023-01-18 EB-2022-0156 Exhibit H Tab 1 Schedule 1 Page 1 of 4 Plus Attachments

INDIGENOUS¹ CONSULTATION

- Enbridge Gas is committed to creating processes that support meaningful
 engagement with potentially affected Indigenous groups (First Nations and Métis).
 Enbridge Gas works to build an understanding of project related interests, ensure
 regulatory requirements are met, mitigate or avoid project-related impacts on
 Indigenous interests including rights, and provide mutually beneficial opportunities
 where possible.
- 2. Pursuant to the OEB's Guidelines, Enbridge Gas provided the Ontario Ministry of Energy ("MOE") with a description of the Project to determine if there are any duty to consult requirements and, if so, if the MOE would delegate the procedural aspects of the duty to consult to Enbridge Gas. This correspondence, dated November 29, 2021, is set out in Attachment 1 to this Exhibit.
- 3. Enbridge Gas received a letter ("Delegation Letter") from the MOE on January 18, 2022, indicating that the MOE had delegated the procedural aspects of consultation to Enbridge Gas for the Project. The Delegation Letter identified 6 Indigenous communities to be consulted. A copy of the Delegation Letter is provided in Attachment 2 to this Exhibit.
- 4. This Indigenous Consultation Report ("ICR") was provided to the MOE on the date of this filing. The MOE will review Enbridge Gas's consultation with Indigenous groups potentially affected by the Project and provide its decision as to whether Enbridge Gas' consultation has been sufficient. Upon receipt of the MOE's decision regarding the sufficiency of Indigenous consultation on the Project,

¹ Enbridge Gas has used the terms "Aboriginal" and "Indigenous" interchangeably in its application. "Indigenous" has the meaning assigned by the definition "aboriginal peoples of Canada" in subsection 35(2) of the *Constitution Act, 1982*.

Filed: 2023-01-18 EB-2022-0156 Exhibit H Tab 1 Schedule 1 Page 2 of 4 Plus Attachments

Enbridge Gas will file it with the OEB. The sufficiency letter provided by the MOE will be included as Attachment 3 to this Exhibit.

Indigenous Engagement Program Objectives

- 5. The design of the Indigenous engagement program was based on adherence to the OEB's Guidelines and Enbridge Inc.'s company-wide *Indigenous Peoples Policy* ("Policy") (set out in Attachment 4 to this Exhibit). The Policy lays out key principles for establishing relationships with Indigenous groups, which include:
 - Recognizing the importance of the United Nations Declaration on the Rights of Indigenous Peoples (UNDRIP) in the context of existing Canadian law.
 - Recognizing the legal and constitutional rights possessed by Indigenous Peoples in Canada and the importance of the relationship between Indigenous Peoples and their traditional lands and resources.
 - Engaging early to achieve meaningful relationships with Indigenous groups by providing timely exchanges of information, understanding and addressing Indigenous project-specific concerns, and ensuring ongoing dialogue regarding its projects, their potential impacts and benefits.
 - Aligning Enbridge's interests with those of Indigenous communities through meaningful, direct Indigenous economic activity in projects corresponding to community capacity and project needs, where possible.
- The Indigenous engagement program for the Project recognizes the rights of Indigenous groups and assists Enbridge Gas in engaging in meaningful dialogue

Filed: 2023-01-18 EB-2022-0156 Exhibit H Tab 1 Schedule 1 Page 3 of 4 Plus Attachments

with potentially affected Indigenous groups to address any Project-related concerns and interests. It also assists Enbridge Gas in meeting the procedural aspects of consultation that may be required by the Crown and the OEB's Guidelines.

Overview of Indigenous Engagement Program Activities

7. Enbridge Gas conducts its Indigenous engagement generally through phone calls, in-person meetings, Project mail-outs, open houses and email communications. During these engagement activities, Enbridge Gas representatives will provide an overview of the Project, respond to questions and concerns, and address any interests or concerns expressed by Indigenous communities to appropriately mitigate any Project-related impacts. In order to accurately document Indigenous engagement activities and ensure follow-up, applicable supporting documents are tracked using a database. In addition, capacity funding is offered to assist Indigenous communities to meaningfully participate in engagement activities.

Ongoing Indigenous Engagement Activities

- 8. Enbridge Gas will continue to actively engage all identified Indigenous groups in meaningful ongoing dialogue concerning the Project and endeavor to meet with each Indigenous group, provided they are willing, for the purpose of exchanging information regarding the Project and to respond to inquiries in a timely manner. Enbridge Gas will hear and address concerns as is feasible and seek information on the exercise of, and potential impacts to, Aboriginal or treaty rights, traditional use in the Project area and how any potential Project-related impacts can be mitigated. Enbridge Gas also engages as appropriate with MOE to ensure they are kept apprised of rights assertions by communities.
- 9. Attachment 5 to this Exhibit contains a summary of Enbridge Gas's Indigenous

Filed: 2023-01-18
EB-2022-0156
Exhibit H
Tab 1
Schedule 1
Page 4 of 4
Plus Attachments

engagement activities for the Project. Attachment 6 to this Exhibit contains the ICR and associated attachments for the Project.

10. The information presented in Attachment 5 and Attachment 6 reflects Enbridge Gas's Indigenous engagement activities for the Project up to and including January 16, 2023; however, Enbridge Gas will continue to engage throughout the life of the Project to ensure any impacts on Aboriginal or treaty rights and interests are addressed, as appropriate. Filed: 2023-01-18, EB-2022-0156, Exhibit H, Tab 1, Schedule 1, Attachment 1, Page 1 of 6

November 29, 2021

VIA EMAIL – amy.gibson@ontario.ca

Ministry of Energy Amy Gibson Manager, Indigenous Energy Policy Unit 77 Grenville St. 6th Floor Toronto, ON M7A 1B3

Dear Ms. Gibson,

Re: Selwyn Community Expansion Project Summary (CONFIDENTIAL)

The Environmental Guidelines for the Location, Construction and Operation of Hydrocarbon Pipelines and Facilities in Ontario, 7th Edition, 2016 (the "Guidelines") issued by the Ontario Energy Board ("OEB") indicate that a project applicant shall provide the Ministry of Energy ("MOE") with a description of projects in the planning process, such that the MENDM can determine if there are any Duty to Consult requirements.

The purpose of this letter is to inform the MOE that Enbridge Gas Inc. ("Enbridge Gas") is planning to construct approximately 9 km of new natural gas pipelines to provide services to the community of Selwyn. Enbridge Gas's Selwyn Community Expansion Project (the "Project") will require the construction of new natural gas pipelines to:

- (i) transport natural gas supply from Bridgenorth east through the community of Selwyn toward Lakefield; and
- (ii) distribute natural gas volumes to residential, commercial, and industrial customers in Selwyn Township.

The proposed Project will be constructed within municipal boundaries where possible. The Project will require Enbridge Gas to file a leave to construct application with the OEB. Enbridge Gas is therefore contacting the MOE to determine whether the Project triggers any Duty to Consult and, if so, to acquire a list of Indigenous communities that have or may have constitutionally protected Aboriginal or Treaty rights that could be adversely impacted by the proposed Project.

Attachment 1 contains a confidential description of the Project's characteristics and its location for the MOE's review and to assist it with its determination as to whether it will

¹ Traversing properties owned by the Township of Selwyn and Peterborough County.

Filed: 2023-01-18, EB-2022-0156, Exhibit H, Tab 1, Schedule 1, Attachment 1, Page 2 of 6

delegate the procedural aspects of the Duty to Consult to Enbridge Gas. While work on the Project is still in its early stages, Enbridge Gas would be pleased to discuss the Project with you should you have any questions.

Regards,

Adam Stiers Manager, Regulatory Applications – Leave to Construct

- tying into the existing Enbridge Gas network on Eighth Line Smith just east of Selwyn Road in Bridgenorth; and
- running north-east for approximately 6.6 km on Eighth Line Smith to Buckhorn Road in Lakefield.

NPS 2 distribution pipelines will be installed within the community of Selwyn on various side streets connecting to Eighth Line Smith. Wherever possible these distribution pipelines will be located within existing road allowances. Subject to final design, the existing Enbridge Gas station located at the intersection Bridge Road and Ward Street in Bridgenorth may be rebuilt to support the additional load, if required.

Where possible, the Project will be located within existing road allowances. Permanent easement and temporary working space and laydown areas may be required, the latter of which is necessary to facilitate the movement and storage of equipment necessary for construction. Enbridge Gas will work with regulators and landowners to identify and secure appropriate working space and easements as required.

Preparation of an Environmental Report ("ER") for the Project has been initiated, in accordance with the OEB's Guidelines. The ER will examine the preliminary preferred route and determine, from an environmental and socio-economic perspective, the preferred route ("PR") for the Project. Engineering design is expected to be finalized during the permitting stage of the Project.

2.0 Authorizations and Approvals Required

An ER for the Project will be prepared in accordance with the OEB's Guidelines with support provided by consultant archaeologists, cultural heritage specialists, and environmental professionals. The ER will identify the potential authorizations required.

² Approximate start = LAT:44.39802; LON:-78.37315 Approximate end = LAT:44.41637; LON:-78.29494

Filed: 2023-01-18, EB-2022-0156, Exhibit H, Tab 1, Schedule 1, Attachment 1, Page 4 of 6

Enbridge Gas's preliminary work on the Project has identified the following potential required authorizations/approvals:

Federal Authorizations/Approvals:

Department of Fisheries and Oceans Canada

Provincial Authorizations/Approvals:

- Ontario Energy Board
- Infrastructure Ontario
- Ministry of Heritage, Sports, Tourism and Culture Industries
- Ministry of Environment, Conservation and Parks
- Ministry of Energy
- Ministry of Natural Resources and Forestry
- Hydro One
- Ministry of Economic Development, Employment and Infrastructure
- Otonabee Region Conservation Authority

Municipal Authorizations/Approvals:

- Peterborough County
- Township of Selwyn

Other authorizations, notifications, permits and/or approvals may be required in addition to those identified above.

3.0 Project Activities

Planning activities for the Project commenced in 2021 and will continue until the commencement of construction as early as Q4 2022. Pursuant to the Guidelines, an ER will be prepared, and geotechnical and archaeological studies will be completed. The design process involves the selection of a specific running line location, appropriate materials, the selection of valves/fittings and location(s) for trenchless drilling activities. Information obtained from the geotechnical analysis, subsurface utility engineering and soil sampling is typically used to inform pipeline design.

Engineered drawings will be produced with the final design and issued to local municipalities and other regulators for approval. Once all approvals are obtained, final engineered drawings will be prepared for construction.

All facilities will be installed using Enbridge Gas's standard construction practices which may include grading the site, digging a trench, installing the welded pipeline in the trench, testing the pipeline, and restoring the area to its original condition. Normal depth of ground cover over the pipeline will be 1.2 m. However, the pipeline may be installed at a greater depth to provide additional protection in areas where it crosses underneath existing infrastructure and other sensitive environmental and/or socio-economic features.

Filed: 2023-01-18, EB-2022-0156, Exhibit H, Tab 1, Schedule 1, Attachment 1, Page 5 of 6

Regulatory Applications:
Adam Stiers

adam.stiers@enbridge.com

Office: (519) 436-4558 Cell: (519) 350-5196

Community & Indigenous Engagement:

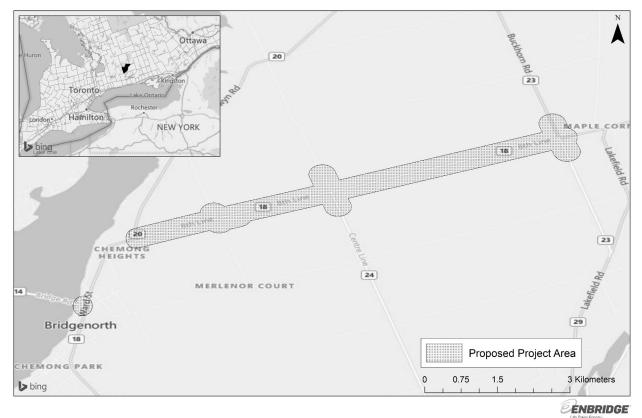
Melanie Book

Melanie.Book@enbridge.com

Office: (613) 748-6814 Cell: (613) 355-6561

Figure 1: Project Area

Township of Selwyn (Eigth Line)



Filed: 2023-01-18, EB-2022-0156, Exhibit H, Tab 1, Schedule 1, Attachment 2, Page 1 of 7

Ministry of Energy

Ministère de l'Énergie

Energy Networks & Indigenous Policy Branch Direction Générale des Réseaux Énergétiques et des Politiques Autochthones



Indigenous Energy Policy

77 Grenville Street, 6th Floor Toronto, ON M7A 2C1 Tel: 416-325-6810 Politique É nergétique Autochtone

77, rue Grenville, 6° étage Toronto, ON M7A 2C1 Tél. 416-325-6810

January 18, 2021

VIA EMAIL

Adam Stiers and Melanie Book Enbridge Gas Incorporated P. O. Box 2001 50 Keil Drive North Chatham, ON N7M 5M1

Re: Selwyn Community Expansion Project

Dear Adam Stiers and Melanie Book:

Thank you for your letter of November 29, 2021 notifying the Ministry of Energy (Energy) of Enbridge Gas Incorporated's (Enbridge) intention to apply to the Ontario Energy Board (OEB) for Leave to Construct for the Selwyn Community Expansion Project (the Project).

I understand that Enbridge is proposing to construct approximately 9 km of natural gas pipelines to provide services to Selwyn, and will include transporting natural gas supply from Bridgenorth east through Selwyn toward Lakefield, and distributing natural gas volumes to residential commercial and industrial customers in Selwyn Township.

On behalf of the Government of Ontario (the Crown), Energy has reviewed the information provided by Enbridge with respect to the Project and assessed it against the Crown's current understanding of the interests and rights of Aboriginal communities who hold or claim Aboriginal or treaty rights protected under Section 35 of Canada's *Constitution Act 1982* in the area. In doing so, Energy has determined that the Project may have the potential to affect such communities.

The Crown has a constitutional duty to consult and, where appropriate, accommodate communities when the Crown contemplates conduct that might adversely impact established or asserted Aboriginal or treaty rights. These consultations are in addition to consultation imposed by statute.

While the legal responsibility to meet the duty to consult lies with the Crown, the Crown

may delegate the day-to-day, procedural aspects of consultation to project proponents. Such a delegation by the Crown to proponents is routine practice for Energy.

I am writing to advise you that on behalf of the Crown, Energy is delegating the procedural aspects of consultation in respect of the Project to Enbridge (the Proponent) through this letter. Energy expects that the Proponent will undertake the procedural aspects of consultation with respect to any regulated requirements for the proposed Project. The Crown will fulfill the substantive aspects of consultation and retain oversight over all aspects of the process for fulfilling the Crown's duty.

Please see the appendix for information on the roles and responsibilities of both the Crown and the Proponent.

Based on the Crown's assessment of First Nation and Métis community rights and potential project impacts, the following communities should be consulted on the basis that they have or may have constitutionally protected Aboriginal or treaty rights that may be adversely affected by the Project.

Community	Mailing Address
Alderville First Nation*	P.O. Box 46
	Roseneath ON K0K 2X0
	T: (905) 352-2011 F: (905) 352-3242
Curve Lake First Nation*	General Delivery
	Curve Lake ON K0L 1R0
	T: (705) 657-8045, ext. 209 F: (705) 657-8708
Hiawatha First Nation*	123 Paudash Street, R.R. #2
	Keene ON K0L 2G0
	T: (705) 295-4421 F: N/A
Huron Wendat Nation**	255, place Chef Michel Laveau
	Wendake QC G0A 4V0
	T: (418) 843-3767 F: (418) 842-1108
Kawartha Nishnawbe	No mailing address, telephone, or fax information available.
	nodin.webb@hotmail.com;
	samgharvey@live.com;
	giiwednang@hotmail.com;
	kawarthanishnawbecouncil@outlook.com
Mississaugas of Scugog Island*	22521 Island Road
	Port Perry ON L9L 1B6
	T: (905) 985-3337 F: N/A

Notes:

^{*} It is standard practice to copy Karry Sandy McKenzie, Williams Treaties First Nations Process Coordinator, on correspondence to the identified Williams Treaties First Nations identified above (inquiries@williamstreatiesfirstnations.ca).

^{**} Interests are specific to archeological resources. If, as the project progresses, it is determined that there will be no impacts to archaeological resources, Enbridge should contact the Manager of

Filed: 2023-01-18, EB-2022-0156, Exhibit H, Tab 1, Schedule 1, Attachment 2, Page 3 of 7

Community	Mailing Address
Indigenous Energy Policy at the Not be required.	linistry of Energy, as further consultation with this community may

This rights-based consultation list is based on information that is subject to change. Consultation is ongoing throughout the duration of the Project, including project development and design, consultation, approvals, construction, operation and decommissioning. First Nation and Métis communities may make new rights assertions at any time, and further project related developments can occur that may require additional First Nation and/or Métis communities to be notified and/or consulted.

If you become aware of potential rights impacts on communities that are not listed above at any stage of the Project, please bring this to the attention of Energy with any supporting information regarding the claim at your earliest convenience.

<u>Acknowledgement</u>

By accepting this letter, the Proponent acknowledges this Crown delegation and the procedural consultation responsibilities enumerated in the appendix. If you have any questions about this request, you may contact Rosalind Ashe by calling (437) 239-6154, or by email at: rosalind.ashe@ontario.ca.

I trust that this information provides clarity and direction regarding the respective roles of the Crown and Enbridge Gas Incorporated. If you have any questions about this letter or require any additional information, please contact me directly.

Sincerely,

(for) Amy Gibson

Manager, Indigenous Energy Policy

c: Ontario Pipeline Coordinating Committee (OPCC)

APPENDIX: PROCEDURAL CONSULTATION Roles and Responsibilities Delegated to the Proponent

On behalf of the Crown, please be advised that your responsibilities as Proponent for this Project include:

- providing notice and information about the Project to communities, with sufficient detail and at a stage in the process that allows the communities to prepare their views on the Project and, if appropriate, for changes to be made to the Project. This can include:
 - accurate, complete and plain language information including a detailed description of the nature and scope of the Project and translations into Aboriginal languages where appropriate;
 - o maps of the Project location and any other affected area(s);
 - information about the potential negative effects of the Project on the environment, including their severity, geographic scope and likely duration. This can include, but is not limited to, effects on ecologically sensitive areas, water bodies, wetlands, forests or the habitat of species at risk and habitat corridors;
 - a description of other provincial or federal approvals that may be required for the Project to proceed;
 - o whether the Project is on privately owned or Crown controlled land;
 - any information the Proponent may have on the potential effects of the Project, including particularly any likely adverse impacts on established or asserted Aboriginal or treaty rights;
 - a written request asking the community to provide in writing or through a face-to-face meeting:
 - any information available to them that should be considered when preparing the Project documentation;
 - any information the community may have about any potential adverse impacts on their Aboriginal or treaty rights; and
 - any suggested measures for avoiding, minimizing or mitigating potential adverse impacts;
 - information about how information provided by the community as part of the consultation process will be collected, stored, used, and shared for their approval;
 - identification of any mechanisms that will be applied to avoid, minimize or mitigate potential adverse impacts;
 - identification of a requested timeline for response from the community and the anticipated timeline for meeting Project milestones following each notification;
 - an indication of the Proponent's availability to discuss the process and provide further information about the Project;
 - the Proponent's contact information; and
 - o any additional information that might be helpful to the community.
- following up, as necessary, with communities to ensure they received Project notices and information and are aware of the opportunity to comment, raise

- questions or concerns and identify potential adverse impacts on their established or asserted rights;
- gathering information about how the Project may adversely affect Aboriginal or treaty rights;
- bearing the reasonable costs associated with the procedural aspects of consultation (paying for meeting costs, making technical support available, etc.) and considering reasonable requests by communities for capacity funding to assist in participating in the consultation process;
- considering and responding to comments and concerns raised by communities and answering questions about the Project and its potential impacts on Aboriginal or treaty rights;
- as appropriate, discussing and implementing changes to the Project in response
 to concerns raised by communities. This could include modifying the Project to
 avoid or minimize an impact on an Aboriginal or treaty right (e.g. altering the
 season when construction will occur to avoid interference with mating or
 migratory patterns of wildlife); and
- informing communities about how their concerns were taken into consideration and whether the Project proposal was altered in response. It is considered a best practice to provide the community with a copy of the consultation record as part of this step for verification.

If you are unclear about the nature of a concern raised by a community, you should seek clarification and further details from the community, provide opportunities to listen to community concerns and discuss options, and clarify any issues that fall outside the scope of the consultation process. These steps should be taken to ensure that the consultation process is meaningful and that concerns are heard and, where possible, addressed.

You can also seek guidance from the Crown at any time. It is recommended that you contact the Crown if you are unsure about how to deal with a concern raised by a community, particularly if the concern relates to a potential adverse impact on established or asserted Aboriginal or treaty rights.

The consultation process must maintain sufficient flexibility to respond to new information, and we request that you make all reasonable efforts to build positive relationships with all communities potentially affected by the Project. If a community is unresponsive to efforts to notify and consult, you should nonetheless make attempts to update the community on the progress of the Project, the environmental assessment (if applicable) and other regulatory approvals.

If you reach a business arrangement with a community that may affect or relate to the Crown's duty to consult, we ask that that Crown be advised of those aspects of such an arrangement that may relate to or affect the Crown's consultation obligations, and that the community itself be apprised of the Proponent's intent to so-apprise the Crown. Whether or not any such business arrangements may be reached with any community, the Crown expects the Proponent to fulfill all of its delegated procedural consultation responsibilities to the satisfaction of the Crown.

If the Crown considers that there are outstanding issues related to consultation, the Crown may directly undertake additional consultation with communities, which could result in delays to the Project. The Crown reserves the right to provide further instructions or add communities throughout the consultation process.

Roles and responsibilities assumed directly by the Crown

The role of the Crown in fulfilling any duty to consult and accommodate in relation to this Project includes:

- identifying for the Proponent, and updating as appropriate, the communities to consult for the purposes of fulfillment of the Crown duty;
- carrying out, from time to time, any necessary assessment of the extent of consultation or, where appropriate, accommodation, required for the project to proceed;
- supervising the aspects of the consultation process delegated to the Proponent;
- determining, in the course of Project approvals, whether the consultation of communities was sufficient;
- determining, in the course of Project approvals, whether accommodation of communities, if required, is appropriate and sufficient.

Consultation Record

It is important to ensure that all consultation activities undertaken with communities are fully documented. This includes all attempts to notify or consult the community, all interactions with and feedback from the community, and all efforts to respond to community concerns. A complete consultation record is required in order to assess whether Aboriginal consultation and any necessary accommodation is sufficient. The consultation record should include, but not be limited to, the following:

- a list of the identified communities that were contacted;
- evidence that notices and Project information were distributed to, and received by, the communities (via courier slips, follow up phone calls, etc.). Where a community has been non-responsive to multiple efforts to contact the community, a record of such multiple attempts and the responses or lack thereof.
- a written summary of consultations with communities and appended documentation such as copies of notices, any meeting summaries or notes including where the meeting took place and who attended, and any other correspondence (e.g., letters and electronic communications sent and received, dates and records of all phone calls);
- responses and information provided by communities during the consultation process. This includes information on Aboriginal or treaty rights, traditional lands, claims, or cultural heritage features and information on potential adverse impacts on such Aboriginal or treaty rights and measures for avoiding, minimizing or mitigating potential adverse impacts to those rights; and

- a summary of the rights/concerns, and potential adverse impacts on Aboriginal or treaty rights or on sites of cultural significance (e.g. burial grounds, archaeological sites), identified by communities; how comments or concerns were considered or addressed; and any changes to the Project as a result of consultation, such as:
 - changing the Project scope or design;
 - changing the timing of proposed activities;
 - minimizing or altering the site footprint or location of the proposed activity;
 - avoiding impacts to the Aboriginal interest;
 - o environmental monitoring; and
 - o other mitigation strategies.

As part of its oversight role, the Crown may, at any time during the consultation and approvals stage of the Project, request records from the Proponent relating to consultations with communities. Any records provided to the Crown will be subject to the *Freedom of Information and Protection of Privacy Act*, however, may be exempted from disclosure under section 15.1 (Relations with Aboriginal communities) of the Act. Additionally, please note that the information provided to the Crown may also be subject to disclosure where required under any other applicable laws.

The contents of what will make up the consultation record should be shared at the onset with the communities consulted with and their permission should be obtained. It is considered a best practice to share the record with the community prior to finalizing it to ensure it is a robust and accurate record of the consultation process.

Filed: 2023-01-18 EB-2022-0156 Exhibit H Tab 1 Schedule 1 Attachment 3 Page 1 of 1

SUFFICIENCY LETTER

1. The sufficiency letter provided by the MOE for the Project will be filed with the OEB once it has been received by Enbridge Gas.

Enbridge Inc. Indigenous Peoples Policy



Enbridge Indigenous Peoples Policy

Enbridge recognizes the diversity of Indigenous Peoples who live where we work and operate. We understand that the history of Indigenous Peoples in both Canada and the United States has had destructive impacts on the social and economic wellbeing of Indigenous Peoples. Enbridge recognizes the importance of reconciliation between Indigenous communities and broader society. Positive relationships with Indigenous Peoples, based on mutual respect and focused on achieving common goals, will create constructive outcomes for Indigenous communities and for Enbridge.

Enbridge commits to pursuing sustainable relationships with Indigenous Nations and groups in proximity to where Enbridge conducts business. To achieve this, Enbridge will govern itself by the following principles:

- We recognize the legal and constitutional rights
 possessed by Indigenous Peoples in Canada and
 in the U.S., and the importance of the relationship
 between Indigenous Peoples and their traditional
 lands and resources. We commit to working with
 Indigenous communities in a manner that recognizes
 and respects those legal and constitutional rights
 and the traditional lands and resources to which they
 apply, and we commit to ensuring that our projects
 and operations are carried out in an environmentally
 responsible manner.
- We recognize the importance of the United Nations
 Declaration on the Rights of Indigenous Peoples
 (UNDRIP) within the context of existing Canadian and
 U.S. law and the commitments that governments in
 both countries have made to protecting the rights of
 Indigenous Peoples.

- We engage in forthright and sincere consultation with Indigenous Peoples about Enbridge's projects and operations through processes that seek to achieve early and meaningful engagement so their input can help define our projects that may occur on lands traditionally used by Indigenous Peoples.
- We commit to working with Indigenous Peoples
 to achieve benefits for them resulting from
 Enbridge's projects and operations, including
 opportunities in training and education, employment,
 procurement, business development, and
 community development.
- We foster understanding of the history and culture of Indigenous Peoples among Enbridge's employees and contractors, in order to create better relationships between Enbridge and Indigenous communities.

This commitment is a shared responsibility involving Enbridge and its affiliates, employees and contractors, and we will conduct business in a manner that reflects the above principles. Enbridge will provide ongoing leadership and resources to ensure the effective implementation of the above principles, including the development of implementation strategies and specific action plans.

Enbridge commits to periodically reviewing this policy to ensure it remains relevant and meets changing expectations.



INDIGENOUS CONSULTATION REPORT: SUMMARY TABLE

As of January 16, 2023

Alderville First Na		U)
Aluei ville Fil St Na	HOII (AFI	
Was project information provided to the community?	⊠ Yes □ No	 A detailed description of the nature and initial scope of the Project. This included a list of other provincial or federal approvals that may be required for the Project to proceed. Maps of the Project location. Letter containing information on the Virtual Open House. Stage 1 Archaeological Assessment (AA) Ecological Land Classification Memorandum Environmental Report, providing information about the potential effects of the Project on the Environment. Enbridge Gas requested community feedback, including any suggestions or proposals on mitigating, avoiding or accommodating any potential impacts the Project may have on Aboriginal or treaty rights. Capacity funding has been offered to support activities such as timely technical reviews of documents, participation in field work associated with the proposed Project, and to engage in meaningful consultation.
Was the		Enbridge Gas and an AFN representative have exchanged
community		emails and had a telephone call regarding the Project.
responsive/did	⊠ Yes	
you have direct contact with the community?	□ No	
Did the community members or representatives have any questions or concerns?	□ Yes ⊠ No	AFN has not raised any questions or concerns regarding the Project. An AFN representative indicated that, due to the fact that they are not signatories to Treaty 20, AFN would not be providing comment.

Filed: 2023-01-18, EB-2022-0156, Exhibit H, Tab 1, Schedule 1, Attachment 5, Page 2 of 10

Does the community have any outstanding concerns?	□ Yes ⊠ No	As of January 16, 2023, AFN has not identified any outstanding concerns regarding the Project. Enbridge Gas will continue to engage with the community in relation to the Project.
Beausoleil First N	ation (BF	,
Was project information provided to the community?	⊠ Yes □ No	 A detailed description of the nature and initial scope of the Project. This included a list of other provincial or federal approvals that may be required for the Project to proceed. Maps of the Project location. Letter containing information on the Virtual Open House. Stage 1 AA Ecological Land Classification Memorandum Environmental Report, providing information about the potential effects of the Project on the Environment. Enbridge Gas requested community feedback, including any suggestions or proposals on mitigating, avoiding or accommodating any potential impacts the Project may have on Aboriginal or treaty rights. Capacity funding has been offered to support activities such as timely technical reviews of documents, participation in field work associated with the proposed Project, and to engage in meaningful consultation.
Was the community responsive/did you have direct contact with the community?	⊠ Yes □ No	Enbridge Gas and a BFN representative have exchanged emails and telephone calls regarding the Project.
Did the community members or representatives have any questions or concerns?	□ Yes ⊠ No	BFN has not raised any questions or concerns regarding the Project.
Does the community have any outstanding concerns?	□ Yes ⊠ No	As of January 16, 2023, BFN has not identified any outstanding concerns regarding the Project. Enbridge Gas will continue to engage with the community in relation to the Project.

	orgina Isl	and First Nation (CGIFN)
Was project		Enbridge Gas has provided CGIFN with the following
information	□ No	information:
provided to the community?	□ No	 A detailed description of the nature and initial scope of the Project. This included a list of other provincial or federal approvals that may be required for the Project to proceed. Maps of the Project location. Letter containing information on the Virtual Open House. Stage 1 AA Ecological Land Classification Memorandum Environmental Report, providing information about the potential effects of the Project on the Environment. Enbridge Gas requested community feedback, including any suggestions or proposals on mitigating, avoiding or accommodating any potential impacts the Project may have on Aboriginal or treaty rights. Capacity funding has been offered to support activities such as timely technical reviews of documents, participation in field work associated with the proposed Project, and to engage in meaningful consultation.
Was the	⊠ Yes	Enbridge Gas and a CGIFN representative have exchanged
community	□ No	emails regarding the Project.
responsive/did		
you have direct		
contact with the		
community?		
Did the	□ Yes	CGIFN has not raised any questions or concerns regarding the
community	⊠ No	Project.
members or		
representatives		
have any		
questions or		
concerns?		
Does the	□ Yes	As of January 16, 2023, CGIFN has not identified any
community have	⊠ No	outstanding concerns regarding the Project. Enbridge Gas will
any outstanding		continue to engage with the community in relation to the
concerns?		Project.
Chippewas of Ran	na Firet N	Nation (CREN)
Was project	⊠ Yes	Enbridge Gas has provided CRFN with the following
information	□ No	information:
1		

Filed: 2023-01-18, EB-2022-0156, Exhibit H, Tab 1, Schedule 1, Attachment 5, Page 4 of 10

provided to the community?		 A detailed description of the nature and initial scope of the Project. This included a list of other provincial or federal approvals that may be required for the Project to proceed. Maps of the Project location. Letter containing information on the Virtual Open House. Stage 1 AA Ecological Land Classification Memorandum Environmental Report, providing information about the potential effects of the Project on the Environment. Enbridge Gas requested community feedback, including any suggestions or proposals on mitigating, avoiding or
		accommodating any potential impacts the Project may have on Aboriginal or treaty rights.
		Capacity funding has been offered to support activities such as timely technical reviews of documents, participation in field work associated with the proposed Project, and to engage in meaningful consultation.
Was the community responsive/did you have direct contact with the community?	⊠ Yes □ No	Enbridge Gas and a CRFN representative have exchanged emails regarding the Project.
Did the community members or representatives have any questions or concerns?	□ Yes ⊠ No	CRFN has not raised any questions or concerns regarding the Project.
Does the community have any outstanding concerns?	□ Yes ⊠ No	As of January 16, 2023, CRFN has not identified any outstanding concerns regarding the Project. Enbridge Gas will continue to engage with the community in relation to the Project.
Curve Lake First N	1	
Was project information provided to the community?	⊠ Yes □ No	 Enbridge Gas has provided CLFN with the following information: A detailed description of the nature and initial scope of the Project. This included a list of other provincial or

	1	T
		federal approvals that may be required for the Project to proceed. • Maps of the Project location. • Letter containing information on the Virtual Open House. • Stage 1 AA • Ecological Land Classification Memorandum • Environmental Report, providing information about the potential effects of the Project on the Environment. Enbridge Gas requested community feedback, including any suggestions or proposals on mitigating, avoiding or accommodating any potential impacts the Project may have on Aboriginal or treaty rights. Capacity funding has been offered to support activities such as
		timely technical reviews of documents, participation in field work associated with the proposed Project, and to engage in meaningful consultation.
Was the	⊠ Yes	Enbridge Gas and CLFN representatives have had multiple
community	□ No	exchanges regarding the Project, including via email, phone
responsive/did		conversations and in person meetings.
you have direct		goring and an porcon modaling.
contact with the		
community?		
Did the	⊠ Yes	CLFN representatives have provided a number of comments
community		and asked questions regarding the Project.
members or	□ No	and defice queenene regarding the riverse
representatives		CLFN provided an initial round of comments regarding the
have any		Project addressing: impacts to drinking water; endangerment of
questions or		fish and wild game; impacts to Aboriginal heritage and cultural
concerns?		values; impacts to endangered species; impacts to lands and
30110011131		savannas; and possible Indigenous burial or archaeological
		sites in the proposed Project area.
		CLFN's comments on the ER included discussion of: appropriate language use; the opportunity for natural gas service in the community; land acknowledgements and consultation and engagement; potential impacts on cultural keystone species, including impacts of noise on Osprey; potential impacts on harvesting rights, including baitfish harvesting; incorporation of the CLFN worldview with respect to plants; watercourse delineation; protection of wetlands; protection of culturally sensitive features; site restoration and planting; potential impacts to amphibians, including bullfrogs and green frogs; and monitoring plans.
		In the CLFN Technical Field Memorandum, specific reference was made to: potential impacts on walleye, which could infringe

Filed: 2023-01-18, EB-2022-0156, Exhibit H, Tab 1, Schedule 1, Attachment 5, Page 6 of 10

		the right to fish; the Miller Creek crossing; and wetland protection.
		In the CLFN comments addressing the Ecological Land Classification memorandum, the CLFN representative referenced: reference material to support an understanding of potential impacts on rights; Michi Saagig involvement in the creation of the environmental protection plan; cultural keystone species protection, including the protection of turtles; and the significance of wetlands.
		Enbridge Gas provided detailed responses to CLFN's initial comments, comments on the ER and Technical Field Memorandum. Enbridge is currently preparing responses to CLFN's comments on the Ecological Land Classification memorandum. These responses included: explanation and clarification of project plans and technical material; explanation of mitigation measures to address stated concerns; monitoring plans; and a discussion of opportunities for further involvement of CLFN.
		See Exhibit H, Tab 1, Schedule 1, Attachment 6, Line Item Attachments 5.27 and 5.48 for copies of CLFN's comments and Enbridge Gas' responses to those comments.
Does the	☐ Yes	Enbridge Gas is currently preparing responses to CLFN's
community have	⊠ No	comments on the ELC memorandum. Enbridge Gas will
any outstanding		continue to engage with the community in relation to the
concerns?		Project.
Historia Fired No.	4: (! !54	N
Hiawatha First Na	1	
Was project information provided to the community?	⊠ Yes □ No	 Enbridge Gas has provided HFN with the following information: A detailed description of the nature and initial scope of the Project. This included a list of other provincial or federal approvals that may be required for the Project to proceed. Maps of the Project location. Letter containing information on the Virtual Open House. Stage 1 AA
		 Ecological Land Classification Memorandum Environmental Report, providing information about the potential effects of the Project on the Environment.
		Enbridge Gas requested community feedback, including any suggestions or proposals on mitigating, avoiding or accommodating any potential impacts the Project may have on Aboriginal or treaty rights.

Was the community responsive/did you have direct contact with the community?	⊠ Yes □ No	Capacity funding has been offered to support activities such as timely technical reviews of documents, participation in field work associated with the proposed Project, and to engage in meaningful consultation. Enbridge Gas and HFN representatives have had multiple exchanges regarding the Project.
Did the community members or representatives have any questions or concerns? Does the community have any outstanding concerns?	☑ Yes☐ No☑ Yes☐ No	An HFN representative advised Enbridge Gas that the consultants representing CLFN would also now be representing HFN and that any environmental document reviews and comments for the Project provided by CLFN representatives could be considered as representative of HFN's feedback. Please see the summary of consultation with CLFN above for a description of the comments that have been provided. Enbridge is currently preparing responses to CLFN's comments on the ELC memorandum. Enbridge Gas will continue to engage with the community in relation to the Project.
Huron-Wendat Na Was project	tion (HW ⊠ Yes	N) Enbridge Gas has provided HWN with the following information:
information provided to the community?	□ No	 A detailed description of the nature and initial scope of the Project. This included a list of other provincial or federal approvals that may be required for the Project to proceed. Maps of the Project location. Letter containing information on the Virtual Open House. Stage 1 AA Ecological Land Classification Memorandum Environmental Report, providing information about the potential effects of the Project on the Environment. Enbridge Gas requested community feedback, including any suggestions or proposals on mitigating, avoiding or accommodating any potential impacts the Project may have on Aboriginal or treaty rights. Capacity funding has been offered to support activities such as timely technical reviews of documents, participation in field work associated with the proposed Project, and to engage in meaningful consultation.
Was the community		Enbridge Gas and an HFN representative have exchanged emails regarding the Project.

Filed: 2023-01-18, EB-2022-0156, Exhibit H, Tab 1, Schedule 1, Attachment 5, Page 8 of 10

responsive/did you have direct		
contact with the community?		
Did the	□ Yes	HWN has not raised any questions or concerns regarding the
community	⊠ No	Project.
members or		
representatives		
have any		
questions or		
concerns?		
Does the	☐ Yes	As of January 16, 2023, HWN has not identified any
community have	⊠ No	outstanding concerns regarding the Project. Enbridge Gas will
any outstanding concerns?		continue to engage with the community in relation to the
concerns?		Project.
Kawartha Nishnav	vbe First	Nation (KNFN)
Was project	⊠ Yes	Enbridge Gas has provided KNFN with the following
information	□ No	information:
provided to the		 A detailed description of the nature and initial scope of
community?		the Project. This included a list of other provincial or
		federal approvals that may be required for the Project to proceed.
		Maps of the Project location.
		Letter containing information on the Virtual Open
		House.
		Stage 1 AA
		Ecological Land Classification Memorandum
		Environmental Report, providing information about the
		potential effects of the Project on the Environment.
		Enbridge Gas requested community feedback, including any
		suggestions or proposals on mitigating, avoiding or
		accommodating any potential impacts the Project may have on
		Aboriginal or treaty rights.
		Capacity funding has been offered to support activities such as
		timely technical reviews of documents, participation in field
		work associated with the proposed Project, and to engage in
\Mag 4!		meaningful consultation.
Was the	☐ Yes	As of January 16, 2022, KNFN has not responded to any
community responsive/did	⊠ No	Enbridge Gas emails regarding the Project.
you have direct		
contact with the		
community?		

Filed: 2023-01-18, EB-2022-0156, Exhibit H, Tab 1, Schedule 1, Attachment 5, Page 9 of 10

Did the community members or representatives have any questions or concerns? Does the community have any outstanding concerns?	☐ Yes ☑ No ☐ Yes ☑ No	KNFN has not raised any questions or concerns regarding the Project. As of January 16, 2023, KNFN has not identified any outstanding concerns regarding the Project. Enbridge Gas will continue to engage with the community in relation to the Project.
Was project information provided to the community?	⊠ Yes □ No	 Enbridge Gas has provided KNFN with the following information: A detailed description of the nature and initial scope of the Project. This included a list of other provincial or federal approvals that may be required for the Project to proceed. Maps of the Project location. Letter containing information on the Virtual Open House. Stage 1 AA Ecological Land Classification Memorandum Environmental Report, providing information about the potential effects of the Project on the Environment. Enbridge Gas requested community feedback, including any suggestions or proposals on mitigating, avoiding or accommodating any potential impacts the Project may have on Aboriginal or treaty rights. Capacity funding has been offered to support activities such as timely technical reviews of documents, participation in field work associated with the proposed Project, and to engage in
Was the community responsive/did you have direct contact with the community?	⊠ Yes □ No	meaningful consultation. Enbridge Gas and MSIFN representatives have exchanged emails and had a telephone conversation regarding the Project
Did the community members or	⊠ Yes □ No	MSIFN provided comments on the Project ER and the Stage 1 Archaelogical Assessment.

Filed: 2023-01-18, EB-2022-0156, Exhibit H, Tab 1, Schedule 1, Attachment 5, Page 10 of 10

representatives have any questions or concerns?		MSIFN commented or asked questions on the following: the need for emissions reduction; water crossings and potential impacts on fish and fish habitat; the desire to be updated on Project status; potential for contaminants to travel along the pipeline route; potential for intermittent watercourses; the protection of black ash; the importance of unevaluated wetlands; significant wildlife habitat, including reptile and amphibian habitat; impact of ground level ozone; consideration of Indigenous cultural heritage landscapes; efficacy of exclusion fencing for reptiles and amphibians; the need for updates on EPP; and the review of subsequent archaeological assessments.
		Enbridge Gas provided a detailed written response to MSIFN's comments and questions which included: explanations of emission reduction strategies; plans for further field surveys; explanation of mitigation measures to address concerns; and opportunities for further involvement of MSIFN. See Exhibit H, Tab 1, Schedule 1, Attachment 6, Line Item Attachments 9.26 and 9.39 for copies of MSIFN's comments
Dogg the		and Enbridge Gas' response to those comments.
Does the community have	☐ Yes	As of January 16, 2023, MSIFN has not identified any outstanding concerns regarding the Project. Enbridge Gas will
any outstanding concerns?	⊠ No	continue to engage with the community in relation to the Project.
any outstanding	⊠ No	continue to engage with the community in relation to the

Filed: 2023-01-18, EB-2022-0156, Exhibit H, Tab 1, Schedule 1, Attachment 6, Page 1 of 127

Enbridge Gas Inc. Indigenous Engagement Log

Log updated as of January 16, 2023

Alderville First Nation (AFN)

Line Item	Date	Method	Summary of Enbridge Gas Inc. ("Enbridge Gas") Engagement Activity	Summary of Community's Engagement Activity	Issues or Concerns raised and how addressed by Enbridge Gas and any substantive Attachments
1.0	December 13, 2021	Email	An Enbridge Gas representative emailed the AFN representative providing a Selwyn Community Expansion Project ("Project") overview and notification letter. The Enbridge Gas representative requested feedback or shared knowledge by January 14, 2022 and invited AFN to submit a capacity funding request. Please see attached line item 1.0.		See attached line item 1.0.
1.1	December 14, 2022	Email		An AFN representative emailed the Enbridge Gas representative advising them they did not see a map of the area where the Project would be located. AFN advised that the AFN were not party to Treaty 20 territory.	
1.2	December 15, 2022	Email	An Enbridge Gas representative emailed the AFN representative to provide a map of the Project area		
1.3	February 7, 2022	Email	An Enbridge Gas representative emailed the AFN representative, providing a reminder for the Project virtual open house. The Enbridge Gas representative also provided website links to the open house and accompanying questionnaire and advised the virtual open house was available from February 3 to February 22, 2022.		
1.4	April 4, 2022	Email	An Enbridge Gas representative emailed the AFN representative the Project Environmental Report (ER) for review and comment. The Enbridge Gas representative advised they would like to have comments returned by May 22, 2022.		
1.5	April 4, 2022	Email		An AFN representative emailed the Enbridge Gas representative advising that the Project is in Treaty 20 territory and given AFN are not signatories to Treaty 20, AFN would not be commenting.	
1.6	April 6, 2022	Email	An Enbridge Gas representative emailed the AFN representative the draft stage 1 archaeology assessment (AA) for review and comment. The Enbridge Gas representative	J	

Line Item	Date	Method	Summary of Enbridge Gas Inc. ("Enbridge Gas") Engagement Activity	Summary of Community's Engagement Activity	Issues or Concerns raised and how addressed by Enbridge Gas and any substantive Attachments
			advised they would like to have comments returned by May 16, 2022.		
1.7	April 7, 2022	Email	Tetarried by May 16, 2022.	An AFN representative emailed the Enbridge Gas representative stating the Project was in Treaty 20 and those communities within Treaty 20 would respond if there was an issue.	
1.8	April 25, 2022	Email	An Enbridge Gas representative emailed the AFN representative following up on the Project ER to ensure there were no questions or concerns.		
1.9	April 25, 2022	Phone Call		AFN responded via phone to the Enbridge Gas representative call that due to the fact they are not signatories to treaty 20 they would not provide comment.	
1.10	April 28, 2022	Phone call	An Enbridge Gas representative had a meeting via telephone with the AFN representative regarding the Project to confirm that AFN was not interested in consultation on the Project.		
1.11	April 28, 2022	Email	An Enbridge Gas representative emailed the AFN representative to follow up on the phone call. The Enbridge Gas representative wanted to confirm what was explained during the phone call regarding not being in Treaty 20 and therefore engagement not being required. The Enbridge Gas representative stated that email communications and documentation would still be sent if it was acceptable.		
1.12	May 2, 2022	Email	An Enbridge Gas representative emailed the AFN representative providing a reminder of the upcoming date for submitting comments on the stage 1 AA for the Project. The Enbridge Gas representative offered to provide capacity funding to AFN.		
1.13	July 19, 2022	Email	An Enbridge Gas representative emailed the AFN representative providing information regarding Project fieldwork pertaining to the Project. The Enbridge Gas representative included the proposed work schedules for the fieldwork and asked AFN to contact Enbridge Gas if AFN was interested in participating on any of the dates.		
1.14	August 9, 2022	Email	An Enbridge Gas representative emailed the AFN representative advising there would be some additional work required regarding		

Line Item	Date	Method	Summary of Enbridge Gas Inc. ("Enbridge Gas") Engagement Activity	Summary of Community's Engagement Activity	Issues or Concerns raised and how addressed by Enbridge Gas and any substantive Attachments
			ecological land classification (ELC) and providing an update on locations of black ash for some ongoing Enbridge projects. The Enbridge Gas representative asked if AFN was interested in participating and to respond to the email for further information.		
1.15	August 9, 2022	Email		An AFN representative responded to the Enbridge Gas representative regarding the upcoming work and advised that AFN would not have anyone available to attend and suggested that CLFN or HFN would have someone in attendance.	
1.16	August 9, 2022	Email	An Enbridge Gas representative emailed the AFN representative confirming receipt of AFN's response.		
1.17	September 29, 2022	Email	An Enbridge Gas representative emailed the AFN representative advising that Enbridge Gas was hoping to commence the stage 2 AA for the Project the third week of October. The Enbridge Gas representative asked if AFN was interested.		
1.18	October 13, 2022	Email	An Enbridge Gas representative emailed the AFN representative to advise that the proposed archaeology work has been scheduled for October 24th, 2022 and inquired if they would like to participate.		
1.19	November 3, 2022	Email	An Enbridge Gas representative emailed the AFN representative to advise that the stage 2 AA is tentatively scheduled for November 10, 2022 and inquired if they would be able to participate. The Enbridge Gas representative offered to provide capacity funding to support the engagement and to answer any questions.		
1.20	November 8, 2022	Email	An Enbridge Gas representative emailed the AFN representative to provide the ELC memo for the Project. The Enbridge Gas representative offered to provide capacity funding to support the engagement and to answer any questions.		
Beausol	eil First Nation (BFN)				
2.0	December 13, 2021	Email	An Enbridge Gas representative emailed the BFN representative providing a Project overview and notification letter. The Enbridge Gas representative requested feedback or shared knowledge by January 14, 2022 and invited BFN to submit a capacity funding request. The Enbridge Gas		See attached line item 2.0.

Line Item	Date	Method	Summary of Enbridge Gas Inc. ("Enbridge Gas") Engagement Activity	Summary of Community's Engagement Activity	Issues or Concerns raised and how addressed by Enbridge Gas and any substantive Attachments
			representative also provided a map of the Project area. Please see attached line item 2.0.		
2.1	January 24, 2022	Email	An Enbridge Gas representative emailed the BFN representative regarding the Project. The Enbridge Gas representative asked if BFN had any interests, comments, or questions regarding the Project and attached the Project notification letter for reference.		
2.2	February 7, 2022	Email	An Enbridge Gas representative emailed the BFN representative to provide a reminder for the Project virtual open house. The Enbridge Gas representative also provided website links to the open house and accompanying questionnaire and advised the virtual open house was available from February 3 to February 22, 2022.		
2.3	April 4, 2022	Email	An Enbridge Gas representative emailed the BFN representative the Project ER for review and comment. The Enbridge Gas representative advised they would like to have comments returned by May 22, 2022.		
2.4	April 6, 2022	Email	An Enbridge Gas representative emailed the BFN representative the Project's draft stage 1 AA for review and comment. The Enbridge Gas representative advised they would like to have comments returned by May 16, 2022.		
2.5	April 25, 2022	Email	An Enbridge Representative emailed the BFN representative following up on the Project ER to ensure there were no comments or concerns.		
2.6	April 28, 2028	Phone Call	An Enbridge Gas representative spoke to the BFN representative to confirm current contact information and inquire about interest in engagement and previous communications sent.	A BFN representative responded in the call with the Enbridge Gas representative that there were no concerns now but asked that communications continue to be sent. The AFN representative indicated that, should there be questions or concerns, BFN would contact Enbridge Gas.	
2.7	April 28, 2022	Email	The Enbridge Gas representative emailed BFN to confirm what was said on the call.	J	
2.8	April 28, 2022	Email	An Enbridge Gas representative emailed the BFN representative confirming the proper contact information.		

Line Item	Date	Method	Summary of Enbridge Gas Inc. ("Enbridge Gas") Engagement Activity	Summary of Community's Engagement Activity	Issues or Concerns raised and how addressed by Enbridge Gas and any substantive Attachments
2.9	April 28, 2022	Email		The BFN representative emailed the Enbridge Gas representative and provided the proper contact info for representatives at BFN.	
2.10	April 28, 2022	Email	An Enbridge Gas representative emailed the BFN representative to confirm that BFN will continue to receive communications on projects and if BFN has any questions or concerns regarding the Project, BFN representatives would contact Enbridge Gas.		
2.11	April 29, 2022	Email	An Enbridge Gas representative emailed the BFN representative to confirm the email was correct and to ensure the email from April 28, 2022 was received		
2.12	April 29, 2022	Email		A BFN representative emailed the Enbridge Gas representative confirming the April 28, 2022 email was received, providing an email contact for another BFN representative and advising to follow up with the Chief to confirm correct email.	
2.13	May 2, 2022	Email	An Enbridge Gas representative emailed the BFN representative providing a reminder of the upcoming date for submitting comments on the stage 1 AA for the Project. The Enbridge Gas representative offered to provide capacity funding to BFN		
2.14	July 19, 2022	Email	An Enbridge Gas representative emailed the BFN representative providing information regarding Project fieldwork. The Enbridge Gas representative included the proposed work schedules for the fieldwork and asked BFN to contact Enbridge Gas if BFN was interested in participating on any of the dates.		
2.15	August 9, 2022	Email	An Enbridge Gas representative emailed the BFN representative advising there would be some additional work required regarding ELC and providing an update on locations of black ash for some ongoing Enbridge projects. The Enbridge Gas representative asked if BFN was interested in participating and to respond to the email for further information.		
2.16	September 29, 2022	Email	An Enbridge Gas representative emailed the BFN representative advising that Enbridge Gas was hoping to commence the stage 2 AA for the Project the third week of		

Line Item	Date	Method	Summary of Enbridge Gas Inc. ("Enbridge Gas") Engagement Activity	Summary of Community's Engagement Activity	Issues or Concerns raised and how addressed by Enbridge Gas and any substantive Attachments
			October. The Enbridge Gas representative		
			asked if BFN was interested in participating.		
2.17	October 13, 2022	Email	An Enbridge Gas representative emailed the BFN representative to advise that the proposed archaeology work had been scheduled for October 24th, 2022 and inquired if they would like to participate.		
2.18	November 3, 2022	Email	An Enbridge Gas representative emailed the BFN representative to advise that the stage 2 AA is tentatively scheduled for November 10, 2022 and inquired if they would be able to participate. The Enbridge Gas representative offered to provide capacity funding to support the engagement and to answer any questions.		
2.19	November 8, 2022	Email	An Enbridge Gas representative emailed the BFN representative to provide the ELC memo for the Project. The Enbridge Gas representative offered to provide capacity funding to support the engagement and to answer any questions.		
Chippew	vas of Georgina Island (CG	GIFN)	and any queen	l	
3.0	December 13, 2021	Email	An Enbridge Gas representative emailed the CGIFN representative providing a Project overview and notification letter. The Enbridge Gas representative requested feedback or shared knowledge by January 14, 2022 and invited CGIFN to submit a capacity funding request. The Enbridge Gas representative also provided a map of the Project area. Please see attached line item 3.0.		See attached line item 3.0
3.1	January 24, 2022	Email	An Enbridge Gas representative emailed the CGIFN representative regarding the Project. The Enbridge Gas representative asked if CGIFN had any interests, comments or questions regarding the Project and attached the Project notification letter for reference.		
3.2	February 7, 2022	Email	An Enbridge Gas representative emailed the CGIFN representative to provide a reminder for the Project virtual open house. The Enbridge Gas representative also provided website links to the open house and accompanying questionnaire and advised the virtual open house was available from February 3 to February 22, 2022.		
3.3	April 4, 2022	Email	An Enbridge Gas representative emailed the CGIFN representative the Project ER for review and comment. The Enbridge Gas representative advised they would like to have comments returned by May 22, 2022.		

Line Item	Date	Method	Summary of Enbridge Gas Inc. ("Enbridge Gas") Engagement Activity	Summary of Community's Engagement Activity	Issues or Concerns raised and how addressed by Enbridge Gas and any substantive Attachments
3.4	April 6 [,] 2022	Email	An Enbridge Gas representative emailed the CGIFN representative the Project's draft stage 1 AA for review and comment. The Enbridge Gas representative advised they would like to have comments returned by May 16, 2022.		
3.5	April 11, 2022	Email	An Enbridge Gas representative emailed the CGIFN representative to confirm proper contact email going forward.		
3.6	April 11, 2022	Email		A CGIFN representative emailed the Enbridge Gas representative to confirm that moving forward they would be the contact.	
3.7	April 25, 2022	Email	An Enbridge Representative emailed the CGIFN representative following up on the Project ER to ensure there were no comments or concerns		
3.8	April 29, 2022	Phone call	An Enbridge Gas representative called and left a voicemail with the CGIFN representative to confirm the CGIFN representative had received all pertinent Project information and that CGIFN had the opportunity to comment and provide feedback.		
3.10	April 29, 2022	Email		A CGIFN representative emailed the Enbridge Gas representative to request a follow-up. The CGIFN representative also asked the Enbridge Gas representative to resend the Project's ER and draft stage 1 AA.	
3.9	April 29, 2022	Email	An Enbridge Gas representative emailed the CGIFN representative following up on the earlier voicemail. Additionally, the Enbridge Gas representative wanted to follow up and provided the links to the Project ER and draft stage 1 AA.	and draft stage 1 AA.	
3.11	May 2, 2022	Email	An Enbridge Gas representative emailed the CGIFN representative providing a reminder of the upcoming date for submitting comments on the stage 1 AA for the Project. The Enbridge Gas representative offered to provide capacity funding to CGIFN.		
3.12	July 19, 2022	Email	An Enbridge Gas representative emailed the CGIFN representative providing information regarding Project fieldwork. The Enbridge Gas representatives included the proposed work schedules for the fieldwork and asked BFN to contact Enbridge Gas if BFN was		

Line Item	Date	Method	Summary of Enbridge Gas Inc. ("Enbridge Gas") Engagement Activity	Summary of Community's Engagement Activity	Issues or Concerns raised and how addressed by Enbridge Gas and any substantive Attachments
			interested in participating on any of the dates.		
3.13	August 9, 2022	Email	An Enbridge Gas representative emailed the CGIFN representative advising there would be some additional work required regarding ELC and providing an update on locations of black ash for some ongoing Enbridge projects. The Enbridge Gas representative asked if CGIFN was interested in participating and to respond to the email for further information.		
3.14	September29, 2022	Email	An Enbridge Gas representative emailed the CGIFN representative advising that Enbridge Gas was hoping to commence stage 2 AA for the Project the third week of October. The Enbridge Gas representative asked if CGIFN was interested so that Enbridge Gas could provide further information.		
3.15	October 13, 2022	Email	An Enbridge Gas representative emailed the CGIFN representative to advise that the proposed archaeology work has been scheduled for October 24th, 2022 and inquired if they would like to participate.		
3.16	October 17, 2022	Email	inquired in they would like to participate.	A CGIFN representative emailed the Enbridge Gas representative to confirm receipt of email and that they would not be able to participate.	
3.17	October 17, 2022	Email	An Enbridge Gas representative emailed the CGIFN representative to confirm receipt of the email and that they would provide information as it becomes available.		
3.18	November 3, 2022	Email	An Enbridge Gas representative emailed the CGIFN representative to advise that the stage 2 AA is tentatively scheduled for November 10, 2022 and inquired if they would be able to participate. The Enbridge Gas representative offered to provide capacity funding to support the engagement and to answer any questions.		
3.19	November 3, 2022	Email		A CGIFN representative emailed the Enbridge Gas representative attaching another CGIFN contact that should receive the November 3, 2022 email.	
3.20	November 4, 2022	Email	An Enbridge Gas representative emailed the CGIFN representative to confirm that the identified contact had already been sent the information and that the information had		

Line Item	Date	Method	Summary of Enbridge Gas Inc. ("Enbridge Gas") Engagement Activity	Summary of Community's Engagement Activity	Issues or Concerns raised and how addressed by Enbridge Gas and any substantive Attachments
			been resent to ensure that they had received it.		
3.21	November 8, 2022	Email	An Enbridge Gas representative emailed the CGIFN representative to provide the ELC memo for the Project. The Enbridge Gas representative offered to provide capacity funding to support the engagement and to answer any questions.		
Chippew	as of Rama First Nation (CRFN)	<u> </u>		
4.0	December 13, 2021	Email	An Enbridge Gas representative emailed the CRFN representative providing a Project overview and notification letter. The Enbridge Gas representative requested feedback or shared knowledge by January 14, 2022 and invited CRFN to submit a capacity funding request. The Enbridge Gas representative also provided a map of the Project area. Please see attached line item 4.0.		See attached line item 4.0.
4.1	January 24, 2022	Email	An Enbridge Gas representative emailed the CRFN regarding the Project. The Enbridge Gas representative asked if CRFN had any interests, comments, or questions regarding the Project and attached the Project notification letter for reference.		
4.2	February 4, 2022	Emails		A CRFN representative emailed the Enbridge Gas representative advising that CRFN had no comments or questions regarding the Project notification.	
4.3	February 4, 2022	Email	An Enbridge Gas representative emailed the CRFN representative confirming receipt of the email.	notineation.	
4.4	February 7, 2022	Email	An Enbridge Gas representative emailed the CRFN representative to provide a reminder for the Project virtual open house. The Enbridge Gas representative also provided website links to the open house and accompanying questionnaire and advised the virtual open house was available from February 3 to February 22, 2022.		
4.5	April 4, 2022	Email	An Enbridge Gas representative emailed the CRFN representative the Project ER for review and comment. The Enbridge Gas representative advised they would like to have comments returned by May 22, 2022.		
4.6	April 6, 2022	Email	An Enbridge Gas representative emailed the CRFN representative the Project's draft stage 1 AA for review and comment. The Enbridge Gas representative advised they		

Line Item	Date	Method	Summary of Enbridge Gas Inc. ("Enbridge Gas") Engagement Activity	Summary of Community's Engagement Activity	Issues or Concerns raised and how addressed by Enbridge Gas and any substantive Attachments
			would like to have comments returned by		
4.7	April 25, 2022	Email	May 16, 2022. An Enbridge Gas representative followed up with the CRFN regarding the Project ER to ensure there were no comments or concerns.		
4.8	April 29, 2022	Phone call	An Enbridge Gas representative called and left a voicemail with the CRFN representative to confirm that the CRFN representative had received all pertinent Project information and that CRFN had the opportunity to comment and provide feedback.		
4.9	April 29, 2022	Email	An Enbridge Gas representative emailed the CRFN representative following up on the earlier voicemail. Additionally, the Enbridge Gas representative wanted to follow up on the Project ER and Draft stage 1 AA.		
4.10	May 2, 2022	Email	An Enbridge Gas representative emailed the CRFN representative providing a reminder of the upcoming date for submitting comments on the stage 1 AA for the Project. The Enbridge Gas representative offered to provide capacity funding to CRFN.		
4.11	July 19, 2022	Email	An Enbridge Gas representative emailed the CRFN representative to provide information regarding Project fieldwork. The Enbridge Gas representative included the proposed work schedules for the fieldwork and asked CRFN to contact Enbridge Gas if CRFN was interested in participating on any of the dates.		
4.12	August 9, 2022	Email	An Enbridge Gas representative emailed the CRFN representative advising there would be some additional work required regarding ELC and providing an update on locations of black ash for some ongoing Enbridge projects. The Enbridge Gas representative asked if CRFN was interested in participating and to respond to the email for further information.		
4.13	September 29, 2022	Email	An Enbridge Gas representative emailed the CRFN representative advising that Enbridge Gas was hoping to commence stage 2 AA for the Project the third week of October. The Enbridge Gas representative asked if CRFN was interested so that Enbridge Gas could provide further information.		
4.14	October 7, 2022	Email		A CRFN representative emailed the Enbridge Gas representative advising that CRFN was interested in reading the report	

Line Item	Date	Method	Summary of Enbridge Gas Inc. ("Enbridge Gas") Engagement Activity	Summary of Community's Engagement Activity	Issues or Concerns raised and how addressed by Enbridge Gas and any substantive Attachments
				before it was submitted but stated that CRFN would defer to the Mississaugas in the area.	
4.15	October 7, 2022	Email	An Enbridge Gas representative emailed the CRFN representative confirming receipt of the email and advising Enbridge Gas would provide CRFN with the report prior to it being sent in.	Wississaugus in the area.	
4.16	October 13, 2022	Email	An Enbridge Gas representative emailed the CRFN representative to advise that the proposed archaeology work had been scheduled for October 24th, 2022 and inquired if they would like to participate.		
4.17	November 3, 2022	Email	An Enbridge Gas representative emailed the CRFN representative to advise that the stage 2 AA is tentatively scheduled for November 10, 2022 and inquired if they would be able to participate. The Enbridge Gas representative offered to provide capacity funding to support the engagement and to answer any questions.		
4.18	November 8, 2022	Email	An Enbridge Gas representative emailed the CRFN representative to provide the ELC memo for the Project. The Enbridge Gas representative offered to provide capacity funding to support the engagement and to answer any questions.		
4.19	November 8, 2022	Email	, ,	A CRFN representative emailed the Enbridge Gas representative to advise that they are unable to send a repersentative to monitor the work being completed and appreciated the invitiation to participate. The CRFN representative confirmed that they will receive a report prior to its submission.	
4.20	November 9, 2022	Email	An Enbridge Gas representative emailed the CRFN representative confirming receipt of the CRFN email and that Enbridge Gas will send the report to CRFN for review and comment.		
4.21	November 22, 2022	Email		A CRFN representative emailed the Enbridge Gas representative to confirm receipt of email and to confirm that they have no comments at this time.	

Line Item	Date	Method	Summary of Enbridge Gas Inc. ("Enbridge Gas") Engagement Activity	Summary of Community's Engagement Activity	Issues or Concerns raised and how addressed by Enbridge Gas and any substantive Attachments
4.22	November 24, 2022	Email	An Enbridge Gas representative emailed the CRFN representative to confirm receipt of the CRFN email and that any new		
Curve La	ake First Nation (CLFN)		information would be provided.		
5.0	December 2, 2021	Phone call	An Enbridge Gas representatives had a meeting with CLFN representatives regarding the Natural Gas Expansion Program. Topics of discussion included ongoing Enbridge Gas Projects. The Enbridge Gas representative advised Enbridge Gas would provide a notification letter for the Project in December 2021. The Enbridge Gas representative also advised the stage 1 AA desktop review was ongoing and the CLFN representatives would receive a draft report when completed.		
5.1	December 9, 2021	Email	An Enbridge Gas representative emailed the CLFN representative providing the meeting minutes from their December 2, 2021, meeting		
5.2	December 13, 2021	Email	An Enbridge Gas representative emailed the CLFN representative providing a Project overview and notification letter. The Enbridge Gas representative requested feedback or shared knowledge by January 14, 2022 and invited CLFN to submit a capacity funding request. The Enbridge Gas representative also provided a map of the Project area. Please see attached line item 5.2.		See attached line item 5.2
5.3	January 6, 2022	Letter		A CLFN representative emailed the Enbridge Gas representative, providing a letter to Enbridge Gas representative regarding the proposed Project. The letter addressed concerns that CLFN had about: drinking water; fish and wildlife; Aboriginal heritage and cultural values; endangered species; and archaeology. See attached line item 5.3.	See attached line item 5.3
5.4	January 20, 2022	Email	An Enbridge Gas representative emailed the CLFN representative providing a letter in response to the CLFN representative's initial inquiry letter of January 6, 2022. The letter included a general summary of the Project, potential impacts, and mitigations. Please see attached line item 5.4.	33.	See attached line item 5.4.

Line Item	Date	Method	Summary of Enbridge Gas Inc. ("Enbridge Gas") Engagement Activity	Summary of Community's Engagement Activity	Issues or Concerns raised and how addressed by Enbridge Gas and any substantive Attachments
5.5	January 24, 2022	Email	An Enbridge Gas representative emailed the CLFN representative to provide the Project's notice of study commencement and virtual open house letter.		
5.6	February 7, 2022	Email	An Enbridge Gas representative emailed the CLFN representative to provide a reminder for the Project virtual open house. The Enbridge Gas representative also provided website links to the open house accompanying questionnaire and advised the virtual open house was available from February 3 to February 22, 2022.		
5.7	February 8, 2022	Meeting	An Enbridge Gas representative and CLFN representatives had a meeting to discuss various ongoing Enbridge Gas Projects.		
5.8	February 9, 2022	Email	An Enbridge Gas representative emailed the CLFN representative providing the meeting minutes from their February 8, 2022 meeting.		
5.9	February 13, 2022	Email		A CLFN representative emailed the Enbridge Gas representative providing filing fees for their engagement.	
5.10	February 14, 2022	Email	An Enbridge Gas representative emailed CLFN representative confirming filing fee invoices. The Enbridge Gas representative advised payment would occur within the week.		
5.11	February 22, 2022	Email	An Enbridge Gas representative responded to the CLFN representative confirming that Enbridge has paid the filling fees for the various ongoing Enbridge Gas Projects.		
5.12	February 22, 2022	Phone Call	An Enbridge Gas representative had a phone conversation with the CLFN representative providing an update regarding Enbridge Gas Projects.		
5.13	March 21, 2022	Email	An Enbridge Gas representative emailed the CLFN business partner representative requesting CLFN business partner representative's availability to review comments and responses for the Project. An Enbridge Gas representative advised they were available for an in-person meeting if that was acceptable.		
5.14	April 4, 2022	Email	An Enbridge Gas representative emailed the CLFN representative the Project ER and for review and comment. The Enbridge Gas representative advised they would like to have comments returned by May 22, 2022.		
5.15	April 6, 2022	Email	An Enbridge Gas representative emailed the CLFN representative the Project's draft stage 1 AA for review and comment. The Enbridge		

Line Item	Date	Method	Summary of Enbridge Gas Inc. ("Enbridge Gas") Engagement Activity	Summary of Community's Engagement Activity	Issues or Concerns raised and how addressed by Enbridge Gas and any substantive Attachments
			Gas representative advised they would like to have comments returned by May 16, 2022.		
5.16	April 7, 2022	Meeting	An Enbridge Gas representative met with CLFN representatives in person to discuss TLU on the Project	A CLFN representative expressed in the meeting that CLFN would be interested in completing a TLU pertaining to the Project and scheduled the TLU for June 7-16 th , 2022	
5.17	April 8, 2022	Email	An Enbridge Gas representative emailed the CLFN representatives a note of appreciation for the in-person meeting that they attended and upcoming TLU for the Project.		
5.18	April 8, 2022	Email		A CLFN representative emailed the Enbridge Gas representative and provided dates for TLU held in calendar.	
5.19	April 25, 2022	Email	An Enbridge Gas representative emailed the CLFN representative following up on the Project ER to ensure there were no comments or concerns.		
5.20	April 27, 2022	Email	An Enbridge Gas representative emailed the CLFN representative following up on a proposal for TLU scheduled in June.		
5.21	April 28, 2022	Phone call	An Enbridge Gas representative spoke to the CLFN representative regarding the upcoming TLU and details around TLU.		
5.22	April 29, 2022	Email	An Enbridge Gas representative emailed the CLFN representative on April 29, 2022, following up on the phone call they had the day prior. The Enbridge Gas representative wanted to confirm the anticipated dates for the TLU, confirming a HFN representative would also be included within the TLU process, and other various details regarding the TLU.		
5.23	May 2, 2022	Email	An Enbridge Gas representative emailed the CLFN representative to provide a reminder of the upcoming date for submitting comments on the stage 1 AA for the Project. The Enbridge Gas representative offered to provide capacity funding.		
5.24	May 3, 2022	Email	,	A CLFN representative responded to the Enbridge Gas representative confirming that details regarding the TLU can be confirmed when specific plans have been made.	

Line Item	Date	Method	Summary of Enbridge Gas Inc. ("Enbridge Gas") Engagement Activity	Summary of Community's Engagement Activity	Issues or Concerns raised and how addressed by Enbridge Gas and any substantive Attachments
5.25	May 3, 2022	Email	An Enbridge Gas representative emailed the CLFN representative confirming receipt of the email.		
5.26	May 10, 2022	Meeting	An Enbridge Gas representative and CLFN representatives had a meeting to discuss various ongoing Enbridge Gas Projects.		
5.27	May 12, 2022	Email		A CLFN representative emailed the Enbridge Gas representative providing Enbridge with questions and feedback on the Project ER. Please see attached line item 5.27.	See attached line item 5.27.
5.28	May 26, 2022	Email	An Enbridge Gas representative emailed the CLFN representative confirming receipt of the comments on the Project ER and indicating that Enbridge Gas would provide responses as soon as possible.		
5.29	May 27, 2022	Email	An Enbridge Gas representative emailed the CLFN representative asking if CLFN could confirm the maps included in the email are acceptable for the TLU for the Project. Additionally, the Enbridge Gas representative indicated that the maps would be sent to the CLFN representative to have for the Open house.		
5.30	May 27, 2022	Email		A CLFN representative emailed Enbridge Gas representative confirming that the maps were acceptable. The CLFN representative wanted to confirm a prior set had shown the Enbridge Gas features and indicated that CLFN would like those to be included in these Project maps.	
5.31	June 3, 2022	Email		A CLFN representative emailed the Enbridge Gas representative inquiring about billing information regarding the Project	
5.32	June 24, 2022	Email	An Enbridge Gas representative emailed the CLFN representative providing them with Enbridge's TLU notes related to the Project. Additionally, the Enbridge Gas' representative wanted to confirm the questions asked during the TLU open house to ensure accuracy.		
5.33	July 13, 2022	Email		A CLFN representative emailed the Enbridge Gas representative inquiring	

Line Item	Date	Method	Summary of Enbridge Gas Inc. ("Enbridge Gas") Engagement Activity	Summary of Community's Engagement Activity	Issues or Concerns raised and how addressed by Enbridge Gas and any substantive Attachments
				about billing information regarding the Project	
5.34	July 14, 2022	Email	An Enbridge Gas representative emailed the CLFN representative providing the updated billing information requested.		
5.35	July 18, 2022	Email		A CLFN representative emailed the Enbridge Gas representative providing invoices for the Project.	
5.36	July 19, 2022	Email	An Enbridge Gas representative emailed the CLFN representative confirming receipt of the email on July 18, 2022.		
5.37	July 19, 2022	Email	An Enbridge Gas representative emailed the CLFN representative providing information regarding Project fieldwork. The Enbridge Gas representative included the proposed work schedules for the fieldwork and asked CLFN to contact Enbridge Gas if CLFN was interested in participating on any of the dates.		
5.38	July 20, 2022	Email		A CLFN representative responded to the Enbridge Gas representative advising that the CLFN business partner would be happy to participate if timing works out. Additionally, CLFN offered to participate in stage 2 AA when dates are further confirmed.	
5.39	July 20, 2022	Email	An Enbridge Gas representative responded to the CLFN representative confirming that as soon as dates were scheduled, they would communicate those to CLFN.		
5.40	August 9, 2022	Email	An Enbridge Gas representative emailed the CLFN representative advising there would be some additional work required regarding ELC and providing an update on locations of black ash for some ongoing Enbridge projects. The Enbridge Gas representative asked if CLFN was interested in participating and to respond to the email for further information.		
5.41	August 9, 2022	Email		A CLFN representative responded to Enbridge Gas representative advising them they would need additional information and that CLFN would need to check with their business partner to see if they have time to participate.	

Line Item	Date	Method	Summary of Enbridge Gas Inc. ("Enbridge Gas") Engagement Activity	Summary of Community's Engagement Activity	Issues or Concerns raised and how addressed by Enbridge Gas and any substantive Attachments
5.42	August 15, 2022	Email	An Enbridge Gas representative emailed the CLFN representative providing the CLFN business partner with the additional information required for the work.		
5.43	August 15, 2022	Email	·	A CLFN representative responded to the Enbridge Gas representative advising that they would not be able to attend and would like an opportunity in the future.	
5.44	August 20, 2022	Email		A CLFN representative emailed the Enbridge Gas representative providing them with the Technical Field Memorandums from the TLU that they participated in.	
5.45	August 24, 2022	Email	An Enbridge Gas representative emailed the CLFN representative confirming receipt of the Technical Field Memorandum.		
5.46	August 24, 2022	Email	An Enbridge Gas representative emailed the CLFN representative Enbridge Gas' responses to CLFN's comment on theProject ER. Please see attached line item 5.48.		See attached line item 5.48.
5.47	August 25, 2022	Email		A CLFN representative emailed the Enbridge Gas representative providing an overview for the inperson TLU review meeting.	
5.48	August 30, 2022	Email	An Enbridge Gas representative emailed the CLFN representative inquiring if CLFN would require a signed document related to privacy for the report to be shared with the Enbridge Gas business partners.		
5.49	August 31, 2022	Email	An Enbridge Gas representative emailed the CLFN representative to confirm if it was acceptable to share TLU with the consultants.		
5.50	August 31, 2022	Email		A CLFN representative emailed the Enbridge Gas representative confirming that it was okay to share the TLU.	
5.51	September 1, 2022	Email	An Enbridge Gas representative emailed the CLFN representative to confirm receipt of the CLFN's August 31 email.		
5.52	September 2, 2022	In person Meeting	Enbridge Gas representatives, Enbridge Gas business partner representatives, a HFN representative, CLFN representatives, and CLFN Business representatives met to review the TLU. The CLFN/HFN		

Line Item	Date	Method	Summary of Enbridge Gas Inc. ("Enbridge Gas") Engagement Activity	Summary of Community's Engagement Activity	Issues or Concerns raised and how addressed by Enbridge Gas and any substantive Attachments
			representative led the discussion regarding TLU. CLFN and HFN representatives provided comments and feedback about the TLU and the Project.		
5.53	September 6, 2022	Email	An Enbridge Gas representative emailed the CLFN representative providing the attendees list from the September 2, 2022, meeting. Additionally, the Enbridge Gas representative wanted to set up a follow up meeting with other Enbridge Gas representatives to ensure Enbridge Gas incorporated the required mitigation measures into the EPP.		
5.54	September 7, 2022	Email		A CLFN representative emailed the Enbridge Gas representative, copying the CLFN business partner representative and asking the business partner representative to advise when they would be available for a meeting.	
5.55	September 14, 2022			The CLFN business partner representative emailed the Enbridge Gas representative providing available dates for a follow up meeting.	
5.56	September 15, 2022	Email	An Enbridge Gas representative emailed the CLFN Business partner representative regarding the available dates and format of the meeting.	. 0	
5.57	September 15, 2022	Email	g	The CLFN Business partner representative emailed the Enbridge Gas representative to confirm receipt of prior email and to confirm logistics for the meeting.	
5.58	September 15, 2022	Email	An Enbridge Gas representative emailed the CLFN Business partner representative to confirm the length of the meeting.		
5.59	September 29, 2022	Email	An Enbridge Gas representative emailed the CLFN representative advising that Enbridge Gas was hoping to commence stage 2 AA for the Project the third week of October. The Enbridge Gas representative asked if CLFN was interested so that Enbridge Gas could provide further information.		
5.60	October 13, 2022	Email	An Enbridge Gas representative emailed the CLFN representative to advise that the proposed archaeology work had been		

Line Item	Date	Method	Summary of Enbridge Gas Inc. ("Enbridge Gas") Engagement Activity	Summary of Community's Engagement Activity	Issues or Concerns raised and how addressed by Enbridge Gas and any substantive Attachments
			scheduled for October 24th, 2022 and inquired if they would like to participate.		
5.61	October 13, 2022	Email	inquired if they would like to participate.	A CLFN representative emailed the Enbridge Gas representative confirming receipt of the email and confirmed that they should be able to send a representative. The CLFN wanted to confirm a contract was in place already.	
5.62	October 14, 2022	Email	An Enbridge Gas representative emailed the CLFN representative to advise that they would confirm if an agreement already exists for archaeology work.	·	
5.63	October 14, 2022	Email	G,	A CLFN representative emailed the Enbridge Gas representative confirming receipt and that they would provide an agreement for review.	
5.64	October 20, 2022	Email	An Enbridge Gas representative emailed the CLFN representative to inform them that due to delays regarding locates the expected date for archaeology field work has been delayed. The Enbridge Gas representative confirmed that as soon as they have more information they will provide it.		
5.65	November 3, 2022	Email	An Enbridge Gas representative emailed the CLFN representative to advise that the stage 2 AA is tentatively scheduled for November 10, 2022 and inquired if CLFN would be able to participate. The Enbridge Gas representative offered to provide capacity funding to support the engagement and to answer any questions.		
5.66	November 7, 2022	Email	An Enbridge Gas representative emailed the CLFN representative to provide a reminder regarding the stage 2 AA work as they had previously mentioned that they were interested in sending a representative.		
5.67	November 7, 2022	Email		A CLFN representative emailed the Enbridge Gas representative that they were busy onthe new tentative dates but would do there best to come out after to participate in some field work.	
5.68	November 7, 2022	Phone call	An Enbridge Gas representative called the CLFN representative and left a voicemail inquiring about various ongoing Enbridge		

Line Item	Date	Method	Summary of Enbridge Gas Inc. ("Enbridge Gas") Engagement Activity	Summary of Community's Engagement Activity	Issues or Concerns raised and how addressed by Enbridge Gas and any substantive Attachments
			Projects and asked for them to return the call.		
5.69	November 7, 2022	Email	An Enbridge Gas representative emailed the CLFN representative following up on the voicemail and confirmed that the fieldwork would only be one day. The Enbridge Gas representative requested that they call back at their earliest convience.		
5.70	November 7, 2022	Email	An Enbridge Gas representative emailed the CLFN representative to inform CLFN of a new fieldwork day on November 15, 2022.		
5.71	November 8, 2022	Email	An Enbridge Gas representative emailed the CLFN representative asking if the date works.		
5.72	November 8, 2022	Email	An Enbridge Gas representative emailed the CLFN representative to provide the ELC memo for the Project. The Enbridge Gas representative offered to provide capacity funding to support the engagement and to answer any questions.		
5.73	November 10, 2022	Email		A CLFN representative emailed the Enbridge Gas representative to confirm the new date for the fieldwork.	
5.74	November 10, 2022	Email	An Enbridge Gas representative emailed the CLFN representative to confirm receipt of email.		
5.75	November 11, 2022	Email	An Enbridge Gas representative emailed the CLFN representative to provide the confirmed details for the stage 2 AA field visit for the Project. The Enbridge Gas representative provided all the meeting details for the monitors and offered to answer any of their questions.		
5.76	November 14, 2022	Email		A CLFN representative emailed the Enbridge Gas representative to provide the archaeology contract for the stage 2 AA fieldwork.	
5.77	November 14, 2022	Email	An Enbridge Gas representative emailed the CLFN representative to regarding the contract.		
5.78	November 14, 2022	Email		A CLFN representative emailed the Enbridge Gas representative providing an updated CLFN archaeology contract and stated they would be interest in seeing the standard Enbridge Gas agreement.	

Line Item	Date	Method	Summary of Enbridge Gas Inc. ("Enbridge Gas") Engagement Activity	Summary of Community's Engagement Activity	Issues or Concerns raised and how addressed by Enbridge Gas and any substantive Attachments
5.79	November 14, 2022	Email	An Enbridge Gas representative emailed the CLFN representative to provide the standard Enbridge Gas agreement.		
5.80	November 14, 2022	Email		A CLFN representative emailed the Enbridge Gas representative to confirm the Enbridge Gas agreement was adequate and provided some minor updates.	
5.81	November 15, 2022	Email	An Enbridge Gas representative emailed the CLFN representative to provide the archaeology agreement for their review and signature.		
5.82	November 16, 2022	Email	An Enbridge Gas representative emailed the CLFN representative to inquire if the archeology agreement had been reviewed and signed.		
5.83	November 16, 2022	Email		A CLFN representative emailed the Enbridge Gas representative to provide the signed agreement.	
5.84	November 17, 2022	Email	An Enbridge Gas representative emailed the CLFN representative to confirm receipt of the email.		
5.85	November 28, 2022	Email	An Enbridge Gas representative emailed the CLFN representative to provide the Enbridge Gas' responses to CLFN Technical Field Memorandum. Please see attached line item 5.86.		See attached line item 5.86.
5.86	November 28, 2022	Email		A CLFN representative emailed the Enbridge Gas representative to ask for a meeting to discuss the Techinical Field Memorandums.	
5.87	November 29, 2022	Email	An Enbridge Gas representative emailed the CLFN repsentative to confirm that they can schedule a meeting.		
5.88	December 14, 2022	Email	U	A CLFN representative emailed the Enbridge Gas representative to provide the attached review of the ELC memo for the Project. Please see attached line item 5.91.	See attached line item 5.91
5.89	January 9, 2023	Email	An Enbridge Gas representative emailed the CLFN representative to confirm their review of the ELC memo and that Enbridge Gas will be working on a response.		
	na First Nation (HFN)	•		T	1
6.0	December 13, 2021	Email	An Enbridge Gas representative emailed HFN representative providing a Project		See attached line item 6.0

Line Item	Date	Method	Summary of Enbridge Gas Inc. ("Enbridge Gas") Engagement Activity	Summary of Community's Engagement Activity	Issues or Concerns raised and how addressed by Enbridge Gas and any substantive Attachments
			overview and notification letter. The Enbridge Gas representative requested feedback or shared knowledge by January 14, 2022 and invited HFN to submit a capacity funding request. The Enbridge Gas representative also provided a map of the Project area. Please see attached line item 6.0.		
6.1	January 24, 2022	Email	An Enbridge Gas representative emailed HFN representative regarding the Project. The Enbridge Gas representative inquired if HFN had any interests, comments, or questions regarding the Project and attached the Project notification letter for reference.		
6.2	February 7, 2022	Email	An Enbridge Gas representative emailed HFN representative provided a reminder for the Project virtual open house. Enbridge Gas representative also provided website links to the open house and an accompanying questionnaire and advised the virtual open house was available from February 3 to February 22, 2022.		
6.3	April 4, 2022	Email	An Enbridge Gas representative emailed HFN the Project ER for review and comment. The Enbridge Gas representative advised they would like to have comments returned by May 22, 2022.		
6.4	April 6, 2022	Email	An Enbridge Gas representative emailed HFN with draft stage 1 AA for review and comment. The Enbridge Gas representative advised they would like to have comments returned by May 16, 2022.		
6.5	April 25, 2022	Email	An Enbridge Gas representative emailed the HFN representative following up on the Project ER to ensure there were no comments or concerns.		
6.6	April 29, 2022	Phone Call	An Enbridge Gas representative called and left a voicemail with the HFN representative to confirm that the HFN representative had received all pertinent Project information to the Project and that HFN had the opportunity to comment and provide feedback.		
6.7	May 2, 2022	Email	An Enbridge Gas representative emailed the HFN representative to provide a reminder of the upcoming date for submitting comments on the stage 1 AA for the Project. The Enbridge Gas representative offered to provide capacity funding to HFN.		
6.8	July 19, 2022	Email	An Enbridge Gas representative emailed the HFN representative providing information regarding Project fieldwork. The Enbridge		

Line Item	Date	Method	Summary of Enbridge Gas Inc. ("Enbridge Gas") Engagement Activity	Summary of Community's Engagement Activity	Issues or Concerns raised and how addressed by Enbridge Gas and any substantive Attachments
			Gas representative included the proposed work schedules for the fieldwork and asked BFN to contact Enbridge Gas if BFN was interested in participating on any of the dates.		
6.9	July 20, 2022	Email		An HFN representative responded to the Enbridge Gas representative advising that the HFN representative could not make the Cultural Heritage Site Visit. The HFN representative advised an early notification of work would be better to make sure schedules are open to attend.	
6.10	July 20, 2022	Email	An Enbridge Gas representative responded to the HFN representative apologizing for the short notice and advised they will provide any information from the Cultural Heritage Site Visit.		
6.11	August 9, 2022	Email	An Enbridge Gas representative emailed the HFN representative advising there would be some additional work required regarding ELC and providing an update on locations of black ash for some ongoing Enbridge projects. The Enbridge Gas representative asked if HFN was interested in participating and to respond to the email for further information.		
6.12	August 9, 2022	Email		An HFN representative responded to the Enbridge Gas representative regarding the upcoming work that was to take place. The HFN representative advised HFN would not be able to attend the work.	
6.13	August 9, 2022	Email	An Enbridge Gas' representative emailed the HFN representative confirming the HFN would not be able to participate in the upcoming work.	attend the Work	
6.14	August 17, 2022	Email	. U	An HFN representative emailed the Enbridge Gas representative advising the consultants representing CLFN will also now be representing HFN. Any Environmental document reviews and comments for the Project	See attached line item 6.14

Line Item	Date	Method	Summary of Enbridge Gas Inc. ("Enbridge Gas") Engagement Activity	Summary of Community's Engagement Activity	Issues or Concerns raised and how addressed by Enbridge Gas and any substantive Attachments
				provided by CLFN representatives could be considered as representative of HFN's feedback. Please see attached line item 6.14.	
6.15	August 23, 2022	Email	An Enbridge Gas representative emailed the HFN representative confirming documentation regarding the Project provided to HFN was also provided to CLFN. Enbridge Gas representative advised they could discuss the process during their visit the following week.		
6.16	September 2, 2022	In-person meeting	Enbridge Gas representatives, Enbridge Gas business partner representatives, a HFN representative, CLFN representatives, and CLFN Business representatives met to review the TLU completed for the Project.	CLFN/HFN representative led the conversations around TLU. CLFN and HFN representatives provided comments and feedback about the TLU and the Project.	
6.17	September 29, 2022	Email	An Enbridge Gas representative emailed the HFN representative advising that Enbridge Gas was hoping to commence stage 2 AA for the Project the third week of October. The Enbridge Gas representative asked if HFN was interested so that Enbridge Gas could provide further information.		
6.18	October 3, 2022	Email		An HFN representative emailed the Enbridge Gas representative introducing a new HFN representative and advised that going forward the new HFN representative should be provided with any archaeology information.	
6.19	October 10, 2022	Email	An Enbridge Gas representative emailed the HFN representative confirming receipt of the email and welcoming the new HFN representative.	3,	
6.20	October 13, 2022	Email	An Enbridge Gas representative emailed the HFN representative to advise that the proposed archaeology work had been scheduled for October 24th, 2022 and inquired if they would like to participate.		
6.21	November 3, 2022	Email	An Enbridge Gas representative emailed the HFN representative to advise that the stage 2 AA is tentatively scheduled for November 10, 2022 and inquired if they would be able to participate. The Enbridge Gas representative offered to provide capacity funding to support the engagement and to answer any questions.		

Line Item	Date	Method	Summary of Enbridge Gas Inc. ("Enbridge Gas") Engagement Activity	Summary of Community's Engagement Activity	Issues or Concerns raised and how addressed by Enbridge Gas and any substantive Attachments
6.22	November 8, 2022	Email	An Enbridge Gas representative emailed the HFN representative to provide the ELC memo for the Project. The Enbridge Gas representative offered to provide capacity funding to support the engagement and to answer any questions		
7.0	December 13, 2021	Email	An Enbridge Gas representative emailed the HWN representative providing a Project overview and notification letter. The Enbridge Gas representative requested feedback or shared knowledge by January 14, 2022 and invited HWN to submit a capacity funding request. The Enbridge Gas representative also provided a map of the Project area. Please see attached line item		See attached line item 7.0
7.1	January 24, 2022	Email	7.0. An Enbridge Gas representative emailed the HWN representative regarding the Project. The Enbridge Gas representative asked if HWN had any interests, comments, or questions regarding the Project and attached the Project notification letter for reference.		
7.2	January 24, 2022	Email		An HWN representative responded to the Enbridge Gas representative advising HWN wished to be consulted on the Project. The HWN representative expressed interest in participating in archaeological field work and any monitoring (including excavation). The email also requested capacity funding and draft reports regarding the Project for review and comment.	
7.3	January 24, 2022	Email	An Enbridge Gas representative emailed the HWN representative thanking them for the response. The Enbridge Gas representative would work to ensure that the HWN is included in archaeological fieldwork and provided the opportunity to review and comment any reports. Additionally, the Enbridge Gas representative offered capacity funding.	Comment.	
7.4	February 7, 2022	Email	An Enbridge Gas representative emailed the HWN representative, providing a reminder for the Project virtual open house. The Enbridge Gas representative also provided		

Line Item	Date	Method	Summary of Enbridge Gas Inc. ("Enbridge Gas") Engagement Activity	Summary of Community's Engagement Activity	Issues or Concerns raised and how addressed by Enbridge Gas and any substantive Attachments
			website links to the open house and accompanying questionnaire and advised the virtual open house was available from February 3 to February 22, 2022.		
7.5	February 8, 2022	Email		An HWN representative asked about the archaeological studies or fieldwork required for the Project. Additionally, the HWN representative inquired about obtaining shape files.	
7.6	February 9, 2022	Email	An Enbridge Gas representative responded to the HWN representative stating that archaeology documents would be sent once ready. Additionally, the Enbridge Gas representative committed to providing shape files for the Project.		
7.7	April 4, 2022	Email	An Enbridge Gas representative emailed the HWN representative the Project ER for review and comment. The Enbridge Gas representative advised they would like to have comments returned by May 22, 2022.		
7.8	April 6, 2022	Email	An Enbridge Gas representative emailed HWN representative the Project's draft stage 1 AA for review and comment. The Enbridge Gas representative advised they would like to have comments returned by May 16, 2022.		
7.9	April 25, 2022	Email	An Enbridge Gas representative emailed the HWN representative following up on the Project's ER to ensure there were no comments or concerns.		
7.10	April 29, 2022	Phone Call	An Enbridge Gas representative called and left voicemail with the HWN representative to confirm that the HWN representative had received all pertinent Project and that HWN had the opportunity to comment and provide feedback.		
7.11	April 29, 2022	Email	An Enbridge Gas representative emailed the HWN representative following up on the earlier voicemail. Additionally, the Enbridge Gas representative wanted to follow up on the Project Environmental Report and Draft stage 1AA archaeology report.		
7.12	May 2, 2022	Email	An Enbridge Gas representative emailed the HWN representative to provide a reminder of the upcoming date for submitting comments on the stage 1 AA for the Project. The Enbridge Gas representative offered to provide capacity funding to HWN.		

Line Item	Date	Method	Summary of Enbridge Gas Inc. ("Enbridge Gas") Engagement Activity	Summary of Community's Engagement Activity	Issues or Concerns raised and how addressed by Enbridge Gas and any substantive Attachments
7.13	May 2, 2022	Email		An HWN representative responded to the Enbridge Gas representative regarding the Project's stage 1 AA link that was provided, noting that the HWN representative was unable to access the link and requested for it to be resent.	
7.14	May 2, 2022	Email	An Enbridge Gas representative responded to the HWN representative apologizing for the link not being accessible and provided a new link for the Project's stage 1 AA.		
7.15	July 19, 2022	Email	An Enbridge Gas representative emailed the HWN representative to provide information regarding Project fieldwork. The Enbridge Gas representative included the proposed work schedules for the fieldwork and asked HWN to contact Enbridge Gas if HWN was interested in participating on any of the dates.		
7.16	July 20, 2022	Email		An HWN representative responded to the Enbridge Gas representative regarding the Cultural Site Visit. HWN was unable to send a field representative to the fieldwork; however, HFN would like to participate in stage 2 AA and when a schedule is confirmed, the HWN representative would provide them with the contact information of the field representative. The HWN representative requested that updates from the visit be provided to HWN. Additionally, the HWN representative asked the Enbridge Gas representative if they would require a quote for the presence of the field representative for stage 2 AA.	
7.17	July 20, 2022	Email	An Enbridge Gas representative responded to the HWN representative advising that they will provide any information from the Cultural Heritage Site Visit. The Enbridge Gas		

Line Item	Date	Method	Summary of Enbridge Gas Inc. ("Enbridge Gas") Engagement Activity	Summary of Community's Engagement Activity	Issues or Concerns raised and how addressed by Enbridge Gas and any substantive Attachments
			representative confirmed that once a date and duration is established for stage 2 AA.		
7.18	August 9, 2022	Email	An Enbridge Gas representative emailed the HWN representative advising there would be some additional work required regarding ELC and providing an update on locations of black ash for some ongoing Enbridge projects. The Enbridge Gas representative asked if HWN was interested in participating and to respond to the email for further information.		
7.19	August 10, 2022	Email		An HWN representative emailed the Enbridge Gas representative asking if the work would require an archaeologist and providing a quote for such workThe HWN representative committed to confirming whether a field representative would be available.	
7.20	August 10, 2022	Email	An Enbridge Gas representative emailed the HWN representative confirming the work is related to tree surveys and ELC. Enbridge Gas' representative confirmed they would provide more information when they received it.	De d'anable.	
7.23	September 29, 2022	Email	An Enbridge Gas representative emailed the HWN representative advising that Enbridge Gas was hoping to commence stage 2 AA in the third week of October. The Enbridge Gas representative asked if the HWN was interested so that Enbridge Gas could provide further information.		
7.24	October 3, 2022	Email		An HWN representative emailed the Enbridge Gas representative introducing a new HWN representative and advising HWN would be interested in monitoring. The HWN representative asked for Enbridge Gas to accept the quote for the work.	

Line Item	Date	Method	Summary of Enbridge Gas Inc. ("Enbridge Gas") Engagement Activity	Summary of Community's Engagement Activity	Issues or Concerns raised and how addressed by Enbridge Gas and any substantive Attachments
7.25	October 7, 2022	Email	An Enbridge Gas representative emailed the HWN representative indicating that the Enbridge Gas representative was unable to find the referenced quote. The Enbridge Gas representative requested the HWN representative provide a quote for the work. The Enbridge Gas representative committed to providing any further information regarding the fieldwork.		
7.26	October 7, 2022	Email		An HWN representative emailed the Enbridge Gas representative providing a quote for the work.	
7.27	October 7, 2022	Email	An Enbridge Gas representative emailed the HWN representative confirming receipt of the quote.		
7.28	October 12, 2022	Email		An HWN representative emailed the Enbridge Gas representative confirming the proposed fieldwork that is scheduled and confirmed that they could send a monitor.	
7.29	October 13, 2022	Email	An Enbridge Gas representative emailed the HWN representative to advise that the archaeology work would be postponed and that they would follow up with the correct dates.		
7.30	October 13, 2022	Email	An Enbridge Gas representative emailed the HWN representative to advise that the proposed archaeology work had been scheduled for October 24th, 2022 and inquired if they would like to participate.		
7.31	October 14, 2022	Email	mquirea ii are y steata me te partecipeter	A HWN representative emailed the Enbridge Gas representative to confirm receipt of the email regarding the new date for archaeology work.	
7.32	October 20, 2022	Email	An Enbridge Gas representative emailed the HWN representative to inform them that due to delays regarding locates the expected date for archaeology fieldwork had been delayed. The Enbridge Gas representative confirmed that as soon as they had more information they would provide it.	· · · · · · · · · · · · · · · · · · ·	
7.33	November 3, 2022	Email	An Enbridge Gas representative emailed the HWN representative to advise that the stage 2 AA is tentatively scheduled for November 10, 2022 and inquired if they would be able to participate. The Enbridge Gas representative offered to provide capacity		

Line Item	Date	Method	Summary of Enbridge Gas Inc. ("Enbridge Gas") Engagement Activity	Summary of Community's Engagement Activity	Issues or Concerns raised and how addressed by Enbridge Gas and any substantive Attachments
			funding to support the engagement and to		
7.34	November 7, 2022	Email	answer any questions. An Enbridge Gas representative emailed the HWN repersentaive to provide a reminder regarding the stage 2 AA work as they had previously mentioned that they were interested in sending a representative.		
7.35	November 8, 2022	Email		A HWN representative emailed the Enbridge Gas representative and confirmed that they still wanted to participate in the fieldwork and confirmed the tentative date that was provided.	
7.37	November 8, 2022	Email	An Enbridge Gas representative emailed the HWN representative to provide the new date for the stage 2 AA, noting that they will provide more information when available.	·	
7.38	November 8, 2022	Email	An Enbridge Gas representative emailed the HWN representative to provide the ELC memo for the Project. The Enbridge Gas representative offered to provide capacity funding to support the engagement and to answer any questions.		
7.39	November 9, 2022	Email		A HWN representative emailed the Enbridge Gas representative to confirm that the weather will be okay to complete the fieldwork.	
7.40	November 10, 2022	Email	An Enbridge Gas representative emailed the HWN representative to confirm receiept of email and that any new information would be provided.		
7.41	November 11, 2022	Email	An Enbridge Gas representative emailed the HWN representative to provide the confirmed details for the stage 2 AA field visit for the Project. The Enbridge Gas representative provided all the meeting details for the monitors and offered to answer any questions.		
7.42	November 14, 2022	Email	An Enbridge Gas representative emailed the HWN representative and wanted to confirm that they will be participating in the stage 2 AA and who they could expect from HWN.		
7.43	November 15, 2022	Email		A HWN representative emailed the Enbridge Gas representative to confirm that they will not have a monitor joining the stage 2 AA for the Project.	

Line Item	Date	Method	Summary of Enbridge Gas Inc. ("Enbridge Gas") Engagement Activity	Summary of Community's Engagement Activity	Issues or Concerns raised and how addressed by Enbridge Gas and any substantive Attachments
7.44	November 15, 2022	Email	An Enbridge Gas representative emailed the HWN representative to confirm receipt of email.		
7.45	January 16, 2023	Email	An Enbridge Gas representative emailed the HWN representative to provide shapefiles for the Project.		
Kawar	tha Nishnawbe First I	Nation (KNF	•		
8.0	December 13, 2021	Email	An Enbridge Gas representative emailed the KNFN representative providing a Project overview and notification letter. The Enbridge Gas representative requested feedback or shared knowledge by January 14, 2022 and invited KNFN to submit a capacity funding request. The Enbridge Gas representative also provided a map of the Project area. Please see attached line item 8.0.		See attached line item 8.0
8.1	January 24, 2022	Email	An Enbridge Gas representative emailed the KNFN representative regarding the Project (NGEP). Enbridge Gas' representative asked if KNFN had any interests, comments, or questions regarding the Project and attached the Project notification letter for reference.		
8.2	February 7, 2022	Email	An Enbridge Gas representative emailed the KNFN representative to provide a reminder for the Project virtual open house. The Enbridge Gas representative also provided website links to the open house accompanying questionnaire and advised the virtual open house was available from February 3 to February 22, 2022.		
8.3	April 4, 2022	Email	An Enbridge Gas representative emailed the KNFN representative with Project ER for review comment. The Enbridge Gas representative advised they would like to have comments returned by May 22, 2022.		
8.4	April 6, 2022	Email	An Enbridge Gas representative emailed the KNFN representative with draft stage 1 AA for comment and feedback. The Enbridge Gas representative advised they would like to have comments returned by May 16, 2022.		
8.5	April 25 [,] 2022	Email	An Enbridge Gas representative emailed the KNFN representative to following up on the Project ER to ensure there were no comments or concerns.		
8.6	May 2, 2022	Email	An Enbridge Gas representative emailed the KNFN representative to provide a reminder of the upcoming date for submitting comments on the stage 1 AA for the Project. The Enbridge Gas representative offered to provide capacity funding to KNFN.		

Line Item	Date	Method	Summary of Enbridge Gas Inc. ("Enbridge Gas") Engagement Activity	Summary of Community's Engagement Activity	Issues or Concerns raised and how addressed by Enbridge Gas and any substantive Attachments
8.7	July 19, 2022	Email	An Enbridge Gas representative emailed the KNFN representative providing information regarding Project fieldwork. The Enbridge Gas representative included the proposed work schedules for the fieldwork and asked BFN to contact Enbridge Gas if BFN was interested in participating on any of the dates.		Attachments
8.8	August 9, 2022	Email	An Enbridge Gas representative emailed the KNFN representative advising there would be some additional work required regarding ELC and providing an update on locations of black ash for some ongoing Enbridge projects. The Enbridge Gas representative asked if KNFN was interested in participating and to respond to the email for further information.		
8.9	September 29, 2022	Email	An Enbridge Gas representative emailed the KNFN representative advising that Enbridge Gas was hoping to commence stage 2 AA for the Project the third week of October. The Enbridge Gas representative askedif KNFN was interested so that Enbridge Gas could provide further information.		
8.10	October 13, 2022	Email	An Enbridge Gas representative emailed the KNFN representative to advise that the proposed archaeology work has been scheduled for October 24th, 2022 and inquired if they would like to participate.		
8.11	November 3, 2022	Email	An Enbridge Gas representative emailed the KNFN representative to advise that the stage 2 AA is tentatively scheduled for November 10, 2022 and inquired if they would be able to participate. The Enbridge Gas representative offered to provide capacity funding to support the engagement and to answer any questions.		
8.12	November 8, 2022	Email	An Enbridge Gas representative emailed the KNFN representative to provide the ELC memo for the Project.		
Mississau	ga's of Scugog Island Firs	st Nation (MSIFN		1	
9.0	December 13, 2021	Email	An Enbridge Gas representative emailed the MSIFN representative providing a Project overview and notification letter. The Enbridge Gas representative requested feedback or shared knowledge by January 14, 2022 and invited MSIFN to submit a capacity funding request. The Enbridge Gas representative also provided a map of the Project area. Please see attached line item 9.0.		See attached line item 9.0.
9.1	January 14, 2022	Email		An MSIFN representative responded to the Enbridge	

Line Item	Date	Method	Summary of Enbridge Gas Inc. ("Enbridge Gas") Engagement Activity	Summary of Community's Engagement Activity	Issues or Concerns raised and how addressed by Enbridge Gas and any substantive Attachments
				Gas representative confirming receipt of the Project email and letter.	
9.2	January 24, 2022	Email	An Enbridge Gas representative emailed the MSIFN representative regarding the Project. The Enbridge Gas representative asked if MSIFN had any interests, comments, or questions regarding the Project and attached the Project notification letter for reference.		
9.3	February 7, 2022	Email	An Enbridge Gas representative emailed the MSIFN representative to provide a reminder for the Project virtual open house. The Enbridge Gas representative also provided website links to the open house accompanying questionnaire and advised the virtual open house was available from February 3 to February 22, 2022.		
9.4	March 1, 2022	Email	An Enbridge Gas representative emailed the MSIFN representative and MSIFN business partner representative providing an update as of February 2022 regarding various Enridge Gas projects. The Enbridge Gas representative requested feedback on the project update document and advised they were available for a meeting to discuss the project updates.		
9.5	March 29, 2022	Email	An Enbridge Gas representative emailed the MSIFN representative and MSIFN business partner representative providing an update as of March 2022 regarding various Enridge Gas projects. The Enbridge Gas representative requested feedback on the project update document and advised they were available for a meeting to discuss the project updates.		
9.6	April 4, 2022	Email	An Enbridge Gas representative emailed the MSIFN representative the Project ER for review and comment. The Enbridge Gas representative advised they would like to have comments returned by May 22, 2022.		
9.7	April 6, 2022	Email	An Enbridge Gas representative emailed the MSIFN representative with draft stage 1 AA report for review and comment. The Enbridge Gas representative advised they would like to have comments returned by May 16, 2022.		
9.8	April 6, 2022	Email		An MSIFN representative emailed the Enbridge Gas representative confirming receipt of the April 6 th email and that they would	

Line Item	Date	Method	Summary of Enbridge Gas Inc. ("Enbridge Gas") Engagement Activity	Summary of Community's Engagement Activity	Issues or Concerns raised and how addressed by Enbridge Gas and any substantive Attachments
				provide comments no later	
9.9	April 8, 2022	Email		than May 12, 2022. An MSIFN representative emailed the Enbridge Gas representative asking for a list of reports related to the Project in order to draft a budget.	
9.10	April 7, 2022	Email	An Enbridge Gas representative emailed the MSIFN representative with information on reports related to the Project.		
9.11	April 25, 2022	Email	An Enbridge Gas representative emailed the MSIFN representative following up on the Project ER to ensure there were no comments or concerns.		
9.12	April 25, 2022	Email	An Enbridge Gas representative emailed the MSIFN representative and MSIFN business partner representative providing the March 2022 Enridge Gas Project updates. The Enbridge Gas representative requested feedback on the project update document and advised they were available for a meeting to discuss the project updates.		
9.13	April 27, 2022	Email	cetg to assess the project apartics.	An MSIFN representative emailed Enbridge Gas representative expressing their appreciation for the PPT slide provided on April 25 th .	
9.14	April 27, 2022	Email		An MSIFN representative provided a draft budget to Enbridge Gas representative related to the Project.	
9.15	April 28, 2022	Email	An Enbridge Gas representative emailed MSIFN representative acknowledging their email regarding the PPT slide and offering to provide any clarification of any aspect of the slide.	,	
9.16	April 28, 2022	Email	An Enbridge Gas representative replied to the MSIFN representative thanking them for the proposed budget and the MISFN's upcoming review.		
9.17	May 2, 2022	Email	An Enbridge Gas representative emailed the MSIFN representative to provide a reminder of the upcoming date for submitting comments on the stage 1 AA for the Project. The Enbridge Gas representative offered to provide capacity funding to MSIFN.		
9.18	May 2, 2022	Email		An MSIFN representative responded indicating that the MISFN representative was unable to access the	

Line Item	Date	Method	Summary of Enbridge Gas Inc. ("Enbridge Gas") Engagement Activity	Summary of Community's Engagement Activity	Issues or Concerns raised and how addressed by Enbridge Gas and any substantive Attachments
				report through the link and requested for it to be resent.	
9.19	May 2, 2022	Email	An Enbridge Gas representative responded to the MISFN representative providing a new link for the Project's stage 1 AA.		
9.20	May 4, 2022	Email	, and a second s	An MSIFN representative emailed the Enbridge Gas representative regarding the proposed budget for the review of the Project's reports.	
9.21	May 9, 2022	Phone Call		An MSIFN representative called an Enbridge Gas representative inquiring about the Project and wanted to confirm information regarding the Project.	
9.22	May 10, 2022	Email	An Enbridge Gas representative emailed the MSIFN representative providing the new link for the Project's stage 1 AA again.		
9.23	May 10, 2022	Email	An Enbridge gas representative emailed the MSIFN representative confirming the budget reports was acceptable. and indicating that the MISFN could take an additional 2 weeks to review the report if needed.		
9.24	May 10, 2022	Email		An MSIFN representative emailed the Enbridge Gas representative accepting the additional 2 weeks for the review of the report.	
9.25	May 26, 2022	Email	An Enbridge Gas representative emailed the MSIFN representative and MSIFN business partner representative providing an update as of May 2022 regarding various Enridge Gas Projects. The Enbridge Gas representative requested feedback on the project update document and advised they were available for a meeting to discuss the project updates.	·	
9.26	May 26, 2022	Email		An MSIFN representative emailed the Enbridge Gas representative providing the technical commentary on the Project's stage 1 AA and draft ER. The MSIFN representative further inquired about the billing details for this Project so they could submit the invoice for this work.	

Line Item	Date	Method	Summary of Enbridge Gas Inc. ("Enbridge Gas") Engagement Activity	Summary of Community's Engagement Activity	Issues or Concerns raised and how addressed by Enbridge Gas and any substantive Attachments
				Please see attached line item 9.26.	
9.27	May 27, 2022	Email	An Enbridge Gas representative emailed the MSIFN representative thanking them for providing comments on the Project reports.		
9.28	May 31, 2022	Email		An MSIFN representative emailed the Enbridge Gas representative inquiring about the billing details for this Project so they can submit the invoice for this work.	
9.29	June 3, 2022	Email	An Enbridge Gas representative emailed the MSIFN representative providing the billing details for this Project so MSIFN can submit the invoice for the related work.	WORK	
9.30	June 30, 2022	Email	An Enbridge Gas representative emailed the MSIFN representative and MSIFN business partner representative providing an update as of June 2022 regarding various Enridge Gas projects. The Enbridge Gas representative requested feedback on the project update document and advised they were available for a meeting to discuss the project updates.		
9.31	July 19, 2022	Email	An Enbridge Gas representative emailed the MSIFN representative providing information regarding Project fieldwork. The Enbridge Gas representative included the proposed work schedules for the fieldwork and asked BFN to contact Enbridge Gas if BFN was interested in participating on any of the dates.		
9.32	August 4, 2022	Email		A MSIFN representative emailed the Enbridge Gas representative advising them they were interested in participating in Butternut/Black ash surveys and potentially ELC depending on MSIFN's availability. The MSIFN representative inquired about the confirmed dates for field work.	
9.33	August 8, 2022	Email	An Enbridge Gas representative emailed the MSIFN representative confirming that when field work dates have been approved, MISFN will be provided with that information.		
9.34	August 9, 2022	Email	An Enbridge Gas representative emailed the MSIFN representative advising there would be some additional work required regarding ELC and providing an update on locations of		

Line Item	Date	Method	Summary of Enbridge Gas Inc. ("Enbridge Gas") Engagement Activity	Summary of Community's Engagement Activity	Issues or Concerns raised and how addressed by Enbridge Gas and any substantive Attachments
			black ash for some ongoing Enbridge projects. The Enbridge Gas representative asked if MSIFN was interested in participating and to respond to the email for further information.		
9.35	August 12, 2022	Email		An MSIFN representative emailed the Enbridge Gas representative stating that they are unable to attend the work, however, would like to be updated with results of the work.	
9.36	August 12, 2022	Email		An MSIFN representative emailed the Enbridge Gas representative stating that they are unable to attend the work; however, the MISFN representative would like to be updated with the results of the work.	
9.37	August 15, 2022	Email	An Enbridge Gas representative emailed the MSIFN representative acknowledging that the MISFN representative cannot attend.		
9.38	August 24, 2022	Email	An Enbridge Gas representative emailed the MSIFN representative and MSIFN business partner representative providing an update as of August 2022 regarding various Enridge Gas Projects. The Enbridge Gas representative requested feedback on the project update document and advised they were available for a meeting to discuss the project updates.		
9.39	August 30, 2022	Email	An Enbridge Gas representative emailed the MSIFN representative providing the Enbridge responses to MSIFN's comments on the Projects ER. Enbridge Gas re-provided the billing information so MSIFN could bill for the Project. Please see attached line item 9.39.		See attached line item 9.39.
9.40	September 29, 2022	Email	An Enbridge Gas representative emailed the MSIFN representative advising that Enbridge Gas was hoping to commence stage 2 AA for the Project the third week of October. The Enbridge Gas representative asked if MSIFN was interested so that Enbridge Gas could provide further information.		
9.41	October 13, 2022	Email	An Enbridge Gas representative emailed the MSIFN representative to advise that the proposed archaeology work had been scheduled for October 24th, 2022 and inquired if they would like to participate.		

Line Item	Date	Method	Summary of Enbridge Gas Inc. ("Enbridge Gas") Engagement Activity	Summary of Community's Engagement Activity	Issues or Concerns raised and how addressed by Enbridge Gas and any substantive Attachments
9.42	October 14, 2022	Email		An MSIFN representative emailed the Enbridge Gas representative to advise that they would not be able to attend with any monitors at this time and wanted to ensure this invitation has been extended to other Williams Treaties First Nations. The MSIFN representative wanted to confirm they would received upates about the findings related to the Project.	
9.43	October 17, 2022	Email	An Enbridge Gas representative emailed the MSIFN representative to confirm receipt of email and that other Williams Treaties First Nations have been included. The Enbridge Gas representative confirmed that they will continue to send information regarding the Project.	Troject.	
9.45	November 2, 2022	Email	An Enbridge Gas representative emailed the MSIFN representative and MSIFN business partner representative providing an update as of October 2022 regarding various Enridge Gas projects. The Enbridge Gas representative requested feedback on the project update document and advised they were available for a meeting to discuss the project updates.		
9.46	November 3, 2022	Email	An Enbridge Gas representative emailed the MSIFN representative to advise that the stage 2 AA is tentatively scheduled for November 10, 2022 and inquired if they would be able to participate. The Enbridge Gas representative offered to provide capacity funding to support the engagement and to answer any questions.		
9.47	November 8, 2022	Email	An Enbridge Gas representative emailed the MSIFN representative to provide the ELC memo for the Project. The Enbridge Gas representative offered to provide capacity funding to support the engagement and to answer any questions.		
9.48	November 29, 2022	Email	An Enbridge Gas representative emailed the MSIFN representative and MSIFN business partner representative providing an update as of November 2022 regarding various Enridge Gas projects. The Enbridge Gas representative requested feedback on the project update document and advised they		

Filed: 2023-01-18, EB-2022-0156, Exhibit H, Tab 1, Schedule 1, Attachment 6, Page 39 of 127

Line Item	Date	Method	Summary of Enbridge Gas Inc. ("Enbridge Gas") Engagement Activity	Summary of Community's Engagement Activity	Issues or Concerns raised and how addressed by Enbridge Gas and any substantive Attachments
			were available for a meeting to discuss the project updates.		
9.49	December 13, 2022	Email	An Enbridge Gas representative emailed the MSIFN representatives to provide the new staff the November 2022 update.		

Line Item 1.0



Enbridge Ino 603 Kumpf Drive Waterioo, ON N2J 4A4 Canada

Dave Mowat Alderville First Nation 11696 Line Rd 2 Roseneath, ON K0K 2X0

Monday, December 13, 2021

Dear Dave.

Re: Notice of the Proposed Selwyn Community Expansion Project

To provide access to natural gas distribution services to the community of Selwyn, Enbridge Gas has identified the need to construct approximately 7 km of Nominal Pipe Size ("NPS") 6-inch High Pressure Polyethylene ("HPPE") natural gas pipeline, approximately 2 km of NPS 2-inch HPPE natural gas pipeline and may also make modifications to an existing station (the "Project"). The proposed facilities are located predominantly within the Township of Selwyn and the Project is proposed to be placed into service as early as Q2 2023.

The Project Study Area and Preliminary Preferred Route proposes to install the NPS 6 HPPE pipeline:1

- tying into the existing Enbridge Gas network on Eighth Line Smith just east of Selwyn Road in Bridgenorth; and
- running north-east for approximately 6.6 km on Eighth Line Smith to Buckhorn Road in Lakefield.

NPS 2 distribution pipelines will be installed within the community of Selwyn on various side streets connecting to Eighth Line Smith. Wherever possible these distribution pipelines will be located within existing road allowances. Subject to final design, the existing Enbridge Gas station located at the intersection Bridge Road and Ward Street in Bridgenorth may be rebuilt to support the additional load, if required.

Where possible, the Project will be located within existing road allowances. Permanent easement and temporary working space and laydown areas may be required, the latter of which is necessary to facilitate the movement and storage of equipment necessary for construction. Enbridge Gas will work with regulators and landowners to identify and secure appropriate working space and easements as required.

¹ Approximate start = LAT:44.39802; LON:-78.37315 Approximate end = LAT:44.41637; LON:-78.29494

Filed: 2023-01-18, EB-2022-0156, Exhibit H, Tab 1, Schedule 1, Attachment 6, Page 41 of 127



Enbridge Ino 603 Kumpf Drive Waterioo, ON N2J 4A4 Canada

As part of the planning process for the Project, Enbridge Gas has and will retain an external consulting firm to undertake an Environmental Study of the construction and operation of the Project. The Environmental Study as required by the Ontario Energy Board's (OEB) "Environmental Guidelines for the Location, Construction, and Operation of Hydrocarbon Pipelines and Facilities in Ontario, 7th Edition (2016)".

Enbridge Gas' preliminary work on the Project has identified the following potential authorizations:

Federal Authorizations/Approvals:

- Environment and Climate Change Canada
- Parks Canada

Provincial Authorizations/Approvals:

- Ontario Energy Board
- Infrastructure Ontario
- Ministry of Heritage, Sports, Tourism and Culture Industries
- Ministry of Environment, Conservation and Parks
- Ministry of Energy
- Ministry of Natural Resources and Forestry
- Hydro One
- Ministry of Economic Development, Employment and Infrastructure
- Otonabee Region Conservation Authority

Municipal Authorizations/Approvals:

- Peterborough County
- Township of Selwyn

We would like to consult with your community on the proposed Project. We are interested in your community's feedback, including any suggestions or proposals on avoiding, minimizing or mitigating any potential adverse impacts the Project may have on your Aboriginal or treaty rights.

Enbridge Gas acknowledges that capacity support may be required to enable you to engage in timely technical reviews of documents, participation in field work associated with the Project, and to allow for meaningful consultation. Consistent with our approach on all projects, we are prepared to provide capacity funding to support your team's engagement in relation to the Project.

Enbridge Gas has been delegated the procedural aspects for consultation by the Ministry of Energy on behalf of Ontario. Ministry officials are also available should you wish to contact them directly with any questions or concerns. Please contact:

Amy Gibson Manager, Indigenous Energy Policy Email: amy.gibson@ontario.ca Filed: 2023-01-18, EB-2022-0156, Exhibit H, Tab 1, Schedule 1, Attachment 6, Page 42 of 127



Enbridge Ino 603 Kumpf Drive Waterioo, ON N2J 4A4 Canada

Unit 77 Grenville St. 6th Floor Toronto, ON M7A 1B3

We would like to set up a meeting to discuss the Project with you to provide you with an opportunity to express any questions or concerns you have. Please feel free to contact me at matthew.cheqahno@enbridge.com or 519-502-3570 so we can set up a time to meet. You may also provide me with any feedback you may have regarding the Project in writing by January 14, 2022, if possible.

Chi-miigwetch,

Matthew Chegahno

Advisor, Community & Indigenous Engagement, Eastern Region

Enbridge Inc. 519-502-3570

Matthew.chegahno@enbridge.com

Line Item 2.0



Enbridge Ino 603 Kumpf Drive Waterioo, ON N2J 4A4

Line Item 2.0

Chief Joanne Sandy Beausoleil First Nation 11 O'Gemaa Miikan Christian Island, ON L9M 0A9

Monday, December 13, 2021

Dear Chief Sandy,

Re: Notice of the Proposed Selwyn Community Expansion Project

To provide access to natural gas distribution services to the community of Selwyn, Enbridge Gas has identified the need to construct approximately 7 km of Nominal Pipe Size ("NPS") 6-inch High Pressure Polyethylene ("HPPE") natural gas pipeline, approximately 2 km of NPS 2-inch HPPE natural gas pipeline and may also make modifications to an existing station (the "Project"). The proposed facilities are located predominantly within the Township of Selwyn and the Project is proposed to be placed into service as early as Q2 2023.

The Project Study Area and Preliminary Preferred Route proposes to install the NPS 6 HPPE pipeline:

- tying into the existing Enbridge Gas network on Eighth Line Smith just east of Selwyn Road in Bridgenorth; and
- running north-east for approximately 6.6 km on Eighth Line Smith to Buckhorn Road in Lakefield.

NPS 2 distribution pipelines will be installed within the community of Selwyn on various side streets connecting to Eighth Line Smith. Wherever possible these distribution pipelines will be located within existing road allowances. Subject to final design, the existing Enbridge Gas station located at the intersection Bridge Road and Ward Street in Bridgenorth may be rebuilt to support the additional load, if required.

Where possible, the Project will be located within existing road allowances. Permanent easement and temporary working space and laydown areas may be required, the latter of which is necessary to facilitate the movement and storage of equipment necessary for construction. Enbridge Gas will work with regulators and landowners to identify and secure appropriate working space and easements as required.

Approximate start = LAT:44.39802; LON:-78.37315 Approximate end = LAT:44.41637; LON:-78.29494

Filed: 2023-01-18, EB-2022-0156, Exhibit H, Tab 1, Schedule 1, Attachment 6, Page 44 of 127



Enbridge Ino 603 Kumpf Drive Waterioo, ON N2J 4A4 Canada

As part of the planning process for the Project, Enbridge Gas has and will retain an external consulting firm to undertake an Environmental Study of the construction and operation of the Project. The Environmental Study as required by the Ontario Energy Board's (OEB) "Environmental Guidelines for the Location, Construction, and Operation of Hydrocarbon Pipelines and Facilities in Ontario, 7th Edition (2016)".

Enbridge Gas' preliminary work on the Project has identified the following potential authorizations:

Federal Authorizations/Approvals:

- Environment and Climate Change Canada
- Parks Canada

Provincial Authorizations/Approvals:

- Ontario Energy Board
- Infrastructure Ontario
- Ministry of Heritage, Sports, Tourism and Culture Industries
- Ministry of Environment, Conservation and Parks
- Ministry of Energy
- Ministry of Natural Resources and Forestry
- Hvdro One
- Ministry of Economic Development, Employment and Infrastructure
- Otonabee Region Conservation Authority

Municipal Authorizations/Approvals:

- Peterborough County
- Township of Selwyn

We would like to consult with your community on the proposed Project. We are interested in your community's feedback, including any suggestions or proposals on avoiding, minimizing or mitigating any potential adverse impacts the Project may have on your Aboriginal or treaty rights.

Enbridge Gas acknowledges that capacity support may be required to enable you to engage in timely technical reviews of documents, participation in field work associated with the Project, and to allow for meaningful consultation. Consistent with our approach on all projects, we are prepared to provide capacity funding to support your team's engagement in relation to the Project.

Enbridge Gas has been delegated the procedural aspects for consultation by the Ministry of Energy on behalf of Ontario. Ministry officials are also available should you wish to contact them directly with any questions or concerns. Please contact:

Amy Gibson Manager, Indigenous Energy Policy Email: amy.gibson@ontario.ca Filed: 2023-01-18, EB-2022-0156, Exhibit H, Tab 1, Schedule 1, Attachment 6, Page 45 of 127



Enbridge Ino 603 Kumpf Drive Waterioo, ON N2J 4A4 Canada

Unit 77 Grenville St. 6th Floor Toronto, ON M7A 1B3

We would like to set up a meeting to discuss the Project with you to provide you with an opportunity to express any questions or concerns you have. Please feel free to contact me at maithew.cheqahno@enbridge.com or 519-502-3570 so we can set up a time to meet. You may also provide me with any feedback you may have regarding the Project in writing by January 14, 2022, if possible.

Chi-miigwetch,

Matthew Chegahno

Advisor, Community & Indigenous Engagement, Eastern Region

Enbridge Inc. 519-502-3570

Matthew.chegahno@enbridge.com

Line Item 3.0



Enbridge Ino 603 Kumpf Drive Waterioo, ON N2J 4A4 Canada

Chief Donna Big Canoe Chippewas of Georgina Island First Nation Box N-13, RR#2 Sutton West, ON L0E 1R0

Monday, December 13, 2021

Dear Chief Big Canoe,

Re: Notice of the Proposed Selwyn Community Expansion Project

To provide access to natural gas distribution services to the community of Selwyn, Enbridge Gas has identified the need to construct approximately 7 km of Nominal Pipe Size ("NPS") 6-inch High Pressure Polyethylene ("HPPE") natural gas pipeline, approximately 2 km of NPS 2-inch HPPE natural gas pipeline and may also make modifications to an existing station (the "Project"). The proposed facilities are located predominantly within the Township of Selwyn and the Project is proposed to be placed into service as early as Q2 2023.

The Project Study Area and Preliminary Preferred Route proposes to install the NPS 6 HPPE pipeline:1

- tying into the existing Enbridge Gas network on Eighth Line Smith just east of Selwyn Road in Bridgenorth; and
- running north-east for approximately 6.6 km on Eighth Line Smith to Buckhorn Road in Lakefield.

NPS 2 distribution pipelines will be installed within the community of Selwyn on various side streets connecting to Eighth Line Smith. Wherever possible these distribution pipelines will be located within existing road allowances. Subject to final design, the existing Enbridge Gas station located at the intersection Bridge Road and Ward Street in Bridgenorth may be rebuilt to support the additional load, if required.

Where possible, the Project will be located within existing road allowances. Permanent easement and temporary working space and laydown areas may be required, the latter of which is necessary to facilitate the movement and storage of equipment necessary for construction. Enbridge Gas will work with regulators and landowners to identify and secure appropriate working space and easements as required.

Approximate start = LAT:44.39802; LON:-78.37315 Approximate end = LAT:44.41637; LON:-78.29494

Filed: 2023-01-18, EB-2022-0156, Exhibit H, Tab 1, Schedule 1, Attachment 6, Page 47 of 127



Enbridge Ino 603 Kumpf Drive Waterioo, ON N2J 4A4 Canada

As part of the planning process for the Project, Enbridge Gas has and will retain an external consulting firm to undertake an Environmental Study of the construction and operation of the Project. The Environmental Study as required by the Ontario Energy Board's (OEB) "Environmental Guidelines for the Location, Construction, and Operation of Hydrocarbon Pipelines and Facilities in Ontario, 7th Edition (2016)".

Enbridge Gas' preliminary work on the Project has identified the following potential authorizations:

Federal Authorizations/Approvals:

- Environment and Climate Change Canada
- Parks Canada

Provincial Authorizations/Approvals:

- Ontario Energy Board
- Infrastructure Ontario
- Ministry of Heritage, Sports, Tourism and Culture Industries
- Ministry of Environment, Conservation and Parks
- Ministry of Energy
- Ministry of Natural Resources and Forestry
- Hydro One
- Ministry of Economic Development, Employment and Infrastructure
- Otonabee Region Conservation Authority

Municipal Authorizations/Approvals:

- Peterborough County
- Township of Selwyn

We would like to consult with your community on the proposed Project. We are interested in your community's feedback, including any suggestions or proposals on avoiding, minimizing or mitigating any potential adverse impacts the Project may have on your Aboriginal or treaty rights.

Enbridge Gas acknowledges that capacity support may be required to enable you to engage in timely technical reviews of documents, participation in field work associated with the Project, and to allow for meaningful consultation. Consistent with our approach on all projects, we are prepared to provide capacity funding to support your team's engagement in relation to the Project.

Enbridge Gas has been delegated the procedural aspects for consultation by the Ministry of Energy on behalf of Ontario. Ministry officials are also available should you wish to contact them directly with any questions or concerns. Please contact:

Amy Gibson Manager, Indigenous Energy Policy Email: amy.gibson@ontario.ca Filed: 2023-01-18, EB-2022-0156, Exhibit H, Tab 1, Schedule 1, Attachment 6, Page 48 of 127



Enbridge Ino 603 Kumpf Drive Waterioo, ON N2J 4A4 Canada

Unit 77 Grenville St. 6th Floor Toronto, ON M7A 1B3

We would like to set up a meeting to discuss the Project with you to provide you with an opportunity to express any questions or concerns you have. Please feel free to contact me at matthew.cheqahno@enbridge.com or 519-502-3570 so we can set up a time to meet. You may also provide me with any feedback you may have regarding the Project in writing by January 14, 2022, if possible.

Chi-miigwetch,

Matthew Chegahno

Advisor, Community & Indigenous Engagement, Eastern Region

Enbridge Inc. 519-502-3570

Matthew.chegahno@enbridge.com

Line Item 4.0



Enbridge ino 603 Kumpf Drive Waterioo, ON N2J 4A4 Canada

Chief Edward Williams Chippewas of Rama First Nation 5884 Rama Road, Suite 200 Rama, ON L3V 6H6

Monday, December 13, 2021

Dear Chief Williams,

Re: Notice of the Proposed Selwyn Community Expansion Project

To provide access to natural gas distribution services to the community of Selwyn, Enbridge Gas has identified the need to construct approximately 7 km of Nominal Pipe Size ("NPS") 6-inch High Pressure Polyethylene ("HPPE") natural gas pipeline, approximately 2 km of NPS 2-inch HPPE natural gas pipeline and may also make modifications to an existing station (the "Project"). The proposed facilities are located predominantly within the Township of Selwyn and the Project is proposed to be placed into service as early as Q2 2023.

The Project Study Area and Preliminary Preferred Route proposes to install the NPS 6 HPPE pipeline:

- tying into the existing Enbridge Gas network on Eighth Line Smith just east of Selwyn Road in Bridgenorth; and
- running north-east for approximately 6.6 km on Eighth Line Smith to Buckhorn Road in Lakefield.

NPS 2 distribution pipelines will be installed within the community of Selwyn on various side streets connecting to Eighth Line Smith. Wherever possible these distribution pipelines will be located within existing road allowances. Subject to final design, the existing Enbridge Gas station located at the intersection Bridge Road and Ward Street in Bridgenorth may be rebuilt to support the additional load, if required.

Where possible, the Project will be located within existing road allowances. Permanent easement and temporary working space and laydown areas may be required, the latter of which is necessary to facilitate the movement and storage of equipment necessary for construction. Enbridge Gas will work with regulators and landowners to identify and secure appropriate working space and easements as required.

Approximate start = LAT:44.39802; LON:-78.37315 Approximate end = LAT:44.41637; LON:-78.29494



Enbridge Ino 603 Kumpf Drive Waterioo, ON N2J 4A4 Canada

As part of the planning process for the Project, Enbridge Gas has and will retain an external consulting firm to undertake an Environmental Study of the construction and operation of the Project. The Environmental Study as required by the Ontario Energy Board's (OEB) "Environmental Guidelines for the Location, Construction, and Operation of Hydrocarbon Pipelines and Facilities in Ontario, 7th Edition (2016)".

Enbridge Gas' preliminary work on the Project has identified the following potential authorizations:

Federal Authorizations/Approvals:

- Environment and Climate Change Canada
- Parks Canada

Provincial Authorizations/Approvals:

- Ontario Energy Board
- Infrastructure Ontario
- Ministry of Heritage, Sports, Tourism and Culture Industries
- Ministry of Environment, Conservation and Parks
- Ministry of Energy
- Ministry of Natural Resources and Forestry
- Hvdro One
- Ministry of Economic Development, Employment and Infrastructure
- Otonabee Region Conservation Authority

Municipal Authorizations/Approvals:

- Peterborough County
- Township of Selwyn

We would like to consult with your community on the proposed Project. We are interested in your community's feedback, including any suggestions or proposals on avoiding, minimizing or mitigating any potential adverse impacts the Project may have on your Aboriginal or treaty rights.

Enbridge Gas acknowledges that capacity support may be required to enable you to engage in timely technical reviews of documents, participation in field work associated with the Project, and to allow for meaningful consultation. Consistent with our approach on all projects, we are prepared to provide capacity funding to support your team's engagement in relation to the Project.

Enbridge Gas has been delegated the procedural aspects for consultation by the Ministry of Energy on behalf of Ontario. Ministry officials are also available should you wish to contact them directly with any questions or concerns. Please contact:

Amy Gibson Manager, Indigenous Energy Policy Email: amy.gibson@ontario.ca Filed: 2023-01-18, EB-2022-0156, Exhibit H, Tab 1, Schedule 1, Attachment 6, Page 51 of 127



Enbridge Ino 603 Kumpf Drive Waterioo, ON N2J 4A4 Canada

Unit 77 Grenville St. 6th Floor Toronto, ON M7A 1B3

We would like to set up a meeting to discuss the Project with you to provide you with an opportunity to express any questions or concerns you have. Please feel free to contact me at matthew.cheqahno@enbridge.com or 519-502-3570 so we can set up a time to meet. You may also provide me with any feedback you may have regarding the Project in writing by January 14, 2022, if possible.

Chi-miigwetch,

Matthew Chegahno

Advisor, Community & Indigenous Engagement, Eastern Region

Enbridge Inc. 519-502-3570

Matthew.chegahno@enbridge.com

Line Item 5.2



Enbridge Ino 603 Kumpf Drive Waterioo, ON N2J 4A4

Chief Emily Whetung Curve Lake First Nation 22 Winookeedaa Road Curve Lake, ON K0L 1R0

Monday, December 13, 2021

Dear Chief Whetung,

Re: Notice of the Proposed Selwyn Community Expansion Project

To provide access to natural gas distribution services to the community of Selwyn, Enbridge Gas has identified the need to construct approximately 7 km of Nominal Pipe Size ("NPS") 6-inch High Pressure Polyethylene ("HPPE") natural gas pipeline, approximately 2 km of NPS 2-inch HPPE natural gas pipeline and may also make modifications to an existing station (the "Project"). The proposed facilities are located predominantly within the Township of Selwyn and the Project is proposed to be placed into service as early as Q2 2023.

The Project Study Area and Preliminary Preferred Route proposes to install the NPS 6 HPPE pipeline:1

- tying into the existing Enbridge Gas network on Eighth Line Smith just east of Selwyn Road in Bridgenorth; and
- running north-east for approximately 6.6 km on Eighth Line Smith to Buckhorn Road in Lakefield.

NPS 2 distribution pipelines will be installed within the community of Selwyn on various side streets connecting to Eighth Line Smith. Wherever possible these distribution pipelines will be located within existing road allowances. Subject to final design, the existing Enbridge Gas station located at the intersection Bridge Road and Ward Street in Bridgenorth may be rebuilt to support the additional load, if required.

Where possible, the Project will be located within existing road allowances. Permanent easement and temporary working space and laydown areas may be required, the latter of which is necessary to facilitate the movement and storage of equipment necessary for construction. Enbridge Gas will work with regulators and landowners to identify and secure appropriate working space and easements as required.

Approximate start = LAT:44.39802; LON:-78.37315 Approximate end = LAT:44.41637; LON:-78.29494



Enbridge Ino 603 Kumpf Drive Waterioo, ON N2J 4A4 Canada

As part of the planning process for the Project, Enbridge Gas has and will retain an external consulting firm to undertake an Environmental Study of the construction and operation of the Project. The Environmental Study as required by the Ontario Energy Board's (OEB) "Environmental Guidelines for the Location, Construction, and Operation of Hydrocarbon Pipelines and Facilities in Ontario, 7th Edition (2016)".

Enbridge Gas' preliminary work on the Project has identified the following potential authorizations:

Federal Authorizations/Approvals:

- Environment and Climate Change Canada
- Parks Canada

Provincial Authorizations/Approvals:

- Ontario Energy Board
- Infrastructure Ontario
- Ministry of Heritage, Sports, Tourism and Culture Industries
- · Ministry of Environment, Conservation and Parks
- Ministry of Energy
- Ministry of Natural Resources and Forestry
- Hydro One
- Ministry of Economic Development, Employment and Infrastructure
- Otonabee Region Conservation Authority

Municipal Authorizations/Approvals:

- Peterborough County
- Township of Selwyn

We would like to consult with your community on the proposed Project. We are interested in your community's feedback, including any suggestions or proposals on avoiding, minimizing or mitigating any potential adverse impacts the Project may have on your Aboriginal or treaty rights.

Enbridge Gas acknowledges that capacity support may be required to enable you to engage in timely technical reviews of documents, participation in field work associated with the Project, and to allow for meaningful consultation. Consistent with our approach on all projects, we are prepared to provide capacity funding to support your team's engagement in relation to the Project.

Enbridge Gas has been delegated the procedural aspects for consultation by the Ministry of Energy on behalf of Ontario. Ministry officials are also available should you wish to contact them directly with any questions or concerns. Please contact:

Amy Gibson Manager, Indigenous Energy Policy Email: amy.gibson@ontario.ca Filed: 2023-01-18, EB-2022-0156, Exhibit H, Tab 1, Schedule 1, Attachment 6, Page 54 of 127



Enbridge Ino 603 Kumpf Drive Waterioo, ON N2J 4A4 Canada

Unit 77 Grenville St. 6th Floor Toronto, ON M7A 1B3

We would like to set up a meeting to discuss the Project with you to provide you with an opportunity to express any questions or concerns you have. Please feel free to contact me at matthew.cheqahno@enbridge.com or 519-502-3570 so we can set up a time to meet. You may also provide me with any feedback you may have regarding the Project in writing by January 14, 2022, if possible.

Chi-miigwetch,

Matthew Chegahno

Advisor, Community & Indigenous Engagement, Eastern Region

Enbridge Inc. 519-502-3570

Matthew.chegahno@enbridge.com



Phone: 705.657.8045 Fax: 705.657.8708 www.curvelakefirstnation.ca

January 5, 2022 VIA E-MAIL

Matthew Chegahno Advisor, Community & Indigenous Engagement, Eastern Region Enbridge Inc. 519-502-3570 Matthew.chegahno@enbridge.com

RE: Proposed Selwyn Community Expansion Project

Dear Matthew,

I would like to acknowledge receipt of correspondence, which was received on December 13th, 2021, regarding the above noted project. As you may be aware, the area in which your project is proposed is situated within the Traditional Territory of Curve Lake First Nation. Our First Nation's Territory is incorporated within the Williams Treaties Territory and was the subject of a claim under Canada's Specific Claims Policy, which has now been settled. All 7 First Nations within the Williams Treaties have had their harvesting rights legally re-affirmed and recognized through this settlement.

Curve Lake First Nation is requiring a File Fee for this project in the amount of \$250.00 as outlined in our Consultation and Accommodation Standards. This Fee includes project updates as well as review of standard material and project overviews. Depending on the amount of documents to be reviewed by the Consultation Department, additional fees may apply. Please make this payment to Curve Lake First Nation Consultation Department and please indicate the project name or number on the cheque.

If you do not have a copy of Curve Lake First Nation's Consultation and Accommodation Standards they are available at https://www.curvelakefirstnation.ca/services-departments/lands-rights-resources/consultation/. Hard copies are available upon request.

Based on the information that you have provided us with respect to the Proposed Selwyn Community Expansion project, Curve Lake First Nation may require a Special Consultation Framework for this project. Information on this Framework can be found on page 9 of our Consultation and Accommodation Standards document.

In order to assist us in providing you with timely input, it would be appreciated if you could provide a summary statement indicating how the project will address the following areas that are of concern to our First Nation within our Traditional and Treaty Territory: possible environmental impact to our drinking water, endangement to fish and wild game; impact on Aboriginal heritage and cultural values; and to endangered species; lands; savannas etc.



Phone: 705.657.8045 Fax: 705.657.8708 www.curvelakefirstnation.ca

After the information is reviewed it is expected that you or a representative will be in contact to make arrangements to discuss this matter in more detail and possibly set up a date and time to meet with Curve Lake First Nation in person (or virtually).

Although we have not conducted exhaustive research nor have we the resources to do so, there may be the presence of burial or archaeological sites in your proposed project area. Please note, that we have particular concern for the remains of our ancestors. Should excavation unearth bones, remains, or other such evidence of a native burial site or any other archaeological findings, we must be notified without delay. In the case of a burial site, Council reminds you of your obligations under the Cemeteries Act to notify the nearest First Nation Government or other community of Aboriginal people which is willing to act as a representative and whose members have a close cultural affinity to the interred person. As I am sure you are aware, the regulations further state that the representative is needed before the remains and associated artifacts can be removed. Should such a find occur, we request that you contact our First Nation immediately.

Furthermore, Curve Lake First Nation also has available, trained Cultural Heritage Liaisons who are able to actively participate in the archaeological assessment process as a member of a field crew, the cost of which will be borne by the proponent. Curve Lake First Nation expects engagement at Stage 1 of an archaeological assessment so that we may include Indigenous Knowledge of the land in the process. We insist that at least one of our Cultural Heritage Liaisons be involved in any Stage 2-4 assessments, including test pitting, and/or pedestrian surveys to full excavation.

Although we may not always have representation at all stakeholder meetings, as rights holders', it is our wish to be kept apprised throughout all phases of this project. Please note that this letter does not constitute consultation, but it does represent the initial engagement process.

Should you have further questions or if you wish to hire a Liaison for a project, please contact Julie Kapyrka or Kaitlin Hill, Lands and Resources Consultation Liaisons, at 705-657-8045 or via email at JulieK@Curvelake.ca and KaitlinH@Curvelake.ca.

Yours sincerely,

Chief Emily Whetung Curve Lake First Nation

Line Item 5.4



Matthew Chegahno
Advisor, Community & Indigenous Engagement
Eastern Region Operations
Enhance for

Enbridge 603 Kumpf Drive Waterloo, ON N2J 4A4

Thursday, January 20, 2022 VIA E-MAIL

Chief Emily Whetung Curve Lake First Nation Line Item 5.4 22 Winookeedaa Road Curve Lake, ON KOL 1RO

RE: INITIAL SUMMARY STATEMENT - SELWYN COMMUNITY EXPANSION PROJECT

Dear Chief Emily Whetung,

I wanted to follow-up on the project initiation for the proposed Selwyn Community Expansion Project and provide a general summary of the Project, potential impacts, and mitigations.

Project Summary:

To provide access to natural gas distribution services to the community of Selwyn, Enbridge Gas Inc. (Enbridge Gas) has identified the need to construct approximately 8.4 km of Nominal Pipe Size ("NPS") 6-inch and 2-inch High Pressure Polyethylene ("HPPE") natural gas pipeline and may also make modifications to an existing station (the "Project"). The proposed facilities are located predominantly within the Township of Selwyn and the Project is proposed to be placed into service as early as Q2 2023.

In response to Curve Lake First Nation's (CLFN) initial inquiry surrounding potential projects impacts, please find information on the following areas of interest.

- 1) Drinking Water No impacts are anticipated to drinking water as the installation depth of natural gas pipelines ranges from 0.9m to 1.2m. Horizontal Directional Drilling (HDD) may be conducted under watercourses, which occurs at a depth of at least 2.0 to 2.5m or as recommended through additional studies such as geotechnical assessments. The draft Environmental Report (ER) will identify if there is a need for a water well monitoring program on individual wells in the vicinity of the chosen pipeline route.
- 2) Endangerment to fish and wild game HDD is the preferred method for watercourse crossings. Fisheries and Oceans Canada's Measures to Protect Fish and Fish Habitat, as well as other Best Management Practices, will be used during work in vicinity of watercourses or when utilizing HDD under watercourses. As the pipeline will be mainly within existing municipal right-of-way, impacts to wildlife/wild game are not anticipated.
- 3) Impact on Aboriginal heritage and cultural values As part of the ER, screening for built heritage resources and cultural heritage landscapes in the vicinity of the pipeline will be conducted, using the MHSTCI's document, 'Criteria for Evaluating Potential for Built Heritage Resources and Cultural Heritage Landscapes' and preliminary mitigation measures will be developed. If built heritage or cultural landscape features are identified based on this document, further studies may be completed to evaluate the features and propose additional mitigation measures, as required.



Matthew Cheganno
Advisor, Community & Indigenous Engagement
Eastern Region Operations
Enbridge Inc.

Enbridge 603 Kumpf Drive Waterloo, ON N2J 4A4 Canada

Regarding specific Aboriginal heritage and cultural values, Enbridge welcomes Curve Lake's expertise on identifying potential Aboriginal heritage and cultural values in the proposed project footprint.

- 4) Endangered species As the proposed pipeline will be mainly installed within existing municipal right-of-way, impacts to Species at Risk are not anticipated and mitigation measures will be implemented that will avoid potential impacts. Mitigation measures for Species at Risk will be noted in the draft ER and the need for further consultation with the Ministry of Environment, Conservation and Parks is currently being evaluated.
- Lands; savannas etc. As the proposed pipeline will be mainly installed within existing municipal right-of-way, impacts to these features are not anticipated.
- 6) Indigenous burial or archaeological sites in the proposed project area As part of the preparation of the draft ER, a Stage 1 Archaeological Assessment will be conducted. This assessment, along with Curve Lake's knowledge of the area, will help to determine the presence of archaeological sites or Indigenous burial grounds. This Stage 1 Report will be shared with Indigenous communities for comment during the Ontario Pipeline Coordinating Committee (OPCC) consultation period prior to submission to the MHSTCI.

As it relates to archaeological interests, once the Stage 1 assessment is completed, we will be providing a draft archaeology report for Curve Lake's review and comment, which will have detailed information on any archaeological sites or Indigenous burial grounds identified in Ministry databases. We would appreciate any additional knowledge or insight Curve Lake could share regarding areas that may be identified in these assessments. Further, should additional assessments be recommended, we would welcome the participation and the shared knowledge of the community in this work.

Enbridge is committed to keeping interested Indigenous communities engaged in archaeological work related to Enbridge projects. As such, we are committed to ongoing engagement with the CLFN Consultation Office on archaeological potential in the proposed project footprint and providing timely notifications of any discoveries.

Similarly, we will engage the community in environmental mitigation discussions once the scope of the project is better defined. Feedback from Indigenous communities and organizations received during the environmental study phase shapes the draft ER, which is provided to the community for review and comment. Enbridge would welcome the opportunity to further build our understanding of Curve Lake First Nation's environmental priorities related to this important area.

As always, Enbridge recognizes that consultation is ongoing. As such, we continue to be interested in understanding, and working collaboratively to mitigate, the impacts this Project may have on Aboriginal and/or Treaty Rights.

Should you have capacity needs or fees associated with your participation in and review of this project, please produce invoices for the work. The correct billing address for invoices associated with the proposed Selwyn Community Expansion Project is below and invoices must have the following information:

Full Legal Enbridge Company Name: Enbridge Gas Inc.

Filed: 2023-01-18, EB-2022-0156, Exhibit H, Tab 1, Schedule 1, Attachment 6, Page 59 of 127



Matthew Chegahno

Advisor, Community & Indigenous Engagement Eastern Region Operations Enbridge Inc. Enbridge

603 Kumpf Drive Waterloo, ON N2J 4A4 Canada

Project Number: 20022289

- Supplier Name and Remittance Address Your complete company name, remit-to address and current contact information (email preferred)
- Invoice Date
- Invoice Number must be unique
- Total amount due including currency
- · Description of Goods or Services including all supporting documentation
- Enbridge Invoicing Contact Name Miranda Pilon (Project Manager) and Matthew Chegahno (cc)

Billing Address

Miranda Pilon (Project Manager)

Enbridge Gas Inc.

500 Consumers Rd, North York, Ontario, M2J 1P8

Attn: Selwyn Community Expansion Project (Project #20022289)

CC: Matthew Chegahno (Advisor, Community & Indigenous Engagement)

Please advise if you require additional information on the topics discussed above and do not hesitate to contact me should you have any additional questions on the Project.

Chi-miigwetch,

Matthew Chegahno

Advisor, Community & Indigenous Engagement

Eastern Region Operations

Enbridge Inc.



Phone: 705.657.8045 Fax: 705.657.8708 www.curvelakefirstnation.ca

May 12, 2022

Melanie Green
Senior Advisor, Community & Indigenous Engagement, Eastern Region
Enbridge Inc.
Melanie green@enbridge.com
619-297-4365

CC: Enbridge Gas Inc. – Selwyn Community Expansion Project Team

Delivered by Email

Dear Ms. Green,

RE: CLFN's Review of Selwyn Community Expansion Project Environmental Report

On behalf of our Consultation Department at Curve Lake First Nation (CLFN), we are writing to provide the Environmental Report review for the Selwyn Community Expansion project:

- Addressed to Chief Emily Whetung, Selwyn Community Expansion Project Notice of Study
- Commencement and Virtual Information Session. January 24th, 2022. 3 pages.
- Addressed to Chief Emily Whetung, Initial Summary Statement- SCEP. January 20, 2022. 3 pages.
- Stantec- Selwyn Community Expansion Project- Virtual Information Secession and Transcripts.
- Selwyn Community Expansion Project: Environmental Report. Prepared by: Stantec Consulting Inc. Prepared for Enbridge Gas Inc. April 1, 2022. 385 pages.

Our Consultation Department has accepted the review and recommendations provided by Gary Pritchard, Principal, Indigenous Conservation Ecologist, 4 Directions of Conservation Consulting Services. Please refer to Appendix for details on the review of the Environmental Report and attachments including recommendations.

Our Consultation Department has emphasized that environmental protection and sustainability is an integral component of the future of the Curve Lake First Nation. Working with Curve Lake to develop project concept, design, planning, assessment, potential and actual impacts, monitoring, etc. are necessary steps in our process. All plans and activities must be viewed through the lens of environmental protection and sustainability. These requirements ensure that Curve Lake First Nation's interests and rights are being protected within our territory; that we are able to protect the ability to exercise our rights as a people – physically, culturally, and spiritually; that we are able to foster sovereignty, cultural identity, and sustainable succession. This is central to all relationships being progressed with various regulators and proponents.



Phone: 705.657.8045 Fax: 705.657.8708 www.curvelakefirstnation.ca

Curve Lake First Nation is the steward and caretaker of the lands and waters within our territory in perpetuity, as we have been for thousands of years, and we have an obligation to continue to steadfastly maintain this responsibility to ensure their health and integrity for generations to come. Protection, conservation, and sustainable collaborative management are priorities for Curve Lake First Nation.

Curve Lake's vision statement must be central to development in the territory: "Upon the foundation of community values and vision that promotes and preserves our relationship with mother earth, which has defined and will continue to define our identity and culture as Anishnaabe People, the Consultation Department will build and secure the framework for our First Nation lands by putting into place ways and laws that will provide both the protection and the freedom for each person, their family, and the whole community to fulfill their potential. Each way and law will be given the consideration to its importance for our next seven generations."

We thank you, your team, and Enbridge for working with us to understand and incorporate our comments into this Project. We thank you for providing us with capacity to do these reviews. We look forward to continuing our relationship building effort over the coming years.

We do this work to uphold our responsibilities to care for the earth and waters, for our people, our nation, and for all our relations. Our foundational belief is balance; our values and principles are built upon the respect, care, and nurturing of all life as part of an interconnected whole and necessary for the balance and harmony required for Mino-Bimaadiziwin now and for future generations.

Sincerely,

Francis Chua Support to CLFN Consultation Department

On behalf of Dr. Julie Kapyrka and Kaitlin Hill, Lands & Resources Consultation Liaisons, CLFN

CC:

Chief Emily Whetung, Curve Lake First Nation
Katie Young-Haddlesey, Chief Operating Officer, CLFN
Julie Kapyrka, Lands & Resources Consultation Liaison, CLFN
Kaitlin Hill, Lands & Resources Consultation Liaison, CLFN
Gary Pritchard, Principal, Indigenous Conservation Ecologist, 4 Directions of Conservation Consulting
Services



Phone: 705.657.8045 Fax: 705.657.8708 www.curvelakefirstnation.ca

Appendix A Review and Recommendations for the Selwyn Community Expansion Project: Environmental Report and attachments May 11, 2022

Attn: Julie Kapyrka and Kaitlin Hill Consultation Department Curve Lake First Nation 22 Winookeeda Road, Curve Lake ON KOL1RO P: (705) 657-8045

CC: Francis Chua

RE: Enbridge ~ Selwyn Community Expansion Project, Environmental Report-Indigenous Input and Review

Dear Dr. Kapyrka and Ms. Hill,

4 Directions is pleased to present to you, our review and recommendations of the document provided by Stantec Consulting Ltd. (Stantec) to Curve Lake First Nation (CLFN) on behalf of the Enbridge Gas Inc. (Enbridge) as part of their regulatory consultation obligations and permitting process for the Selwyn Community Expansion Project (SCEP).

The report received is entitled:

- Addressed to Chief Emily Whetung, Selwyn Community Expansion Project Notice of Study Commencement and Virtual Information Session. January 24th, 2022. 3 pages.
- Addressed to Chief Emily Whetung, Initial Summary Statement- SCEP. January 20, 2022. 3 pages.
- c) Stantec-Selwyn Community Expansion Project-Virtual Information Secession and Transcripts.
- d) Selwyn Community Expansion Project: Environmental Report. Prepared by: Stantec Consulting Inc. Prepared for Enbridge Gas Inc. April 1, 2022. 385 pages.

The focused attention of this review and commenting, 4 Directions will be examining or asking questions on items or references with greatest potential to create impacts to Indigenous Rights and Title. Comments will be divided amongst 5 sections:

- General Questions or Comments to Issues Raised within the Context of Reporting,
- Indigenous Worldview and Cultural Representation,
- Technical Accuracy within the Approach,
- IV. Concerns From Site Visit and
- V. Outcomes and Recommendations.

1. General Questions or Issues Raised within the Context of Reporting

 Addressed to Chief Emily Whetung, Selwyn Community Expansion Project Notice of Study Commencement and Virtual Information Session. January 24th, 2022. 3 pages.

Enbridge needs to be aware on their diction, how they present themselves and information to the community and its elected officials. Enbridge should not be using the following terms or expressions:

- Potential interest, and
- Seeking information (this implies colonization of taking without a mutual beneficial relationship).

Enbridge needs to remember they are seeking guidance and consent to initiate a project where the First Nation community still lives without the basic infrastructure of the surrounding townships. It is hard to consent to projects where Settlers are only benefiting.

Q1.: A question of this proposed work and other works near to CLFN, is how is it going to benefit the members of CLFN? Is there any project planning to have natural gas come to the community? CLFN members primarily use wood and electric sources for heating.

Q2.: Was this meeting for CLFN only or was this open to the public community as well?

b) Addressed to Chief Emily Whetung, Initial Summary Statement- SCEP. January 20, 2022. 3 pages.

No comment.

c) Stantec-Selwyn Community Expansion Project-Virtual Information Secession and Transcripts.

These are not the ancestral lands of the Huron-Wendat. This confirms that Stantec lacks basic knowledge of the Indigenous People of this region. How can a Settler group do a land/treaty acknowledgement then go on and state it's the land of someone else?

ACTION: Stantec needs to redact this statement and apologize to the WTFN. Since this is a reoccurring problem created by Stantec on behalf of Enbridge, it has now elevated this to a formal grievance against this work and must be circulated to all parties involved.

Stantec should review the 2018 public apology given by the province to WTFN.

Action: Engagement comes before Consultation, Stantec should be made aware of their error.

 A lot of the work to date in merely information sharing and not active engagement or consultation.

Action: Since these are routine issues created by Stantec, it is highly recommended that their project team, Enbridge and CLFN meet to discuss their routine mistakes, get it on record and start a healing/learning journey for them.

 Selwyn Community Expansion Project: Environmental Report. Prepared by: Stantec Consulting Inc. Prepared for Enbridge Gas Inc. April 1, 2022. 385 pages.

Action: (Page i) Please do not include a land acknowledgement if you cannot do it right. This is further insult to the Rights holders of the treaty. Regardless, of what the Settler Government is advising Enbridge on, directions should be coming from the Rights holders and the Signatory of the Treaty.

Action: (Page ii) Engagement comes before Consultation, Stantec should be made aware of their error.

Q3: (p1.3) Are rights holders being referred to as stakeholders in the opening sentence?

Statement: (p 2.1) "We also recognize that each potentially affected Indigenous community has unique conditions and needs and that the process followed may not satisfy the "duty to consult" component from an Indigenous community's perspective. To demonstrate that we respect this view, we will use the term "engagement" throughout the remainder of this Report when we refer to seeking input from Indigenous communities."

It is unclear the point or meaning of this statement? Please allow the First Nation community to determine if the duty to consult is impacted or the process moving forward will be created with their worldview, laws, and governance.



Q4: (p 2.1) Please define/clarify whose "issues will be feasibly resolved?" Is it the rights holders or the non-rights holders/Settler Stakeholder?

Section 2.2.1- Identifying Indigenous Communities

In the past, Enbridge has used the excuse that the community list is provided by the regulators. It has been corrected several times by the rights holders on this area to Enbridge. Collectively, both Enbridge and the various provincial regulators are accountable for this act of colonial denial, suppression of the rights holders and incorrect understanding of reconciliation. Canadians know certain acts of colonialism is wrong and this violation is no different. However, it is excused by proponents because all parties hide behind each other and the regulator.

Currently, the Kawartha Nishnawbe and the Huron-Wendat Nation do not have any rights or the ability to comment on the Williams Treaty Settlement Area. This misrepresentation of rights allotted to Indigenous communities and groups will also be documented under the grievances section of this report. Enbridge needs to work with and empower the rights holders to educate the ill-informed Settler governments.

2. Indigenous Worldview and Cultural Representation

There were no Indigenous worldviews or knowledge systems used in the creation of the environmental reports. The opinions of what was CLFN or Michi Saagiig views was only partially correct, expressed in past correspondence with Enbridge.

Action: Given the approximation to CLFN, a detailed Indigenous knowledge study (IKS) is required to protect the cultural identity of the landscape. 4 Directions' knowledge of the area the proposed works has the potential to disrupt cultural keystone species such as a variety of nesting raptors, spawning fish populations, resident fish populations, turtles, amphibians, and species at risk.

- There is a concern of noise from construction on nesting osprey populations. Even though they are on nesting platforms and not treed nests, CLFN grants them protection under their rights where Settler policy falls short at their protection.
- There is commitment to conduct a IKS in June of 2022

Action: Additional environmental studies may be required after the completion of the Indigenous knowledge study. Inadvertently, further offsetting or compensation may be required to CLFN to reverse the alteration or limitation of harvesting rights to the area by the proposed construction or site alterations.

Impacts to <u>baitfish harvesting</u> should be considered for this proposed project.

Statement: Settler databases would not contain the knowledge of rare plants from a CLFN worldview, that information is shared through a mutually beneficial relationship. Rarity of a species is a colonial term, especially in its determination or conservation status, further dialogue is needed so that an Indigenous worldview is acquired for this process.

3. Technical Accuracy with the Approach

Q5: (p 3.7) Please describe the field conditions with photos on December 22, 2021, to delineate boundaries of the watercourses. Were headwater drainage features attempted as well? It seems late in the season to be doing this kind of reconnaissance.

Action: Enbridge and CLFN must develop an Environmental Monitoring Plan that suits the needs of CLFN to ensure cultural longevity during and post construction of this project. Some of the items lacking from this environmental report should be included such as but not limited to:

- · Indigenous Areas of Use,
- Critical season use and protection of all species,

30 Moir Cres, Barrie ON L4N886 (p): (705) 220-1952 (e): gpritchard@4directionsconservation.com



- Critical habitat of all species not only those demeaned rare by Western ideologies,
- Emphasis on Cultural Keystone Species,
- and a Projects Cumulative Impact to an Area (sub-watershed level).

Statement: Designs, project implementations or milestones must account for Indigenous harvesting Rights within the identified features of value. The project schedule will be delineated by Indigenous people and their cultural identity and not solely on Settler based construction timing windows.

Statement: All wetlands identified within the 120 m right of way have a cultural significance and are granted protections through the treaty making process.

Statement: (p 3.24) The statement made by Stantec from the 2018 Kapyraka document is incorrect and not taken in its true context. The Huron-Wendat did not occupy the north shore of Lake Ontario post-contact but were located along the shores of Georgian Bay near the town of Collingwood, Ontario. If they occupied this area as claimed in the report, they would have a treaty with Canada and be a part of the reconciliation process.

Statement: (p 3.29) Section 3.5.12 ~ Indigenous Interests. So where are we? Stantec repeatedly stated the project is in Treaty 20, but here it states the project is in the Gunshot Treaty. This indicates their experts did not know which Indigenous communities had rights to this area or the values of each treaty. Please clarify where the project is situated.

a) Concerns from Site Visit

To date, there has not been any site visits by any members of CLFN or those who work on their behalf.

b) Outcomes and Recommendations

It should be noted that the Michi Saagiig believe all species have a value and right to exist, not only the species at risk. This method of species and environmental management has proven to lead to a decline of species and further degrade the natural environment in their territory. The natural environment needs to be looked at from an ecosystem level or sub watershed level with the exclusion of targeted species. If the land is healthy then those who live in and with it are too.

The following recommendations are made to ensure the protection of Indigenous Rights and to have good faith in the process moving forward:

- All sections of this report need to be addressed in good faith between Enbridge and CLFN to address their (CLFN) level of environmental concern. Enbridge not only needs to communicate this to CLFN but also in a subsequential document outlining a formal response to questions, recommendations or action items arising from this peer review.
- Oral histories and environmental protection of culturally sensitive features such as wetlands should be included within the Environmental Assessment process to ensure that the obligations of Treaty or Inherent Rights to the land are understood and adhered to under Section 35 of the Canadian Constitution.
 - If this is not occurring in practice, then this is another process of colonization by wiping the Indigenous presence from the landscape.
- 3) Since culturally sensitive features are protected in the Treaty's signed by the Michi Saagiig then appropriate environmental buffers should be negotiated with the Rights holders and the ones who grant harm or destruction to the Rights under Section 35 of the Canadian Constitution. This may extend beyond the industry standard.



- Environmental Damages and Contingency: There is no retribution or contingency programing for the potential contamination to the Indigenous Territory and impact to harvesting rights.
- Site restoration and planting designs will require inputs from CLFN using Indigenous Knowledge Systems.
- 6) Understanding or minimizing the impacts to amphibian populations with emphasis on bullfrog and green frog populations since there are a traditional food source of the Michi Saagiig and are still used to this day.
- 7) CLFN objective is to ensure that any construction activity within their territory are continuously and proactively monitored that prevents harmful impacts of deleterious substance (such as sediment and silts) from getting into local receiving streams.
 Site Inspections and Ecological Construction Monitoring is a critical component of any construction project. Most site inspections focus on sediment control and may not include assessing impacts on

project. Most site inspections focus on sediment control and may not include assessing impacts on other significant features such as wetlands, fish habitat. Monitoring stations need to be developed and assessed based on potential pathways by which the project can induce harm to the environment. A detailed site-specific monitoring plan will need to be generate and implemented with CLFN and the project team, and then submitted to the regulatory agencies as part of the proponent's compliance monitoring and Duty to Consult obligations.

Examples of monitoring activities included but not limited to the following:

- Contractor Education
- Erosion and Sediment Control Measures
- Noise monitoring
- Wildlife Exclusion and Protection Measures from ROW and work areas
- Nesting Turtle Monitoring and Salvage-Turtle rescues in this area have happened as late as December 5th. This will be done by CLFN.
- Long-term Natural Heritage Monitoring
 - Wetlands
 - Surface water
 - o Woodlots
 - o Nesting bird
 - o Amphibians and Reptiles
 - o Buffer placement
 - Groundwater
 - o Stream health
 - Wildlife corridor and connectivity
- CLFN has the right to add to this list of requirements at any time but should approached the proponent in the spirit of reconciliation.

Closing

I trust that this review and summary of the environmental documents will help you and the proponent work collaboratively together through the next steps and the regulatory review process. If you have any questions, please do not hesitate to contact me at (705) 220-1952.

Miigwetch,

Gary Pritchard, BSc., EP., CERP.

Principal, Indigenous Conservation Ecologist 4 Directions of Conservation Consulting Services (e): <u>spritchard@4directionsconservation.com</u> (p): (705) 220.1952

Line Item 5.48

Selwyn Community Expansion Project ("Project") – Enbridge Gas Inc.'s Responses to Curve Lake First Nation

Table 1: Enbridge Gas Inc. (Enbridge) Responses to Curve Lake First Nation's comments on the Environmental Report for the Project					
Item	CLFN Comments	Enbridge responses			
Responses to Curve Lake First Nation's (CLFN) Comments on the Environmental Report					
General Questi	ons or Issues Raised within the Context of Reporting				
1.	Comments: Addressed to Chief Emily Whetung, Selwyn Community Expansion Project Notice of Study Commencement and Virtual Information Session. January 24th, 2022. 3 pages. Enbridge needs to be aware on their diction, how they present themselves and information to the community and its elected officials. Enbridge should not be using the following terms or expressions: Potential interest, and Seeking information (this implies colonization of taking without a mutual beneficial relationship).	Enbridge recognizes the importance of respectful communication and appreciates the guidance provided by CLFN regarding the phrases that have been used in Enbridge communications.			
	Enbridge needs to remember they are seeking guidance and consent to initiate a Project where the First Nation community still lives without the basic infrastructure of the surrounding townships. It is hard to consent to Projects where Settlers are only benefiting.				
2.	Question: A question of this proposed work and other works near to CLFN, is how is it going to benefit the members of CLFN? Is there any Project planning to have natural gas come to the community? CLFN members primarily use wood and electric sources for heating.	Enbridge would be happy to discuss potential work opportunities associated with the Project and other Projects in the area with CLFN. Enbridge was pleased to see the Government of Ontario's Budget reiterate its ongoing commitment to expanding access to reliable, affordable natural gas for more communities across Ontario. At this time, details for future program outreach have not been determined and may occur in the fall months. We will document your community's interest in Phase 3 of the program and will keep in touch, as we learn more. Enbridge looks forward to working with Indigenous communities and the Government of Ontario to expand access to natural gas across Ontario			
3.	Question: Was this meeting for CLFN only or was this open to the public community as well?	The virtual open house for the Project was available to the public, as well as CLFN. Enbridge appreciates the time CLFN has taken to meet one-on-one with Enbridge representatives to discuss the Project, including CLFN's involvement in the traditional land use study. Enbridge			

		would be pleased to have further meetings with CLFN to discuss the Project.
4.	Comment: Selwyn Community Expansion Project- Virtual Information Secession and Transcripts. These are not the ancestral lands of the Huron-Wendat. This confirms that Stantec lacks basic knowledge of the Indigenous People of this region. How can a Settler group do a land/treaty acknowledgement then go on and state it's the land of someone else?	Thank you for your comments. We welcome any additional recommendations with respect to land acknowledgements and would be pleased to set up a meeting with CLFN representatives to discuss land acknowledgements as well as any other matters arising from our responses to CLFN's comments on the Environmental Report.
5.	Action: Stantec needs to redact this statement and apologize to the WTFN. Since this is a reoccurring problem created by Stantec on behalf of Enbridge, it has now elevated this to a formal grievance against this work and must be circulated to all parties involved. Stantec should review the 2018 public apology given by the province to WTFN.	Enbridge would be pleased to arrange a meeting with CLFN representatives and Enbridge and Stantec to discuss land acknowledgements, including any concerns the referenced statement may have caused.
6.	Action: Engagement comes before Consultation, Stantec should be made aware of their error. • A lot of the work to date in merely information sharing and not active engagement or consultation.	Thank you for your comment. Stantec has been provided with a copy of your comments. Enbridge acknowledges that there are always opportunities to improve reporting and presentation of information. Most importantly, Enbridge has committed to forthright and sincere consultation with Indigenous Peoples about Enbridge's projects and operations through processes that seek to achieve early and meaningful engagement so input can help define our projects that may occur on lands traditionally used by Indigenous Peoples. We always welcome the chance to improve our approach and truly value the knowledge sharing CLFN has facilitated. We would welcome additional meetings with CLFN representatives to discuss our responses to CLFN's comments as well as any outstanding concerns with the Project.
7.	Action: Since these are routine issues created by Stantec, it is highly recommended that their Project team, Enbridge and CLFN meet to discuss their routine mistakes, get it on record and start a healing/learning journey for them.	Enbridge is interested in meeting with CLFN to discuss CLFN's concerns. Enbridge is open to bringing all parties together to discuss how we can learn from the knowledge shared on this Project and future projects.
8.	Selwyn Community Expansion Project: Environmental Report. Prepared by: Stantec Consulting Inc. Prepared for Enbridge Gas Inc. April 1, 2022. 385 pages.	Thank you for your comments. As noted above, we welcome any additional recommendations with respect to land acknowledgements and would be pleased to set up a meeting with CLFN representatives to

	•	
	Action: (Page i) Please do not include a land acknowledgement if you cannot do it right. This is further insult to the Rights holders of the treaty. Regardless, of what the Settler Government is advising Enbridge on, directions should be coming from the Rights holders and the Signatory of the Treaty.	discuss land acknowledgements as well as any other matters arising from our responses to CLFN's comments on the Environmental Report.
9.	Action: (Page ii) Engagement comes before Consultation, Stantec should be made aware of their error.	Thank you for your comment. Stantec has been provided with a copy of your comments. Enbridge acknowledges that there are always opportunities to improve reporting and presentation of information. Most importantly, Enbridge has committed to forthright and sincere consultation with Indigenous Peoples about Enbridge's projects and operations through processes that seek to achieve early and meaningful engagement so input can help define our projects that may occur on lands traditionally used by Indigenous Peoples. We always welcome the chance to improve our approach and truly value the knowledge sharing CLFN has facilitated. We would welcome additional meetings with CLFN representatives to discuss our responses to CLFN's comments as well as any outstanding concerns with the Project.
10.	Question: (p1.3) Are rights holders being referred to as stakeholders in the opening sentence?	The Environmental Report does not refer to rights holders as stakeholders. To clarify, in the Report, stakeholders are defined as agencies, municipalities, interest groups, third party utility owners and operators, the public, and those that are considered surrounding landowners. Indigenous communities and rights holders are not included in the Report's definition of stakeholders. In section 2.2 of the Report "Identifying interested and potentially affected parties", Stantec writes "as part of the consultation and engagement process, Indigenous and stakeholder Contact Lists (including Agency, Municipal, and Interest Groups, Third-Party Utility Owners/Operators, and directly impacted and surrounding landowners), were developed."
	Statement: (p 2.1) "We also recognize that each potentially affected Indigenous community has unique conditions and needs and that the process followed may not satisfy the "duty to consult" component from an Indigenous community's perspective. To demonstrate that we respect this view, we will use the term "engagement" throughout the remainder of this Report when we refer to seeking input from Indigenous communities." It is unclear the point or meaning of this	Enbridge understands this statement was intended to both explain why the term engagement is used throughout the Report and to recognize an Indigenous community's perspective with respect to the duty to consult. However, Enbridge recognizes CLFN's concerns and has provided Stantec with a copy of these comments and asked Stantec to consider these comments moving forward.

	statement? Please allow the First Nation community to determine if the duty to consult is impacted or the process moving forward will be created with their worldview, laws, and governance.	
11.	Question: (p 2.1) Please define/clarify whose "issues will be feasibly	As the exact phrase "issues will be feasibly resolved" is not present on
	resolved?" Is it the rights holders or the non-rights holders/Settler	page 2.1 of the Environmental Report, we believe the question is
	Stakeholder?	referring to the sentence that reads "summarize issues for resolution
	Section 2.2.1- Identifying Indigenous Communities	and resolve as many issues as feasible". In this sentence, Stantec is
	In the past, Enbridge has used the excuse that the community list is	referring to the objective of the consultation and engagement program
	provided by the regulators. It has been	which is to identify the concerns that Indigenous communities and
	corrected several times by the rights holders on this area to Enbridge.	stakeholders have with the Project and work to address those concerns
	Collectively, both Enbridge and the various	through applying mitigations or modifications to the Project, to the
	provincial regulators are accountable for this act of colonial denial,	extent feasible, given environmental and construction constraints.
	suppression of the rights holders and incorrect	During the Selwyn environmental study, the Enbridge Project Team lead
	understanding of reconciliation. Canadians know certain acts of	consultation with Indigenous communities and Stantec lead
	colonialism is wrong and this violation is no	engagement with stakeholders. It was our common goal during
	different. However, it is excused by proponents because all parties	consultation and engagement, to identify, summarize and address
	hide behind each other and the regulator.	concerns so that they would be properly documented in the
	Currently, the Kawartha Nishnawbe and the Huron-Wendat Nation do	Environmental Report and addressed.
	not have any rights or the ability to	Enbridge will continue to work with Indigenous communities
	comment on the Williams Treaty Settlement Area. This	throughout the Project, beyond the environmental study phase, to
	misrepresentation of rights allotted to Indigenous	address any new or outstanding concerns raised by communities.
	communities and groups will also be documented under the	address any new or outstanding concerns raised by communities.
	grievances section of this report. Enbridge needs to	While Enbridge is required to follow the direction of the MOE, Enbridge
	work with and empower the rights holders to educate the ill-informed	will note CLFN's concerns and provide them to the MOE so that they
	Settler governments.	may be considered when delineating future consultation obligations.
Indigenous Wor	dview and Cultural Representation	
1.	Action: Given the approximation to CLFN, a detailed Indigenous	Enbridge had the opportunity to complete an Indigenous knowledge
	knowledge study (IKS) is required to protect the cultural identity of	study with CLFN. We look forward to integrating this knowledge into
	the landscape. 4 Directions' knowledge of the area the proposed	the Project to protect the cultural identity of the landscape.
	works has the potential to disrupt cultural keystone species such as a	Osprey nests were noted during the recent IKS and Enbridge looks
	variety of nesting raptors, spawning fish populations, resident fish	forward to discussing specific mitigation measures linked to these
	populations, turtles, amphibians, and species at risk.	observations with CLEN
	There is a concern of noise from construction on nesting osprey	observations with CEIN.
	populations. Even though they are on nesting platforms and not treed	In Appendix D of the Environmental Report, Significant Wildlife Habitat
	nests, CLFN grants them protection under their rights where Settler	(SWH) for Osprey is noted as being potentially present within the Study
	policy falls short at their protection.	Area. This was supplemented with breeding bird surveys that took

	There is commitment to conduct a IKS in June of 2022	place in June and July 2022. The results of these surveys will be shared with CLFN for review and comment, once available.
		Mitigation measures for Wildlife, Wildlife Habitat and Species at Risk, including birds, are included in Table 5.1 "Wildlife Habitat, Wildlife, and Species at Risk, Section 3.4.3."
		Enbridge will be completing additional field studies (as required), including Stage 2 archaeological assessment, Butternut Health Assessments, and bat exit surveys, and will be incorporating mitigation measures into the Environmental Protection Plan for the Project ("EPP"). CLFN will have an opportunity to participate in these field studies, if desired.
2.	Action: Additional environmental studies may be required after the completion of the Indigenous knowledge study. Inadvertently, further offsetting or compensation may be required to CLFN to reverse the alteration or limitation of harvesting rights to the area by the	The Project is not anticipated to impact fisheries (including bait fishing harvesting) as there are no proposed in-water works. Enbridge will maintain a 30 m setback from fisheries resources during construction as installation will occur via HDD.
	proposed construction or site alterations. • Impacts to baitfish harvesting should be considered for this proposed Project.	Mitigation and contingency measures for aquatic species and aquatic habitats are noted in Table 5.1 under the Aquatics Resources (Section 3.4.1) row and contingency measures for watercourse sedimentation are provided in Section 7.2.3 Watercourse Sedimentation.
		Enbridge welcomes additional knowledge on baitfish and how we can implement mitigation measures surrounding the harvesting season.
3.	Statement: Settler databases would not contain the knowledge of rare plants from a CLFN worldview, that information is shared through a mutually beneficial relationship. Rarity of a species is a colonial term, especially in its determination or conservation status, further dialogue is needed so that an Indigenous worldview is acquired for this process.	We appreciate the information gathered during the IKS and CLFN's knowledge sharing to better inform this aspect of the Project. Enbridge would like to continue to work with CLFN to further understand CLFN's cultural values and understanding of the natural world. Moreover, Enbridge would welcome the opportunity to work with CLFN to understand and better incorporate Indigenous worldviews and/or knowledge systems into the relevant aspects of this Project, including furthering its understanding of impacts to rare plants and animals.

		Mitigation measures for vegetation are included in Table 5.1 "Forest and Vegetative Cover, Section 3.4.2."
Technical Acc	uracy with the Approach	
1.	Question: (p 3.7) Please describe the field conditions with photos on December 22, 2021, to delineate boundaries of the watercourses. Were headwater drainage features attempted as well? It seems late in the season to be doing this kind of reconnaissance	Page 3.7 of the ER indicates the following: "A reconnaissance assessment of the line occurred during winter conditions with minor snow cover on December 22, 2021. The purpose of the site investigation was to:
		 Confirm existing watercourse crossings along the PR and the potential for aquatic resources. Determine whether any additional watercourse crossings exist along the PR, other than those identified in the NDMNRF databases."
		Generally, the reconnaissance site visit occurred during snow-free and partially frozen conditions (see Photos below). Some minor snow accumulations occurred during the end of the site visit.



		Due to the time of year the reconnaissance assessment occurred, Stantec limited the scope to ground truth locations of watercourses based on background conditions and locating any additional watercourses that were not previously mapped. No further assessment occurred to delineate the boundaries of the watercourse and an assessment of headwater drainage features was not completed. Stantec narrowed the scope to be seasonally appropriate. Stantec will be completing follow-up studies during the appropriate season in 2022. However, please note that watercourses will be crossed by Horizontal Directional Drilling (HDD); therefore, the Project is not anticipated to impact fisheries as there will be no in-water works. HDD is an installation method utilized to significantly limit the potential for impacts to watercourses since no direct impacts to the watercourses are required during installation.
2.	Action: Enbridge and CLFN must develop an Environmental Monitoring Plan that suits the needs of CLFN to ensure cultural longevity during and post construction of this Project. Some of the items lacking from this environmental report should be included such as but not limited to: Indigenous Areas of Use, Critical season use and protection of all species, Critical habitat of all species not only those demeaned rare by Western ideologies, Emphasis on Cultural Keystone Species,	A Cumulative Effects Assessment of the Project is discussed in Section 6.0 of the ER while monitoring and contingency plans are noted in section 7.0 of the ER. In addition, an EPP will be prepared to support field staff to adhere to regulatory requirements, ER commitments as well as mitigation measures and commitments determined through follow-up field work and the consultation program. Enbridge also conducts monitoring at 3-months and 15-months post-construction and generates the respective reports which are submitted
	and a Projects Cumulative Impact to an Area (sub-watershed level).	to the Ontario Energy Board (OEB) as part of Enbridge's compliance with Conditions of Approval for the Project. The scope of these reports is to document any remaining impacts from construction, any additional restoration required to restore these areas, and any exceptional items that came up during construction of the Project. The reports also document any concerns received during construction of the Project and how Enbridge has addressed these concerns. Please note that the proposed Project is underground infrastructure, and it is Enbridge's goal to complete surface reclamation to pre-existing conditions and monitoring will continue until the goal is achieved.

		Should the community have additional recommendations on monitoring, Enbridge welcomes the opportunity to better understand CLFN's environmental priorities, suggestions, and approaches.
3.	Statement: Designs, Project implementations or milestones must account for Indigenous harvesting Rights within the identified features of value. The Project schedule will be delineated by Indigenous people and their cultural identity and not solely on Settler based construction timing windows.	We look forward to integrating the knowledge shared during the IKS into the Project to avoid or mitigate any potential impacts the Project may have on Indigenous harvesting rights.
4.	Statement: All wetlands identified within the 120 m right of way have a cultural significance and are granted protections through the treaty making process.	Wetlands within 500 m of the preferred route (Study Area) were delineated based on available information. Ecological Land Classification (ELC) surveys will be completed during summer 2022 to identify wetlands that are not part of the existing provincial database. Wetlands will be crossed via HDD to minimize disturbances. Enbridge will maximize setbacks from wetlands where possible; however, some surface disturbances to vegetated wetlands may be required which will be reclaimed immediately after construction to achieve the goal of meeting pre-disturbance conditions. No open aquatic habitats will be impacted during construction. Enbridge is interested in discussing with CLFN other proposed mitigation measures to minimize disturbances.
5.	Statement: (p 3.24) The statement made by Stantec from the 2018 Kapyraka document is incorrect and not taken in its true context. The Huron-Wendat did not occupy the north shore of Lake Ontario post- contact but were located along the shores of Georgian Bay near the town of Collingwood, Ontario. If they occupied this area as claimed in the report, they would have a treaty with Canada and be a part of the reconciliation process.	Thank you for your comment. CLFN's views on this matter have been noted and passed on to Stantec.
6.	Statement: (p 3.29) Section 3.5.12 ~ Indigenous Interests. So where are we? Stanter repeatedly stated the Project is in Treaty 20, but here it states the Project is in the Gunshot Treaty. This indicates their experts did not know which Indigenous communities had rights to this area or the values of each treaty. Please clarify where the Project is situated.	The Project is located in Treaty 20. Stantec respectfully acknowledges that an error was made in the ER and a memo will be generated for filing with the OEB to accompany the ER addressing the location of the Project within Treaty 20.
7.	It should be noted that the Michi Saagiig believe all species have a value and right to exist, not only the species at risk. This method of species and environmental management has proven to lead to a decline of species and further degrade the natural environment in their territory. The natural environment needs to be looked at from	Enbridge recognizes the importance of ongoing consultation to ensure the community's Project-related concerns are addressed as appropriate. Enbridge recognizes the need for and commits to ongoing consultation and the protection of culturally sensitive features

an ecosystem level or sub watershed level with the exclusion of targeted species. If the land is healthy then those who live in and with it are too. The following recommendations are made to ensure the protection of Indigenous Rights and to have good faith in the process moving forward:

- All sections of this report need to be addressed in good faith between Enbridge and CLFN to address their (CLFN) level of environmental concern. Enbridge not only needs to communicate this to CLFN but also in a subsequential document outlining a formal response to questions, recommendations or action items arising from this peer review.
- Oral histories and environmental protection of culturally sensitive features such as wetlands should be included within the environmental Assessment process to ensure that the obligations of Treaty or Inherent Rights to the land are understood and adhered to under Section 35 of the Canadian Constitution. If this is not occurring in practice, then this is another process of colonization by wiping the Indigenous presence from the landscape.
- Since culturally sensitive features are protected in the Treaty's signed by the Michi Saagiig then appropriate environmental buffers should be negotiated with the Rights holders and the ones who grant harm or destruction to the Rights under Section 35 of the Canadian Constitution. This may extend beyond the industry standard.
- Environmental Damages and Contingency: There is no retribution or contingency programing for the potential contamination to the Indigenous Territory and impact to harvesting rights.
- Site restoration and planting designs will require inputs from CLFN using Indigenous Knowledge Systems.
- Understanding or minimizing the impacts to amphibian populations with emphasis on bullfrog and green frog populations since there are a traditional food source of the Michi Saagiig and are still used to this day.

- such as wetlands. As such, Enbridge continues to be interested in understanding the conditions of the land from the viewpoint of rights holders; in this case, CLFN. Wetlands have been identified in the ER and mitigation measures can be found in Table 5.1 "Wetlands, Section 3.4.3.". Enbridge looks forward to the IKS to further understand and incorporate information into the Project and to assist with the development of and implementation of additional mitigation measures if required.
- 3- Enbridge acknowledges the importance of protection of culturally sensitive features and encourages CLFN to provide input into recommended buffers for these features, including the basis for the recommendation.
- 4- In relation to potential Project impacts on Aboriginal or Treaty rights, Enbridge continues to be interested in understanding how changes to the natural environment could impact these rights. Enbridge is committed to continuing to engage with CLFN regarding potential Project impacts on rights and how those impacts can be avoided or mitigated as appropriate. As mentioned above, Enbridge also conducts monitoring at 3-months and 15-months post-construction and generates the respective reports which are submitted to the OEB as part of Enbridge's compliance with Conditions of Approval for the Project. The scope of these reports is to document any remaining impacts from construction, any additional restoration required to restore these areas, and any exceptional items that came up during construction of the Project.
- 5- Enbridge would welcome any recommendations regarding reclamation the CLFN may have. Enbridge will consider recommended reclamation measures in the context, including any municipal requirements in relation to municipal road ROW or requirements of private landowners.

 CLFN objective is to ensure that any construction activity within their territory are continuously and proactively monitored that prevents harmful impacts of deleterious substance (such as sediment and silts) from getting into local receiving streams.

Site Inspections and Ecological Construction Monitoring is a critical component of any construction Project. Most site inspections focus on sediment control and may not include assessing impacts on other significant features such as wetlands, fish habitat. Monitoring stations need to be developed and assessed based on potential pathways by which the Project can induce harm to the environment.

A detailed site-specific monitoring plan will need to be generate and implemented with CLFN and the Project team, and then submitted to the regulatory agencies as part of the proponent's compliance monitoring and Duty to Consult obligations.

Examples of monitoring activities included but not limited to the following:

- Contractor Education
- Erosion and Sediment Control Measures
- Noise monitoring
- Wildlife Exclusion and Protection Measures from ROW and work areas
- Nesting Turtle Monitoring and Salvage- Turtle rescues in this area have happened as late as
- December 5th. This will be done by CLFN.
- Long-term Natural Heritage Monitoring
 - Wetlands
 - Surface water
 - Woodlots
 - Nesting bird
 - o Amphibians and Reptiles
 - Buffer placement
 - Groundwater
 - o Stream health
 - o Wildlife corridor and connectivity

- 6- Enbridge acknowledges the importance of reducing potential impacts to amphibian populations including bullfrog and green frog populations since these are a traditional food source of the Michi Saagiig. Construction in aquatic environments that support the life cycle of bullfrog, green frogs and other amphibians will be avoided to reduce the potential impacts to future populations of amphibians. The pipeline will be installed by horizontal directional drilling under these features to reduce and attempt to eliminate effects on the environments that support amphibians.
- 7- An Environmental Inspector (EI) will attend Project construction activities regularly to inspect environmental conditions including erosion and sediment control (ESC) measures, species at risk habitat and aquatic habitat, including watercourses and wetlands. It will be within the scope of the EI to monitor the items outlined in CLFN's comment and other concerns outlined in the ER. The EI will be qualified and properly trained with significant experience related to the mitigation of impacts to sensitive environmental features. In addition, the Project EPP will detail monitoring requirements, including requirements for ESC measures and those matters listed in your comments. Enbridge encourages the CLFN to provide any additional recommendations on monitoring.
- 8- Enbridge recognizes the need for and commits to ongoing consultation. As such, Enbridge continues to be interested in understanding the CLFN's viewpoints on the conditions of the land. Enbridge welcomes the opportunity to better understand CLFN's environmental priorities, suggestions, and approaches.

Filed: 2023-01-18, EB-2022-0156, Exhibit H, Tab 1, Schedule 1, Attachment 6, Page 80 of 127

8. CLFN has the right to add to this list of requirements at any time	
but should approached the proponent in the spirit of	
reconciliation.	

Line item 5.86

Selwyn Community Expansion Project – Curve Lake First Nation Technical Field Memorandum

Table	Table 1: Responses to Curve Lake First Nation (CLFN) Comments			
Table 5	Table 5.1 Potential Impacts and Recommended Mitigation and Protective Measures from the Environmental Report is attached for reference.			
Item	Issue	Recommendation	Response	
1.	4 Directions is concerned with the proximity of the proposed gas line to walleye spawning habitat along the causeway within Chemong Lake (Figure 1).	Proper mitigation measures like buffers and timing windows for walleye spawning should be followed for this project.	Reference: Selwyn Environmental Report, Table 5.1: Potential Impacts and Recommended Mitigation and Protective Measures, Aquatic Resources (Section 3.4.1). The western limit of the proposed pipeline installation is currently	
	Walleye continues to be critical to the Michi Saagiig fishing practices. Any impact on the walleye population within the territory infringes on the Michi Saagiig Treaty Rights		located approximately 500 m from the shoreline of Chemong Lake. No mitigation measures specific to pipeline installation are proposed due to the distance from the shoreline of Chemong Lake.	
	to fish their waters.		Improvements/upgrades to the Bridgenorth Station are required to address an increased load to the system, which is located approximately 80 m from the shoreline of Chemong Lake. Improvements are anticipated to occur entirely within the existing facility with no expansion of the current boundaries required. Erosion and sediment control (ESC) measures will be implemented, as necessary as per the Aquatic Resources (Section 3.4.1) in Table 5.1 of the Environmental Report (ER), to prevent erosion and off-site sedimentation during construction. Since construction limits will not encroach within 80 m of Chemong Lake, no direct impacts are anticipated and therefore, no timing windows are applied to construction activities at Bridgenorth Station. In summary, buffers of 80 m and 500 m will be followed to avoid	
			in summary, buffers of 80 m and 500 m will be followed to avoid impacts to walleye and walleye spawning habitat. No additional mitigation measures are anticipated due to the existing setback/buffers of the Project from the walleye spawning habitat.	
2.	The Miller Creek crossing and subsequent tributaries are of concern for 4 Directions (Figure 2).	There need to be adequate mitigation measures implemented within the Study Area to assuage any impacts to	Reference: Selwyn Environmental Report, Table 5.1: Potential Impacts and Recommended Mitigation and Protective Measures, Aquatic Resources (Section 3.4.1).	
	The creek is a habitat for many fish species important to the Michi Saagiig. Any alteration or destruction to the habitat and	the water crossings and subsequent aquatic species.	Watercourses identified as supporting direct fish habitat are planned to be crossed using horizontal directional drilling (HDD) methods. Therefore, no in-water works will be required and there	



Selwyn Community Expansion Project – Curve Lake First Nation Technical Field Memorandum

its appaire directly infringes on the \$40-bit	will be no direct imposts to the had and be the falling Conduction
its species directly infringes on the Michi Saagiig Treaty Rights to fish their waters.	will be no direct impacts to the bed and banks of Miller Creek and its tributaries. Setback distances for the HDD entry and exit pits will meet the DFO and Enbridge Gas Inc. Agreement related to
	Watercourse Crossings for Pipeline Construction and Maintenance in Ontario.
	HDD crossings reduce the risk of impacts on sensitive habitats and sedimentation in a watercourse and reduce disturbance to the
	riparian zone away from the channel. Fish passage and stream
	flow are also maintained.
	To mitigate potential impacts to aquatic features, inadvertent release mitigation measures have also been developed in the
	unlikely event of a release into a watercourse, as provided in
	Aquatic Resources (Section 3.4.1) of the ER. These include but are
	not limited to:
	Installing appropriate berms, silt fencing, and secondary and time and the second felling
	containment measures (i.e., plastic tarp) around drilling and drilling mud management equipment at both bore
	entry and bore exit locations to contain operational spills.
	Design the directional drill so that drilling slurry pressure
	is reduced and the drilling rate is lowered in porous
	materials to reduce the chance of loss of circulation of the drilling slurry. Maintain smooth operation of the drilling
	string and slurry pumping systems to avoid pressure
	surges.
	Reduce slurry viscosity through appropriate filtering of
	drilled material to reduce the pressure gradient along the
	drill path due to frictional effects. • Continually monitor slurry volumes to enable a quick
	response to any indications of lost circulation.
	Immediately contain any drilling mud that escapes onto
	land and transfer it into an on-site containment system.
	In addition to the items mentioned in the general
	mitigation measures above, the following materials
	should be on hand during drilling operations and



Selwyn Community Expansion Project – Curve Lake First Nation Technical Field Memorandum

	T	1	
			prepared to employ them in the event of a drilling mud
			spill or inadvertent return:
			 Sandbags
			o Straw bales
			 Silt fencing
			 Hdrovac truck
			 T-bar posts and post pounders
			o 5 gallon pails
			o Squeegees
			o Shovels
			 Polyethylene sheeting
			o Culvert
3.	4 Directions is also concerned with the	Regardless of evaluation and	Reference: Selwyn Environmental Report, Table 5.1: Potential
	unevaluated and provincially significant	classification, all wetlands	Impacts and Recommended Mitigation and Protective Measures,
	wetlands (PSW) within the Study Area.	should have adequate	Wetlands (Section 3.4.3) and Aquatic Resources (Section 3.4.1.).
		mitigation measures	
	The PSWs within the Study Area are	implemented to mitigate any	For the Selwyn Community Expansion Project, Enbridge is
	identified as the Snelgrove Brook and the	potential environmental	committed to protecting all wetlands associated with the Project
	Lakefield Complex. All wetlands are	impacts. These mitigation	independent of classification, (PSW and unevaluated wetlands).
	afforded protection under the Treaty Rights	measures must be approved by	Wetlands (PSWs and unevaluated) will be subject to equivalent
	of the Michi Saagiig.	Curve Lake First Nation (CLFN).	protection measures and will be crossed via HDD to limit surface
			disturbances associated with the pipeline installation. A full list of
			the recommended mitigation and protective measures related to
			Wetlands (Section 3.4.3 of the ER) and Aquatic Resources (Section
			3.41.) and are provided in Table 5.1 of the ER.
			Enbridge will establish 30 m setbacks from all wetlands, where
			possible, which were identified during data collection associated
			with the ER and during ecological land classifications (ELC)
			completed in summer 2022. Some disturbances to vegetated
			wetlands may be required which will be reclaimed immediately
			after construction to achieve the goal of meeting pre-disturbance
			conditions. No open aquatic habitats will be impacted during
			construction.
			An Environmental Protection Plan (EPP) will be developed for the
			Project which will detail construction activities and provide specific
			mitigation measures for the protection of wetlands. The EPP will
			·



Selwyn Community Expansion Project – Curve Lake First Nation Technical Field Memorandum

	include Environmental Alignment Sheets which will detail the boundaries of the temporary workspaces (TWS) in proximity to all wetlands. The EPP will include a suite of detailed environmental mitigation measures to reduce the potential for impacts to wetlands including but not limited to: • Erosion and sediment control measures • HDD requirements and contingency measures • Setbacks from wetlands • Sensitive timing windows • Wildlife protection measures • Restoration requirements Enbridge Gas welcomes any additional comments of CLFN on the proposed mitigation measures.
--	---



Line item 5.91

Government Services Building 22 Winookeedaa Road Curve Lake, Ontario K0L1R0



Phone: 705.657.8045 Fax: 705.657.8708 www.curvelakefirstnation.ca

December 13, 2022

Melanie Green
Senior Advisor, Community & Indigenous Engagement, Eastern Region
Enbridge Inc.
Melanie.green@enbridge.com
619-297-4365

Delivered by Email

Dear Ms. Green,

RE: Enbridge Gas Inc. Selwyn Community Expansion Project – Ecological Land Classification, Vegetation Surveys, Breeding Bird Survey and Significant Wildlife Habitat Assessment Memo Review

On behalf of our Consultation Department at Curve Lake First Nation (CLFN), we are writing to provide you with the CLFN review for the Selwyn Community Expansion Project – Ecological Land Classification, Memo. Our Consultation Department has accepted the review and recommendations provided by Gary Pritchard, CEO & Indigenous Conservation Ecologist, 4 Directions of Conservation Consulting Services. Please refer to Appendix A for details.

Our Consultation Department has emphasized that environmental protection and sustainability is an integral component of the future of the Curve Lake First Nation. Working with Curve Lake to develop project concept, design, planning, assessment, potential and actual impacts, monitoring, etc. are necessary steps in our process. All plans and activities must be viewed through the lens of environmental protection and sustainability. These requirements ensure that Curve Lake First Nation's interests and rights are being protected within our territory; that we are able to protect the ability to exercise our rights as a people — physically, culturally, and spiritually; that we are able to foster sovereignty, cultural identity, and sustainable succession. This is central to all relationships being progressed with various regulators and proponents.

Curve Lake First Nation is the steward and caretaker of the lands and waters within our territory in perpetuity, as we have been for thousands of years, and we have an obligation to continue to steadfastly maintain this responsibility to ensure their health and integrity for generations to come. Protection, conservation, and sustainable collaborative management are priorities for Curve Lake First Nation.

Curve Lake's vision statement must be central to development in the territory: "Upon the foundation of community values and vision that promotes and preserves our relationship with mother earth, which has defined and will continue to define our identity and culture as Anishnaabe People, the Consultation Department will build and secure the framework for our First Nation lands by putting into place ways and laws that will provide both the protection and the freedom for each person, their family, and the

Government Services Building 22 Winookeedaa Road Curve Lake, Ontario K0L1R0



Phone: 705.657.8045 Fax: 705.657.8708 www.curvelakefirstnation.ca

whole community to fulfill their potential. Each way and law will be given the consideration to its importance for our next seven generations."

We thank you, your team, and Enbridge for working with us to understand and incorporate our comments into this Project. We thank you for providing us with capacity to do these reviews. We look forward to continuing our relationship building effort over the coming years.

We do this work to uphold our responsibilities to care for the earth and waters, for our people, our nation, and for all our relations. Our foundational belief is balance; our values and principles are built upon the respect, care, and nurturing of all life as part of an interconnected whole and necessary for the balance and harmony required for Mino-Bimaadiziwin now and for future generations.

Sincerely,

On behalf of the Curve Lake First Nation Consultation Department

Gary Pritchard
Representing Curve Lake First Nation
CEO & Indigenous Conservation Ecologist
4 Directions of Conservation Consulting Services

Francis Chua Support to CLFN Consultation Department

CC

Chief Keith Knott, Curve Lake First Nation
Katie Young-Haddlesey, Chief Operating Officer, CLFN
Kaitlin Hill, Lands & Resources Consultation Liaison, CLFN
Tiffany McLellan, Archaeology Program Administrator, CLFN

Government Services Building 22 Winookeedaa Road Curve Lake, Ontario K0L1R0



Phone: 705.657.8045 Fax: 705.657.8708 www.curvelakefirstnation.ca

Appendix A Enbridge Gas Inc. Selwyn Community Expansion Project – Ecological Land Classification, Vegetation Surveys, Breeding Bird Survey and Significant Wildlife Habitat Assessment Memo Review



December 6, 2022

Attn: Consultation Department Curve Lake First Nation 22 Winookeeda Road, Curve Lake ON KOL1RO P: (705) 657-8045

CC: Francis Chua

RE: Enbridge Gas Inc. Selwyn Community Expansion Project – Ecological Land Classification, Vegetation Surveys, Breeding Bird Survey and Significant Wildlife Habitat Assessment Memo Review

4 Directions File No: 22-205A

- 4 Directions of Conservation Consulting Services (4 Directions) is pleased to present our review and recommendations regarding documents prepared by Stantec. These documents were presented to Curve Lake First Nation (CLFN) from Enbridge Gas Inc. (Enbridge) under their Duty to Consult and Accommodate.
- 4 Directions' review of the report, Enbridge Gas Inc. Selwyn Community Expansion Project Ecological Land Classification, Vegetation Surveys, Breeding Bird Survey and Significant Wildlife Habitat Assessment Memo, is broken down into two main sections. Relevant statements, questions and concerns are identified in the following document under their respective headings:
 - Concerns Regarding Michi Saagiig Inherent and Treaty Rights
 - Concerns Regarding the Environment

Although it should be noted that 4 Directions acknowledges that the two above-mentioned topics are inextricably linked, the review has been organized under these section headings for clarity purposes. After these sections, 4 Directions provides a brief summary of identified recommendations for Enbridge, followed by closing remarks.





Background

Enbridge's report, titled Enbridge Gas Inc. Selwyn Community Expansion Project — Ecological Land Classification, Vegetation Surveys, Breeding Bird Survey and Significant Wildlife Habitat Assessment Memo was reviewed under the provided context:

"Enbridge Gas Inc. (Enbridge Gas) is proposing to construct the Selwyn Community

Expansion Project to supply the community in the Township of Selwyn with affordable

natural gas (the "Project"). The Project will involve the construction of up to

approximately 8.4 kilometers (km) of 2- and 6-inch Nominal Pipe Size (NPS) natural gas

pipeline to be located primarily in the road allowance of 8 8th Line. The pipeline will be

installed within the previously disturbed municipal road right-of-way (ROW). The

majority of the temporary workspace (TWS), including laydown area, will be occurring

within previously disturbed land.

To supplement biophysical data compiled as part of the Environmental Report (ER;

Stantec 2022) for the Leave to Construction (LTC) filing, Stantec conducted roadside vegetation and wildlife surveys in 2022 during the planning phases of the Project. The 2022 surveys focused on the installation of the pipeline within the road right-of-way (ROW) and did not include the improvements/upgrades to the Bridgenorth Station, which will be occurring within the existing fenced-in facility with no expansion of the current boundaries required. This memo has been prepared to provide a summary of the vegetation, breeding bird and habitat assessments conducted along the preferred route during spring and summer 2022 as well as proposed mitigation strategies to supplement mitigation measures included in the ER."

(Pg 1, Enbridge Gas Inc. Selwyn Community Expansion Project, 2022).





1.0 Concerns Regarding Michi Saagiig Rights

1.1 Indigenous Knowledge Systems

1.1.1 Statement

There appear to be no Indigenous worldviews or knowledge systems present in the creation of this environmental memorandum. There is no acknowledgement of the 2018 Williams Treaty Settlement, in which the community of CLFN had their Rights reaffirmed, thus changing the scope and focus of Settler land use planning and occupancy.

1.1.1.1 Question

How will Stantec and Enbridge work to uphold the Michi Saagiig Treaty Rights throughout this project?

1.1.1.2 Recommendation

Further referral to references such as the 2018 Williams Treaty Settlement (2018) and the Water Declaration of the First Nations in Ontario (October 2008) will support proponents' understanding of how this project has the potential to infringe upon rightsholders' standing.

1.1.2 Quotation

"An Environmental Protection Plan (EPP) will be drafted in support of the Project
[Selwyn Community Expansion Project]. The EPP will provide construction crews the
required mitigation measures included in this memo and as documented in the ER to
avoid impacts to SAR and SWH."

(Pg 8, Enbridge Gas Inc. Selwyn Community Expansion Project, 2022).





1.1.2.1 Statement

In line with Michi Saagiig Inherent Treaty Rights, the protection of the natural environment is their right and responsibility. This environmental protection plan should encompass this fact and create space for Michi Saagiig to include their own Knowledge.

1.1.2.2 Questions

How is Stantec including the Michi Saagiig in the creation of this environmental protection plan?

How are Michi Saagiig values and knowledge going to be respected and incorporated into this environmental protection plan?

1.1.2.3 Recommendation

This environmental protection plan should be created in conjunction with the Michi Saagiig. The plan should also be shared with CLFN to ensure the cultural identity of the landscape is adequately protected, and their values are included accurately.

1.2 Cultural Keystone Species

1.2.1 Statement

The entire environmental memorandum from Stantec lacks an analysis of potential risks to Michi Saagiig Cultural Keystone Species that are critical to the natural landscape in the territory and to the Michi Saagiig culture. Failure to address these concerns risks infringing on the Rights maintained through the Treaty process.

1.2.1.1 Questions

How will Stantec and Enbridge assess Michi Saagiig Cultural Keystone Species in their environmental reporting?

How will Stantec and Enbridge assess combined environmental risks to the Michi Saagiig culture?





1.2.1.2 Recommendation

Any wildlife observations from both desktop review and field investigations should be screened for those identified as cultural keystone species to the Michi Saagiig. Stantec and Enbridge should assess all potential risks to Michi Saagiig Cultural Keystone Species and, subsequently, the Michi Saagiig culture.

1.2.2 Quotation

"Blanding's Turtle and/or Snapping Turtles may be present in watercourses and wetlands within the ROW. Exclusionary fencing will be installed during construction at areas identified as potential Blanding's Turtle habitat (Category 2). BMPs from OMNRF's (2016) Best Management Practices for Mitigating the Effects of Roads on Amphibians and Reptile Species at Risk in Ontario will be considered when installing exclusionary fencing and an Environmental Inspector will look for signs of turtles (nesting or adults) during construction activities in work areas."

(Pg 8, Enbridge Gas Inc. Selwyn Community Expansion Project, 2022).

1.2.2.1 Statement

Turtles are Cultural Keystone Species of the Michi Saagiig. Mitigation measures for turtles should be put in place and reviewed with the Michi Saagiig. Further, the installation of mitigation measures pertaining to them should be overseen by a representative from CLFN to ensure they are adequately protected.

1.2.2.2 Recommendation

A representative of CLFN should be on-site during the installation of exclusion fencing. Any findings from the environmental inspector during construction should be shared with CLFN.





2.0 Concerns Regarding the Environment

2.1 Protection and Significance of Ecosystems

2.1.1 Quotation

"The vegetation community types are briefly described in Table 2. None of the vegetation communities listed below are considered rare in the province"

(Pg 4, Enbridge Gas Inc. Selwyn Community Expansion Project, 2022).

2.1.1.1 Statement

The significance and rarity of vegetation communities are defined by western science and values; this assessment process is not inclusive of biocultural indicators. According to this memo, wetland communities are not rare or significant. However, all wetlands are afforded protection and significance under the Williams Treaty. Wetlands are culturally important ecosystems that provide medicines and habitats for species. Any alteration, damage or impact to these wetlands, regardless of classification, will impact not only Williams Treaty First Nations Inherent Rights to the landscape but also the landscape in general.

2.1.1.2 Question

Do Stantec and Enbridge recognize and understand the significance of all wetlands to the Michi Saagiig?

2.1.1.3 Recommendation

In the future, since all wetlands are significant under the Williams Treaty, any future proposed sites with wetlands occurring on them or within 120m, regardless of their significance or wetland classification, should also be afforded protection. This protection should include adequate buffer zones, mitigation measures and monitoring plans.





Summary of Recommendations

- Further referral to references such as the 2018 Williams Treaty Settlement (2018) and the Water Declaration of the First Nations in Ontario (October 2008) will support proponents' understanding of how this project has the potential to infringe upon rightsholders' standing.
- Any wildlife observations from desktop review and field investigations should be screened for those
 identified as cultural keystone species to the Michi Saagiig. Stantec and Enbridge should assess all
 potential risks to Michi Saagiig Cultural Keystone Species and, subsequently, the Michi Saagiig culture.
- A representative of CLFN should be on-site during the installation of exclusion fencing. Any findings from the environmental inspector during construction should be shared with CLFN.
- This environmental protection plan should be created in conjunction with the Michi Saagiig. The plan should also be shared with CLFN to ensure the cultural identity of the landscape is adequately protected and that their values are included accurately.
- In the future, since all wetlands are significant under the Williams Treaty, any future proposed sites
 with wetlands occurring on them or within 120m, regardless of their significance or wetland
 classification, should also be afforded protection. This protection should include adequate buffer
 zones, mitigation measures and monitoring plans.
- It should be noted that western constructions of nature often exclude culturally significant spaces. Due
 to colonial violence, many Indigenous peoples could not access their own territory. To address these
 barriers, spaces such as road allowances (which western science does not see as pristine) became
 important places to engage in cultural practices such as gathering and harvesting. Moving forward, all
 spaces, no matter the western characterization of their pristineness, should be screened for cultural
 values.





Closing Remarks

4 Directions staff are generally satisfied with the information provided within the Enbridge Gas Inc. Selwyn Community Expansion Project — Ecological Land Classification, Vegetation Surveys, Breeding Bird Survey and Significant Wildlife Habitat Assessment Memo. As noted in the summary of recommendations, 4 Directions encourages Enbridge to provide further clarity regarding how Indigenous Inherent and Treaty rights are upheld throughout the environmental protection plan and subsequent construction for this project.

We trust that this information aids in your engagement process and the next steps forward. If you have any questions, please do not hesitate to contact us.

Miigwetch,

Hannah Tosello, BSc., MEnvSc. Aquatic Biologist Brodie Schmidt, BAH
Operations Manager
4 Directions of Conservation Consulting

(e): bschmidt@4directionsconservation.com







Works Cited

Chiefs of Ontario. (2008). Water Declaration of the First Nations in Ontario; Chiefs of Ontario: Toronto,

ON, Canada; Available online: http://www.onwa.ca/upload/documents/coo-water-declaration.pdf

Curve Lake First Nation. (2013). Curve Lake First Nation Consultation and Accommodation Standards.

Available at: https://curvelakefirstnation.ca/wp-content/uploads/2021/04/CLFN-Consultation-and-Accommodation-Standards-2016.pdf



Line Item 6.0



Enbridge Ino 603 Kumpf Drive Waterioo, ON N2J 4A4 Canada

Chief Laurie Carr Hiawatha First Nation 431 Hiawatha Line Hiawatha, ON K9J 0E6

Monday, December 13, 2021

Dear Chief Carr.

Re: Notice of the Proposed Selwyn Community Expansion Project

To provide access to natural gas distribution services to the community of Selwyn, Enbridge Gas has identified the need to construct approximately 7 km of Nominal Pipe Size ("NPS") 6-inch High Pressure Polyethylene ("HPPE") natural gas pipeline, approximately 2 km of NPS 2-inch HPPE natural gas pipeline and may also make modifications to an existing station (the "Project"). The proposed facilities are located predominantly within the Township of Selwyn and the Project is proposed to be placed into service as early as Q2 2023.

The Project Study Area and Preliminary Preferred Route proposes to install the NPS 6 HPPE pipeline:1

- tying into the existing Enbridge Gas network on Eighth Line Smith just east of Selwyn Road in Bridgenorth; and
- running north-east for approximately 6.6 km on Eighth Line Smith to Buckhorn Road in Lakefield.

NPS 2 distribution pipelines will be installed within the community of Selwyn on various side streets connecting to Eighth Line Smith. Wherever possible these distribution pipelines will be located within existing road allowances. Subject to final design, the existing Enbridge Gas station located at the intersection Bridge Road and Ward Street in Bridgenorth may be rebuilt to support the additional load, if required.

Where possible, the Project will be located within existing road allowances. Permanent easement and temporary working space and laydown areas may be required, the latter of which is necessary to facilitate the movement and storage of equipment necessary for construction. Enbridge Gas will work with regulators and landowners to identify and secure appropriate working space and easements as required.

Approximate start = LAT:44.39802; LON:-78.37315 Approximate end = LAT:44.41637; LON:-78.29494



Enbridge Ino 603 Kumpf Drive Waterioo, ON N2J 4A4

As part of the planning process for the Project, Enbridge Gas has and will retain an external consulting firm to undertake an Environmental Study of the construction and operation of the Project. The Environmental Study as required by the Ontario Energy Board's (OEB) "Environmental Guidelines for the Location, Construction, and Operation of Hydrocarbon Pipelines and Facilities in Ontario, 7th Edition (2016)".

Enbridge Gas' preliminary work on the Project has identified the following potential authorizations:

Federal Authorizations/Approvals:

- Environment and Climate Change Canada
- Parks Canada

Provincial Authorizations/Approvals:

- Ontario Energy Board
- Infrastructure Ontario
- Ministry of Heritage, Sports, Tourism and Culture Industries
- Ministry of Environment, Conservation and Parks
- Ministry of Energy
- Ministry of Natural Resources and Forestry
- Hydro One
- Ministry of Economic Development, Employment and Infrastructure
- Otonabee Region Conservation Authority

Municipal Authorizations/Approvals:

- Peterborough County
- Township of Selwyn

We would like to consult with your community on the proposed Project. We are interested in your community's feedback, including any suggestions or proposals on avoiding, minimizing or mitigating any potential adverse impacts the Project may have on your Aboriginal or treaty rights.

Enbridge Gas acknowledges that capacity support may be required to enable you to engage in timely technical reviews of documents, participation in field work associated with the Project, and to allow for meaningful consultation. Consistent with our approach on all projects, we are prepared to provide capacity funding to support your team's engagement in relation to the Project.

Enbridge Gas has been delegated the procedural aspects for consultation by the Ministry of Energy on behalf of Ontario. Ministry officials are also available should you wish to contact them directly with any questions or concerns. Please contact:

Amy Gibson Manager, Indigenous Energy Policy Email: amy.gibson@ontario.ca Filed: 2023-01-18, EB-2022-0156, Exhibit H, Tab 1, Schedule 1, Attachment 6, Page 99 of 127



Enbridge Ino 603 Kumpf Drive Waterioo, ON N2J 4A4 Canada

Unit 77 Grenville St. 6th Floor Toronto, ON M7A 1B3

We would like to set up a meeting to discuss the Project with you to provide you with an opportunity to express any questions or concerns you have. Please feel free to contact me at matthew.cheqahno@enbridge.com or 519-502-3570 so we can set up a time to meet. You may also provide me with any feedback you may have regarding the Project in writing by January 14, 2022, if possible.

Chi-miigwetch,

Matthew Chegahno

Advisor, Community & Indigenous Engagement, Eastern Region

Enbridge Inc. 519-502-3570

Matthew.chegahno@enbridge.com

Line Item 6.14

From: Sean Davison <sdavison@hiawathafn.ca> Sent: Wednesday, August 17, 2022 2:55 PM To: Melanie Green <Melanie.Green@enbridge.com>

Cc: Francis M. Chua <francis@francischua.com>; Gary Pritchard <gpritchard@4directionsconservation.com>

Subject: [External] All things Enbridge

CAUTION! EXTERNAL SENDER

Were you expecting this email? TAKE A CLOSER LOOK. Is the sender legitimate?

DO NOT click links or open attachments unless you are 100% sure that the email is safe.

Good afternoon Mel.

I hope you are having a fantastic day so far. I just wanted to send you a quick email to let you know that I/HFN haven't forgotten about you or the projects that are going on. The internal backlog on my end unfortunately isn't going away as quickly as I had thought. Hopefully we get another body in the department soon to help out.

Can I assume anything being sent to HFN has also gone to Curve Lake, Francis and Gary?

I briefly spoke to Gary earlier this morning. If Gary has already provided comments/reviews on projects you are also waiting to hear back from me on, moving forward please include Garys review/comments for Hiawatha so things aren't delayed on your end. I would be asking Gary to do our reviews anyway if I were more up to date with things. Gary/Francis am I saying this properly?

Of course if there's anything over and above you need, feel free to reach out as you have and I will do my best to get back to you asap. Hopefully this can expedite things for the time being.

Sean

Miigwech;

Sean Davison Lands and Resource Consultation 431 Hiawatha Line Hiawatha First Nation, ON K9J 0E6 705-295-4421 EXT# 215



Enbridge Ino 603 Kumpf Drive Waterioo, ON N2J 4A4 Canada

Louis Lesage, Director of the Nionwentsio Office Huron Wendat Nation 255 place Chef Michel Laveau Wendake, QC G0A 4V0

Monday, December 13, 2021

Dear Louis Lesage,

Re: Notice of the Proposed Selwyn Community Expansion Project

To provide access to natural gas distribution services to the community of Selwyn, Enbridge Gas has identified the need to construct approximately 7 km of Nominal Pipe Size ("NPS") 6-inch High Pressure Polyethylene ("HPPE") natural gas pipeline, approximately 2 km of NPS 2-inch HPPE natural gas pipeline and may also make modifications to an existing station (the "Project"). The proposed facilities are located predominantly within the Township of Selwyn and the Project is proposed to be placed into service as early as Q2 2023.

The Project Study Area and Preliminary Preferred Route proposes to install the NPS 6 HPPE pipeline:1

- tying into the existing Enbridge Gas network on Eighth Line Smith just east of Selwyn Road in Bridgenorth; and
- running north-east for approximately 6.6 km on Eighth Line Smith to Buckhorn Road in Lakefield.

NPS 2 distribution pipelines will be installed within the community of Selwyn on various side streets connecting to Eighth Line Smith. Wherever possible these distribution pipelines will be located within existing road allowances. Subject to final design, the existing Enbridge Gas station located at the intersection Bridge Road and Ward Street in Bridgenorth may be rebuilt to support the additional load, if required.

Where possible, the Project will be located within existing road allowances. Permanent easement and temporary working space and laydown areas may be required, the latter of which is necessary to facilitate the movement and storage of equipment necessary for construction. Enbridge Gas will work with regulators and landowners to identify and secure appropriate working space and easements as required.

Approximate start = LAT:44.39802; LON:-78.37315 Approximate end = LAT:44.41637; LON:-78.29494



Enbridge Ino 603 Kumpf Drive Waterioo, ON N2J 4A4

As part of the planning process for the Project, Enbridge Gas has and will retain an external consulting firm to undertake an Environmental Study of the construction and operation of the Project. The Environmental Study as required by the Ontario Energy Board's (OEB) "Environmental Guidelines for the Location, Construction, and Operation of Hydrocarbon Pipelines and Facilities in Ontario, 7th Edition (2016)".

Enbridge Gas' preliminary work on the Project has identified the following potential authorizations:

Federal Authorizations/Approvals:

- Environment and Climate Change Canada
- Parks Canada

Provincial Authorizations/Approvals:

- Ontario Energy Board
- Infrastructure Ontario
- Ministry of Heritage, Sports, Tourism and Culture Industries
- Ministry of Environment, Conservation and Parks
- Ministry of Energy
- Ministry of Natural Resources and Forestry
- Hydro One
- Ministry of Economic Development, Employment and Infrastructure
- Otonabee Region Conservation Authority

Municipal Authorizations/Approvals:

- Peterborough County
- Township of Selwyn

We would like to consult with your community on the proposed Project. We are interested in your community's feedback, including any suggestions or proposals on avoiding, minimizing or mitigating any potential adverse impacts the Project may have on your Aboriginal or treaty rights.

Enbridge Gas acknowledges that capacity support may be required to enable you to engage in timely technical reviews of documents, participation in field work associated with the Project, and to allow for meaningful consultation. Consistent with our approach on all projects, we are prepared to provide capacity funding to support your team's engagement in relation to the Project.

Enbridge Gas has been delegated the procedural aspects for consultation by the Ministry of Energy on behalf of Ontario. Ministry officials are also available should you wish to contact them directly with any questions or concerns. Please contact:

Amy Gibson Manager, Indigenous Energy Policy Email: amy.gibson@ontario.ca Filed: 2023-01-18, EB-2022-0156, Exhibit H, Tab 1, Schedule 1, Attachment 6, Page 103 of 127



Enbridge Ino 603 Kumpf Drive Waterioo, ON N2J 4A4 Canada

Unit 77 Grenville St. 6th Floor Toronto, ON M7A 1B3

We would like to set up a meeting to discuss the Project with you to provide you with an opportunity to express any questions or concerns you have. Please feel free to contact me at matthew.cheqahno@enbridge.com or 519-502-3570 so we can set up a time to meet. You may also provide me with any feedback you may have regarding the Project in writing by January 14, 2022, if possible.

Chi-miigwetch,

Matthew Chegahno

Advisor, Community & Indigenous Engagement, Eastern Region

Enbridge Inc. 519-502-3570

Matthew.chegahno@enbridge.com

Line Item 8.0



Enbridge Ino 603 Kumpf Drive Waterioo, ON N2J 4A4 Canada

Chief Kris Nahrhang Kawartha Nishnawbe 257 Big Cedar Lake Road Big Cedar, ON K0L 2H0

Monday, December 13, 2021

Dear Chief Nahrhang,

Re: Notice of the Proposed Selwyn Community Expansion Project

To provide access to natural gas distribution services to the community of Selwyn, Enbridge Gas has identified the need to construct approximately 7 km of Nominal Pipe Size ("NPS") 6-inch High Pressure Polyethylene ("HPPE") natural gas pipeline, approximately 2 km of NPS 2-inch HPPE natural gas pipeline and may also make modifications to an existing station (the "Project"). The proposed facilities are located predominantly within the Township of Selwyn and the Project is proposed to be placed into service as early as Q2 2023.

The Project Study Area and Preliminary Preferred Route proposes to install the NPS 6 HPPE pipeline:1

- tying into the existing Enbridge Gas network on Eighth Line Smith just east of Selwyn Road in Bridgenorth; and
- running north-east for approximately 6.6 km on Eighth Line Smith to Buckhorn Road in Lakefield.

NPS 2 distribution pipelines will be installed within the community of Selwyn on various side streets connecting to Eighth Line Smith. Wherever possible these distribution pipelines will be located within existing road allowances. Subject to final design, the existing Enbridge Gas station located at the intersection Bridge Road and Ward Street in Bridgenorth may be rebuilt to support the additional load, if required.

Where possible, the Project will be located within existing road allowances. Permanent easement and temporary working space and laydown areas may be required, the latter of which is necessary to facilitate the movement and storage of equipment necessary for construction. Enbridge Gas will work with regulators and landowners to identify and secure appropriate working space and easements as required.

Approximate start = LAT:44.39802; LON:-78.37315 Approximate end = LAT:44.41637; LON:-78.29494

Filed: 2023-01-18, EB-2022-0156, Exhibit H, Tab 1, Schedule 1, Attachment 6, Page 105 of 127



Enbridge Ino 603 Kumpf Drive Waterioo, ON N2J 4A4

As part of the planning process for the Project, Enbridge Gas has and will retain an external consulting firm to undertake an Environmental Study of the construction and operation of the Project. The Environmental Study as required by the Ontario Energy Board's (OEB) "Environmental Guidelines for the Location, Construction, and Operation of Hydrocarbon Pipelines and Facilities in Ontario, 7th Edition (2016)".

Enbridge Gas' preliminary work on the Project has identified the following potential authorizations:

Federal Authorizations/Approvals:

- Environment and Climate Change Canada
- Parks Canada

Provincial Authorizations/Approvals:

- Ontario Energy Board
- Infrastructure Ontario
- Ministry of Heritage, Sports, Tourism and Culture Industries
- Ministry of Environment, Conservation and Parks
- Ministry of Energy
- Ministry of Natural Resources and Forestry
- Hydro One
- · Ministry of Economic Development, Employment and Infrastructure
- Otonabee Region Conservation Authority

Municipal Authorizations/Approvals:

- · Peterborough County
- Township of Selwyn

We would like to consult with your community on the proposed Project. We are interested in your community's feedback, including any suggestions or proposals on avoiding, minimizing or mitigating any potential adverse impacts the Project may have on your Aboriginal or treaty rights.

Enbridge Gas acknowledges that capacity support may be required to enable you to engage in timely technical reviews of documents, participation in field work associated with the Project, and to allow for meaningful consultation. Consistent with our approach on all projects, we are prepared to provide capacity funding to support your team's engagement in relation to the Project.

Enbridge Gas has been delegated the procedural aspects for consultation by the Ministry of Energy on behalf of Ontario. Ministry officials are also available should you wish to contact them directly with any questions or concerns. Please contact:

Amy Gibson Manager, Indigenous Energy Policy Email: amy.gibson@ontario.ca Filed: 2023-01-18, EB-2022-0156, Exhibit H, Tab 1, Schedule 1, Attachment 6, Page 106 of 127



Enbridge Ino 603 Kumpf Drive Waterioo, ON N2J 4A4 Canada

Unit 77 Grenville St. 6th Floor Toronto, ON M7A 1B3

We would like to set up a meeting to discuss the Project with you to provide you with an opportunity to express any questions or concerns you have. Please feel free to contact me at maithew.chegahno@enbridge.com or 519-502-3570 so we can set up a time to meet. You may also provide me with any feedback you may have regarding the Project in writing by January 14, 2022, if possible.

Chi-miigwetch,

Matthew Chegahno

Advisor, Community & Indigenous Engagement, Eastern Region

Enbridge Inc. 519-502-3570

Matthew.chegahno@enbridge.com

Line Item 9.0



Enbridge Ino 603 Kumpf Drive Waterioo, ON N2J 4A4 Canada

Chief Kelly LaRocca Mississaugas of Scugog Island First Nation 22521 Island Road, RR#5 Port Perry, ON L9L 1B6

Monday, December 13, 2021

Dear Chief LaRocca.

Re: Notice of the Proposed Selwyn Community Expansion Project

To provide access to natural gas distribution services to the community of Selwyn, Enbridge Gas has identified the need to construct approximately 7 km of Nominal Pipe Size ("NPS") 6-inch High Pressure Polyethylene ("HPPE") natural gas pipeline, approximately 2 km of NPS 2-inch HPPE natural gas pipeline and may also make modifications to an existing station (the "Project"). The proposed facilities are located predominantly within the Township of Selwyn and the Project is proposed to be placed into service as early as Q2 2023.

The Project Study Area and Preliminary Preferred Route proposes to install the NPS 6 HPPE pipeline:1

- tying into the existing Enbridge Gas network on Eighth Line Smith just east of Selwyn Road in Bridgenorth; and
- running north-east for approximately 6.6 km on Eighth Line Smith to Buckhorn Road in Lakefield.

NPS 2 distribution pipelines will be installed within the community of Selwyn on various side streets connecting to Eighth Line Smith. Wherever possible these distribution pipelines will be located within existing road allowances. Subject to final design, the existing Enbridge Gas station located at the intersection Bridge Road and Ward Street in Bridgenorth may be rebuilt to support the additional load, if required.

Where possible, the Project will be located within existing road allowances. Permanent easement and temporary working space and laydown areas may be required, the latter of which is necessary to facilitate the movement and storage of equipment necessary for construction. Enbridge Gas will work with regulators and landowners to identify and secure appropriate working space and easements as required.

Approximate start = LAT:44.39802; LON:-78.37315 Approximate end = LAT:44.41637; LON:-78.29494



Enbridge Ino 603 Kumpf Drive Waterioo, ON N2J 4A4 Canada

As part of the planning process for the Project, Enbridge Gas has and will retain an external consulting firm to undertake an Environmental Study of the construction and operation of the Project. The Environmental Study as required by the Ontario Energy Board's (OEB) "Environmental Guidelines for the Location, Construction, and Operation of Hydrocarbon Pipelines and Facilities in Ontario, 7th Edition (2016)".

Enbridge Gas' preliminary work on the Project has identified the following potential authorizations:

Federal Authorizations/Approvals:

- Environment and Climate Change Canada
- Parks Canada

Provincial Authorizations/Approvals:

- Ontario Energy Board
- Infrastructure Ontario
- · Ministry of Heritage, Sports, Tourism and Culture Industries
- Ministry of Environment, Conservation and Parks
- Ministry of Energy
- Ministry of Natural Resources and Forestry
- Hydro One
- Ministry of Economic Development, Employment and Infrastructure
- Otonabee Region Conservation Authority

Municipal Authorizations/Approvals:

- Peterborough County
- Township of Selwyn

We would like to consult with your community on the proposed Project. We are interested in your community's feedback, including any suggestions or proposals on avoiding, minimizing or mitigating any potential adverse impacts the Project may have on your Aboriginal or treaty rights.

Enbridge Gas acknowledges that capacity support may be required to enable you to engage in timely technical reviews of documents, participation in field work associated with the Project, and to allow for meaningful consultation. Consistent with our approach on all projects, we are prepared to provide capacity funding to support your team's engagement in relation to the Project.

Enbridge Gas has been delegated the procedural aspects for consultation by the Ministry of Energy on behalf of Ontario. Ministry officials are also available should you wish to contact them directly with any questions or concerns. Please contact:

Amy Gibson Manager, Indigenous Energy Policy Email: amy.gibson@ontario.ca Filed: 2023-01-18, EB-2022-0156, Exhibit H, Tab 1, Schedule 1, Attachment 6, Page 109 of 127



Enbridge Ino 603 Kumpf Drive Waterioo, ON N2J 4A4 Canada

Unit 77 Grenville St. 6th Floor Toronto, ON M7A 1B3

We would like to set up a meeting to discuss the Project with you to provide you with an opportunity to express any questions or concerns you have. Please feel free to contact me at matthew.cheqahno@enbridge.com or 519-502-3570 so we can set up a time to meet. You may also provide me with any feedback you may have regarding the Project in writing by January 14, 2022, if possible.

Chi-miigwetch,

Matthew Chegahno

Advisor, Community & Indigenous Engagement, Eastern Region

Enbridge Inc. 519-502-3570

Matthew.chegahno@enbridge.com

Line item attachment 9.26

Melanie Green, C.E.T Senior Advisor, Community & Indigenous Engagement, Eastern Region Enbridge Inc. melanie.green@enbridge.com

Re: Selwyn Community Expansion Project Draft Environmental and Stage 1 Archeological Reports.

Enbridge Project Team,

The Mississaugas of Scugog Island First Nation (MSIFN) have reviewed the full Environmental Report (ER) for the Selwyn Community Expansion project, dated April 1, 2022. Our comments are contained below (Table 1).

We have also reviewed the Stage 1 Archeological Assessment, with comments as follows.

Archeological Comments

MSIFN acknowledges that Enbridge Gas says it is proposing to construct a pipeline to supply the community of the Township of Selwyn with natural gas.

- MSIFN acknowledges that Enbridge Gas says the proposed Project may impact Treaty and Aboriginal rights and traditional
 uses, including aboriginal archaeological resources.
- MSIFN acknowledges that the findings in the Stage 1 Archaeological Assessment indicate:
 - Approximately 66.4% of the Study Area retains potential for the identification of Indigenous and Euro-Canadian archaeological resources.
 - A Stage 2 archaeological assessment is required for any portion of the Project's anticipated construction which impacts an area of archaeological potential.
 - A Stage 2 archaeological assessment is not required for any portion of the Project's anticipated construction which
 impacts an area of low to no archaeological potential.

- A subsequent Stage 2 archaeological will provide recommendations for further assessment, protection, and mitigation
 of archaeological resources.
- Where feasible for the project, archaeological sites that are determined to retain further cultural heritage value and
 interest should be mitigated in whole or in part by avoidance and protection/preservation measures.
- Where avoidance and protection/preservation measures are not feasible, archaeological resources may be mitigated in whole or in part by excavation.
- For Indigenous archaeological resources retaining further cultural heritage value or interest and which may be subject
 to impact by the Project, Stage 3 archaeological and Stage 4 archaeological mitigation options will be evaluated in
 discussions with interested Indigenous communities.
- MSIFN requests the opportunity to review and comment on a subsequent Stage 2 archaeological assessment for any portion of
 the Project's anticipated construction which impacts an area of archaeological potential, and any Stage 3 or Stage 4
 archaeological reports.
- MSIFN also intends to participate in discussions with Enbridge Gas and its consultants for any Stage 3 archaeological and Stage 4 archaeological mitigation options.
- MSIFN will require archaeological study review capacity funding for reviewing any Stage 3 or Stage 4 archaeological reports and participating in any discussions.

Environmental Comments

Table 1. Environmental Report Commentary

Reference Text from ER	Comment
1.2.3 The Environmental Report	In MSIFN's comments on the Haldimand Shores Community Expansion
	Project, we noted concerns regarding methane emissions from Enbridge's
The environmental study has relied on technically	operations and infrastructure. Enbridge responded regarding carbon
sound and consistently applied procedures that are	intensity, but did not address our concern about methane. This response
replicable and transparent.	also cited Enbridge's target for a 35% reduction in carbon intensity by
	2030, which goes against scientific advice provided by the
The ER, which documents the environmental study, will	Intergovernmental Panel on Climate Change (IPCC) sixth assessment
form the foundation for future environmental	report. The IPCC report is very clear that it is imperative for emissions to
management activities related to the Project.	peak no later than 2025, and reduce by half no later than 2030.
	Since the noted comments were provided, the federal government released
	the Emissions Reduction Plan for 2030. This plan includes at least a 75%
	reduction in methane from oil and gas operations by 2030, substantiated by
	the fact that methane has over 80 times the warming potential of carbon
	dioxide over a 20-year period. Note that we had previously cited the
	warming potential of methane at 25 times that of carbon, which is over a
	100-year period. The 20-year period more accurately reflects the
	immediate consequences of the climate crisis on our communities.
	There is not a single mention of "methane", "carbon dioxide", or
	"greenhouse gas" within the ER text. This is extremely concerning
	considering that methane gas (i.e., "natural" gas) has impacts on all
	relatives. For example, methane oxidizes to become a major source of
	the contract of the contract o

		ground-level ozone ¹ , which has negative impacts on all living relatives ^{2, 3,} ⁴
		Given that we know the climate crisis disproportionately impacts Indigenous Nations and all relatives, can Enbridge please outline what steps are being taken to result in meaningful and urgent reductions of both methane and carbon dioxide that align with scientific recommendations to maintain a liveable climate? Enbridge's failure to consider emissions in relation to globally recognized science on climate change and its impacts on all relatives raises questions of legitimacy to the claim that the environmental report was based on "technically sound" procedures.
Table 1.1:	The proposed method for pipeline	This statement indicates that there will not be an impact of the project on
Summary of	water crossings (i.e., horizontal	fish and fish habitat, which is contrary to the following text, provided in
Potential	directional drilling) will likely not	Table 5.1 - Potential Impacts and Recommended Mitigation and Protective
Environmental	require authorization provided	Measures, page 68.
Permit and	measures to avoid causing a HADD	
Approval	 "the harmful alteration, 	"Watercourse crossings are proposed to be completed by HDD; however,
Requirements	disruption or destruction of fish habitat" – of fish habitat are	there exists the potential to affect fish directly through impacts on water quality (erosion, sedimentation, and accidental spills), disruption and
Review and authorization	followed during construction.	harassment (vibration and noise), and loss of habitat. Indirect impacts include restrictions to habitat use and fish passage. Long-term impacts can
under the		include changes to habitat such as substrate, increased erosion potential, loss of in-stream cover and riparian shading."

¹ Sarofim, M. C., Waldhoff, S. T., & Anenberg, S. C. (2017). Valuing the ozone-related health benefits of methane emission controls. Environmental and Resource Economics, 66(1), 45-63. https://doi.org/10.1007/s10640-015-9937-6

² Sicard, P., Anav, A., De Marco, A., & Paoletti, E. (2017). Projected global ground-level ozone impacts on vegetation under different emission and climate scenarios. Atmospheric Chemistry and Physics, 17(19), 12177-12196. https://doi.org/10.5194/acp-17-12177-2017

³ Agathokleous, E., Feng, Z., Oksanen, E., Sicard, P., Wang, Q., Saitanis, C. J., ... & Paoletti, E. (2020). Ozone affects plant, insect, and soil microbial communities: A threat to terrestrial ecosystems and biodiversity. Science Advances, 6(33), eabc1176. https://doi.org/10.1126/sciadv.abc1176

⁴ Fuhrer, J., Val Martin, M., Mills, G., Heald, C. L., Harmens, H., Hayes, F., ... & Ashmore, M. R. (2016). Current and future ozone risks to global terrestrial biodiversity and ecosystem processes. Ecology and evolution, 6(24), 8785-8799. https://doi.org/10.1002/ece3.2568

Fisheries Act,1985		Can Enbridge please outline specifically how HDD will prevent any HADD on fish and fish habitat, and what correspondence has occurred with the DFO on this matter?
		Further, the above-referenced Table 5.1 notes that "The two watercourses along the PR that are regulated by ORCA will be crossed using the HDD method." Please ensure that MSIFN is provided with any Conservation Authority permit applications for review.
2.2.1 Identifying	In addition to those communities	We appreciate Enbridge ensuring that all Williams Treaties First Nations
Indigenous Communities	outlined in the Letter of Delegation for the Project, Enbridge Gas also included the following communities in the Projects consultation and	were included in the Project consultation and engagement program, and encourage Enbridge to continue with this approach for all projects that fall within Williams Treaties Territory.
	engagement program: • Beausoleil First Nation (Christian Island) • Chippewas of Georgina Island	
25.7.1	Chippewas of Rama First Nation	The state of the s
2.5.1 Indigenous Input	MSIFN, on January 15, 2022, advised they had no comments on	The January 15 th email was in relation to a general overview of the project, and MSIFN to acknowledge receipt of the letter, and although no
•	the Project at the time.	comments were available on the notification, we asked to be kept up to date with the project status. Please amend this statement to note the following:
		MSIFN, on January 15, 2022, advised they had no comments on the Project at the time, but asked to be kept up to date with project status, including any changes.
3.3.2.	The topography of the Study Area	Since sandy soils are prominent in the study area, we encourage Enbridge
Physiography	tends to be gently rolling along the	to carefully consider the potential for contaminants to preferentially travel
and Surficial	PR draining towards Chemong	along the pipeline route. Section 3.5.9 of the ER notes three potential
Geology	Lake on the far western portion of the PR and to Katchewanooka Lake	contaminated sites along the route, but these concerns also include the
	ine FK ana io Kaichewanooka Lake	potential for contamination to be introduced through pipeline works (e.g.,

	along the rest of the PR. The Study Area traverses the Peterborough Drumlin Field and crosses loamy to sandy drumlinized till plains with isolated areas of till moraines, sand plains, peat and muck and sand/gravel eskers (Chapman and Putnam 2007). Surficial geology mapping (OGS 2011) is generally consistent with the physiographic landforms and indicates sandy silt to silt sand till over most of the surrounding area, with the Study Area also crossing coarse-textured glaciolacustrine and ice contact stratified sand and gravel deposits and isolated areas of organic deposits.	diesel fuel). MSIFN must be provided with detailed monitoring and mitigation/contingency plans for if any contaminant travel occurs.
3.4.1.1 Methods Field	A reconnaissance assessment of the line occurred during winter conditions with minor snow cover	Given that this field investigation happened under snow cover and during the winter months, we are concerned about the potential for intermittent watercourses to have been missed in the ER studies. This includes
Investigations	on December 22, 2021. The purpose of the site investigation was to: • Confirm existing watercourse crossings along the PR and the	headwater drainage features. There is only one mention of "headwater" in the ER, on Page 2 of Appendix D (page 304 of the ER). This mention simply cites criteria for Significant Wildlife Habitat following provincial guidelines.
	potential for aquatic resources. • Determine whether any additional watercourse crossings exist along the PR, other than those identified in the NDMNRF databases.	Please outline what assessments will occur to determine potential impacts on headwaters as a result of the project.

3.4.2 Forest and Vegetation Cover	Lowlands, including rich floodplain forests, contain green ash (Fraxinus pennsylvanica), silver maple (Acer saccharinum), red maple (Acer rubrum), eastern white cedar (Thuja occidentalis), yellow birch (Betula alleghaniensis), balsam fir (Abies balsamea), and black ash (Fraxinus nigra) (Crins 2009).	Please note that impacts on the endangered black ash are of importance to MSIFN. The provincial decision to delay protections for this relative is contradictory to the best available evidence. The species is protected under the federal <i>Species at Risk Act</i> , and every effort must be made to prevent impacts on this relative.
3.4.3 Wetlands	A review of LIO (2022a) natural heritage mapping indicated that 2 Provincially Significant Wetlands (PSWs) and a mosaic of other unevaluated wetlands occur within the Study Area (Appendix C, Figure C-2). The PSWs within the Study Area are identified as Snelgrove Brook and the Lakefield Complex.	Please note that unevaluated wetlands should be considered to be equal to Provincially Significant Wetlands if evaluation is not to occur. Impacts on unevaluated wetlands cannot be justified as a result of their "unevaluated" status, which merely represents a data gap, not a biophysical condition.
3.4.4.1 Significant Wildlife Habitat Rare Vegetation Communities or Specialized Habitat for Wildlife	Rare vegetation communities or specialized habitats are defined as separate components of SWH. Rare vegetation communities are habitats that are considered rare or uncommon in the ecoregion, as defined in the SWH Criteria Schedules (NDMNRF 2015). These habitats may support wildlife species that are considered significant. Specialized habitats are microhabitats that are critical to some wildlife species. Review of the NHIC (NDMNRF 2021) database	Please outline what surveys will be completed to determine if SWH is present within the study area. If SWH is present, the impacts of ground-level ozone from fugitive methane emissions must be considered in the impact analysis. Please refer to the above comment on the impacts of ground level ozone on all living relatives, which includes vegetation communities.

	did not identify any rare vegetation communities or specialized habitats within the Study Area; however, candidate SWH for these components may be present within the Study Area.	
3.4.4.1 Significant Wildlife Habitat Habitat for Species of Conservation Concern	Based on this review, 19 wildlife species of conservation concern have ranges that overlap the Study Area, including 4 species of reptiles, 1 species of amphibian, 12 species of breeding birds, and 2 species of invertebrates.	The provided lists of Terrestrial Species of Conservation Concern (Table 3.3) and Terrestrial Species at Risk (Table 3.4) note that both reptiles and amphibians have potential habitat present in the study area. This is extremely concerning, as reptiles and amphibians are greatly impacted by existing activities within our territory (e.g., road mortality) and are especially vulnerable to the impacts of the climate crisis (e.g., temperature-dependent sex-selection can lead to skewed sex ratios and reduced population viability as a result of warmer conditions).
3.4.4.2 Species at Risk	Based on this review, 20 threatened and endangered species have ranges that overlap the Study Area, including 2 species of reptile, 9 species of breeding birds, 3 species of mammal, 4 species of invertebrates, and 2 species of plants as shown in Table 3.4. Exact locations of species occurrences are not available from these atlases, and the potential for species to be present is limited by	Consistent with the above comment, the presence of sensitive habitat for Species of Conservation Concern raises a need to carefully analyze the impacts of ground-level ozone that results from the oxidization of fugitive methane emissions on these species. As only a single example of the many potential impacts of ozone on the noted SAR and Species of Conservation Concern, amphibian feeding behaviour can be depressed as a result of ozone exposure ⁵ . Ozone impacts on Species of Conservation Concern must be carefully analysed.
	habitat suitability and availability. Therefore, the identified species recorded from these atlases may not occur in the Study Area.	

⁵ Mautz, W. J., & Dohm, M. R. (2004). Respiratory and behavioral effects of ozone on a lizard and a frog. Comparative Biochemistry and Physiology Part A: Molecular & Integrative Physiology, 139(3), 371-377. https://doi.org/10.1016/j.cbpb.2004.10.004

3.5.11 Built
Heritage
Resources and
Cultural
Heritage
Landscapes

The MHSTCI Criteria for Evaluating Potential for Built Heritage Resources and Cultural Heritage Landscapes (the Checklist) was completed for the Study Area. The Checklist is used to identify protected and potential cultural heritage resources in the Study Area and make recommendations for future work, as appropriate. The Checklist completed for the Project identified two indicators of cultural heritage value or interest (CHVI) in the Study Area. Results of the Checklist are included in Table 3.9 and the completed Checklist is included in Appendix F.

Can Enbridge please clarify if Indigenous Cultural Heritage Landscapes have been specifically considered? Cultural heritage landscapes are mentioned, but there is no elaboration on these in relation to Indigenous communities. The following Provincial Policy Statement (2020) definition of a "Cultural Heritage Landscape" (emphasis is ours) is especially relevant:

"Means a defined geographical area that may have been modified by human activity and is identified as having cultural heritage value or interest by a community, including an Indigenous community. The area may include features such as buildings, structures, spaces, views, archaeological sites or natural elements that are valued together for their interrelationship, meaning or association. Cultural heritage landscapes may be properties that have been determined to have cultural heritage value or interest under the Ontario Heritage Act, or have been included on federal and/or international registers, and/or protected through official plan, zoning by-law, or other land use planning mechanisms."

Wildlife Habitat, Wildlife, and Species at Risk Section 3.4.3

Shallow marshes, ponds or watercourses identified within the Study Area may have the potential to provide habitat for Blanding's Turtle or other turtle SOCC. Regulatory requirements for Blanding's Turtle are at the discretion of the MECP, with recommended mitigation measures outlined below.

- Implement ESC measures as outlined in this table to protect turtle habitat (wetlands).
- Exclusion fencing (e.g., silt fence) should be erected on both sides of

The use of silt fencing is unlikely to be sufficient for effectively excluding reptiles and amphibians from work areas. The impacts of road mortality on reptile and amphibian populations within the study area are immense, and must be prioritized.

We encourage Enbridge to investigate more effective means of fencing, and at minimum, any fencing that is used must be examined daily for any rips or breaches that would allow reptiles and amphibians to move beyond it into an area where they may be harmed or killed. Daily silt fence monitoring should include daily logging of silt fence rips and breaches, and repairs, so that project personnel can determine weak points and continually reinforce silt fences for full function.

Appropriate paths must also be provided to allow herpetofauna to move between the habitats that are critical for their various life cycle events.

	the road prior to activities occurring during the active season (e.g., April 1 – September 30) in areas identified as having turtles (30 m for SOCC species, 250 m for Blanding's turtle) or as being high potential, such as stream/river crossings, lake shores, ponds, wetlands, dips or valleys between rock outcrops, wetted ditches	
	connected to natural water features. • Exclusion fencing should be installed prior to the sensitive nesting season (May 1 and June 30) if activities are anticipated to occur throughout this period to prevent turtles from entering and/or nesting; or pre-screening can be completed to avoid nests if work must begin during nesting season. • No heavy machinery should be permitted on the shoulder of the road past the exclusion fencing to prevent compaction and prevent destruction of nests and habitat. • Where possible, restrict	
6.0	construction activities within 30 m of a nesting site. Spatial	The spatial and temporal boundaries used in this cumulative effects
CUMULATIVE	To make assumptions about the magnitude and probability of	assessment are insufficient and are contrary to widely recognized evidence.

EFFECTS ASSESSMENT

effects, an approximate 100 m boundary around the PR was used for the cumulative effects assessment. The 100 m boundary has been found, through previous experience with pipeline construction, to be appropriate for the most commonly encountered net effects.

Temporal

The temporal boundaries for the cumulative effects assessment reflect the nature and timing of project activities, and the availability of information surrounding future projects with a high probability of proceeding. The project schedule identifies three key milestone activities:

- 1. ER and technical design 2022
- 2. Construction Q4 of 2022
- 3. Operation and Maintenance 2023 to 2073*

*Fifty years of operation is used as an assumption, although the pipeline may be operational beyond fifty years.

Based upon these milestone activities, two time periods were selected for evaluation: Q4 of 2022 to 2023 and 2028. The years 2022 For example, the project is likely to have impacts on landscape connectivity of species that travel well over 100 m.

Looking at cumulative impacts only since 2022 fails to recognize the large and widespread colonial impacts of development on MSIFN's territory. The devastating outcomes of the failure to recognize impacts since colonization should not be understated, as evidenced by the recent Blueberry River First Nation court case, where Justice Burke noted that the cumulative impacts of development had been equal to a "death by a thousand cuts" for the First Nation.

We request that Enbridge expand the spatial scale of this cumulative effects assessment to consider the landscape-level impacts of this project, and expand the temporal scale to consider impacts against an earlier baseline.

	and 2023 were selected to represent the construction period, and the year 2028 was selected to represent the operation and maintenance period. Forecasting beyond 2028 increases the uncertainty in predicting whether projects will proceed, and the effects associated with these projects.	
Enbridge Gas Inc. Selwyn Community Expansion Project - Indigenous Communities Contact List - PAGE 112	Michael Thomas Mississaugas of Scugog Island First Nation Community Consultation Specialist 22521 Island Road, RR#5 Port Perry ON L9L 1B6 905-985-3337, ext. 229 905-985-8828 mthomas@scugogfirstnation.com	Please note that this contact information is outdated. This contact should be replaced with the MSIFN Consultation Office via consultation@scugogfirstnation.com
7.0 MONITORING AND CONTINGENCY PLANS 7.1 MONITORING	Recommendations and commitments made in this ER and other applicable permits and reports should be incorporated into an EPP detailing construction activity. The EPP should also include site and feature specific mitigation. The EPP should become part of the contract specification with the contractor selected to construct the project, as noted in Section 5.8.4 of the OEB Environmental Guidelines (2016).	Please keep MSIFN up to date with the drafting of the Environmental Protection Plan (EPP). Enbridge Gas should provide the EPP to MSIFN and other interested WTFNs for review and comment several weeks prior to commencing construction. There may be interest in fielding environmental monitors if deemed necessary by MSIFN leadership.

Selwyn Community Expansion Project ("the Project") - Enbridge Gas Inc. (Enbridge) Responses to Mississauga's of Scugog Island First Nation

Table 1: Enbridge Responses to MSIFN Comments on the Environmental Report			
Item	MSIFN comments	Enbridge responses	
1.2.3 The	In MSIFN's comments on the Haldimand Shores	Enbridge develops Environmental Reports that meet the	
Environmental	Community Expansion Project, we noted concerns	requirements outlined in the Ontario Energy Board's	
Report	regarding methane emissions from Enbridge's	"Environmental Guidelines for Hydrocarbon Pipelines and	
	operations and infrastructure. Enbridge responded	Facilities in Ontario, 2016" (the Guidelines).	
	regarding carbon intensity but did not address our	racinaes in circuito, 2020 the caracines .	
	concern about methane. This response also cited	Enbridge holds Province-wide Environmental Compliance	
	Enbridge's target for a 35% reduction in carbon		
	intensity by 2030, which goes against scientific advice	Approvals (PWECA) which capture air and noise emissions from specific facilities and assets and will include assets	
	provided by the Intergovernmental Panel on Climate	l l	
	Change (IPCC) sixth assessment report. The IPCC	from this Project, as required. These PWECAs are publicly	
	report is very clear that it is imperative for emissions	available and can be found at the following websites:	
	to peak no later than 2025 and reduce by half no later	 https://www.enbridgeontarioeca.ca/ 	
	than 2030.	 https://www.uniongas-airemissionplan.ca/ 	
	Since the noted comments were provided, the federal	In line with the Government of Canada's target to reach	
	government released the Emissions Reduction Plan for	net-zero emissions by 2050, Enbridge announced corporate	
	2030. This plan includes at least a 75% reduction in	ESG targets, which included targets related to reducing GHG	
	methane from oil and gas operations by 2030,	emissions from operations. This includes achieving net-zero	
	substantiated by the fact that methane has over 80	emissions by 2050 and an interim target of a 35% reduction	
	times the warming potential of carbon dioxide over a	in GHG emission intensity by 2030 relative to a 2018 base year.	
	20-year period. Note that we had previously cited the warming potential of methane at 25 times that of	In support of its commitment to reduce GHG emissions	
	carbon, which is over a 100-year period. The 20-year	from its operations, Enbridge Gas is developing and	
	period more accurately reflects the immediate	implementing a scope 1 and 2 GHG emission reduction	
	consequences of the climate crisis on our	strategy. The strategy will identify and assess cost effective	
	communities. There is not a single mention of	emission reduction opportunities. Opportunities have been	
	"methane", "carbon dioxide", or "greenhouse gas"		
	within the ER text. This is extremely concerning	identified over several years through the Asset	
	considering that methane gas (i.e., "natural" gas) has	Management Plan (AMP), updated operating practices,	
	impacts on all relatives. For example, methane	equipment modernization/innovation, compliance with	
	oxidizes to become a major source of	regulatory requirements and corporate initiatives. Going	
	ground-level ozone 1, which has negative impacts on	forward, Enbridge Gas will continue to identify, track and	
	all living relatives 2, 3, 4. Given that we know the	report on emission reduction opportunities using criteria	
	climate crisis disproportionately impacts Indigenous	that effectively balance economics, compliance, safety and	
	Nations and all relatives, can Enbridge please outline	operational reliability.	
	what steps are being taken to result in meaningful and		
	urgent reductions of both methane and carbon		
	dioxide that align with scientific recommendations to		
	maintain a live able climate? Enbridge's failure to		
	consider emissions in relation to globally recognized		
	science on climate change and its impacts on all		
	relatives raises questions of legitimacy to the claim		
	that the environmental report was based on		
	"technically sound" procedures.		
Table 1.1:	The proposed method for pipeline water crossings (i.e.,	HDD is the preferred method of pipeline installation across	
Summary of	horizontal directional drilling) will likely not require	watercourses since disturbance to the bed and banks of the	
Potential	authorization provided measures to avoid causing a	watercourses is not required. Furthermore, using the HDD	
Environmental	HADD - "the harmful alteration, disruption or	technique to cross watercourses minimizes but does not	
Permit and	destruction of fish habitat" – of fish habitat are	eliminate potential impacts to fish and fish habitat as	
Approval	followed during construction.	mentioned in Table 5.1 of the ER.	
Requirements			
	This statement indicates that there will not be an	DFO and Enbridge Gas Inc. entered into a memorandum of	
Review and	impact of the project on fish and fish habitat, which is	understanding (MOU) Agreement (March 2022) related to	
authorization	contrary to the following text, provided in Table 5.1 -	Watercourse Crossings for Pipeline Construction and	
under the	Potential Impacts and Recommended Mitigation and	Maintenance in Ontario. The Purpose/objectives/expected	
Fisheries Act, 1985	Protective Measures, page 68. "Watercourse crossings	outcomes of the agreement were intended to:	
	are proposed to be completed by HDD; however, there exists the potential to affect fish directly through	a What are the first and first are first and first are f	
	impacts on water quality (erosion, sedimentation, and	 "Help ensure that fish and fish habitat, as defined under the Fisheries Act and Species at Risk Act and 	
	accidental spills), disruption and harassment (vibration	related policies, are considered during the planning,	
	accounted spins, disreption and narassment Maration	resolve policies, are considered during the planning.	

include restrictions to habitat use and fish passage. Long-term impacts can include changes to habitat such as substrate, increased erosion potential, loss of in-stream cover and riparian shading." Can Enbridge please outline specifically how HDD will prevent any HADD on fish and fish habitat, and what correspondence has occurred with the DFO on this matter? Further, the above-referenced Table 3.1 notes that "The two watercourses along the PR that are regulated by ORCA will be crossed using the HDD method." Please ensure that MSIFN is provided with any Conservation Authority permit applications for review.	review, approval and monitoring of pipeline construction and maintenance activities in the Province of Ontario. Increase certainty, consistency, efficiency and effectiveness in the conservation, protection and enhancement of fish and fish habitat in Ontario according to the provisions of the relevant federal legislation, regulations, policies and programs. In part this will be accomplished following the process outlined in Annex 1. Facilitate compliance by Enbridge Gas Inc. with the Fisheries Act and Species at Risk Act and in cases where required, assist with attaining the necessary DFO approvals that are required before construction can begin." The project will implement the measures as outlined in the MOU to minimize potential HADD to fish and fish habitat from occurring. Enbridge Gas will provide the MISIFN with any Conservation Authority permit applications related to these crossings.
In addition to those communities outlined in the Letter of Delegation for the Project, Enbridge Gas also included the following communities in the Projects consultation and engagement program: - Beausoleil First Nation (Christian Island) - Chippewas of Georgina Island - Chippewas of Rama First Nation We appreciate Enbridge ensuring that all Williams Treaties First Nations were included in the Project consultation and engagement program and encourage Enbridge to continue with this approach for all projects that fall within Williams Treaties Territory.	Thank you for these comments.
MSIFN, on January 15, 2022, advised they had no comments on the Project at the time. The January 15th email was in relation to a general overview of the project, and MSIFN to acknowledge receipt of the letter, and although no comments were available on the notification, we asked to be kept up to date with the project status. Please amend this statement to note the following: MSIFN, on January 15, 2022, advised they had no comments on the Project at the time, but asked to be kept up to date with project status, including any changes.	The record of consultation will be updated as requested.
The topography of the Study Area tends to be gently rolling along the PR draining towards Chemong Lake on the far western portion of the PR and to Katchewanooka Lake along the rest of the PR. The Study Area traverses the Peterborough Drumlin Field and crosses loomy to sandy drumlinized till plains with isolated areas of till moraines, sand plains, peat and muck and sand/gravel eskers (Chapman and Putnam 2007). Surficial geology mapping (OGS 2011) is generally consistent with the physiographic landforms and indicates sandy silt to silt sand till over most of the surrounding area, with the Study Area also crossing coarse-textured glaciolacustrine and ice contact stratified sand and gravel deposits and isolated areas of organic deposits.	Section 7.2.2 of the ER addresses "Contaminated Sites", in which Enbridge's Suspect Soil Program will be implemented should any contaminated soils be encountered during construction. Section 7.2.5 of the ER addresses "Accidental Spillis" and indicated: "If necessary, the MECP Spills Action Center should be notified at 1-800-268-6060, the local/regional municipality and/or the local Conservation Authority (if required). If requested through consultation, Indigenous communities identified on the Project Contact List should be notified of reportable spills."
	Long-term impacts can include changes to habitat such as substrate, increased erosion potential, loss of in-stream cover and riparian shading." Can Enbridge please outline specifically how HDD will prevent any HADD on fish and fish habitat, and what correspondence has occurred with the DFO on this matter? Further, the above-referenced Table 3.1 notes that "The two watercourses along the PR that are regulated by ORCA will be crossed using the HDD method." Please ensure that MSIFN is provided with any Conservation Authority permit applications for review. In addition to those communities outlined in the Letter of Delegation for the Project, Enbridge Gas also included the following communities in the Projects consultation and engagement program: Beausoleil First Nation (Christian Island) Chippewas of Georgina Island Chippewas of Rama First Nation We appreciate Enbridge ensuring that all Williams Treaties First Nations were included in the Project consultation and engagement program and encourage Enbridge to continue with this approach for all projects that fall within Williams Treaties Territory. MSIFN, on January 13, 2022, advised they had no comments on the Project at the time. The January 15th email was in relation to a general overview of the project, and MSIFN to acknowledge receipt of the letter, and although no comments were available on the notification, we asked to be kept up to date with the project status. Please amend this statement to note the following: MSIFN, on January 15, 2022, advised they had no comments were available on the notification, we asked to be kept up to date with the project status. Please amend this statement to note the following: MSIFN, on January 15, 2022, advised they had no comments were available on the notification, on each of the PR and to Kotchewanooka Lake along the rest of the PR. The Study Area traverses the Peterborough Drumiin Field and crosses loamy to sandy drumiinized till plains with isolated areas of till moraines, sand plains, peat and muck and sand/grav

	for contaminants to preferentially travel along the pipeline route. Section 3.5.9 of the ER notes three potential contaminated sites along the route, but these concerns also include the potential for contamination to be introduced through pipeline works (e.g., diezel fuel). MSIFN must be provided with detailed monitoring and mitigation/contingency plans for if any contaminant travel occurs.)	outlined in the ER will be noted in the Environmental Protection Plan (EPP) to inform the project team on where to potentially implement the above noted contingency measures as needed. Furthermore, the APU and subsequent sampling plan will also advise the construction team where contaminated soils exist that will be exposed during construction and an appropriate plan will be prepared regarding the disposal of these soils.
3.4.1.1 Methods Field Investigations	A reconnaissance assessment of the line occurred during winter conditions with minor snow cover on December 22, 2021. The purpose of the site investigation was to: - Confirm existing watercourse crossings along the PR and the potential for aquatic resources. - Determine whether any additional watercourse crossings exist along the PR, other than those identified in the NDMNRF databases. Given that this field investigation happened under snow cover and during the winter months, we are concerned about the potential for intermittent watercourses to have been missed in the ER studies. This includes headwater drainage features. There is only one mention of "headwater" in the ER, on Page 2 of Appendix D (page 304 of the ER). This mention simply cites criteria for Significant Wildlife Habitat following provincial guidelines. Please outline what assessments will occur to determine potential impacts on headwaters as a result of the project.	Enbridge will be completing additional field studies which will delineate Potential headwater drainage features that are located within the project footprint If potential impacts to headwater features identified during surveys cannot be mitigated through mitigation measures provided in Table 5.1 of the ER, additional mitigation measures will be included in the environmental protection plan (EPP) which will be created in support of the project.
3.4.2 Forest and Vegetation Cover	Lowlands, including rich floodplain forests, contain green ash (Fraxinus pennsylvanica), silver maple (Acer saccharinum), red maple (Acer rubrum), eastern white cedar (Thuja occidentalis), yellow birch (Betula alleghaniensis), balsam fir (Abies balsamea), and black ash (Fraxinus nigra) (Crins 2009). Please note that impacts on the endangered black ash are of importance to MSIFN. The provincial decision to delay protections for this relative is contradictory to the best available evidence. The species is protected under the federal Species at Risk Act, and every effort must be made to prevent impacts on this relative. A review of LIO (2022a) natural heritage mapping indicated that 2 Provincially Significant Wetlands occur within the Study Area (Appendix C, Figure C-2). The PSWs within the Study Area are identified as Sneigrove Brook and the Lakefield Complex. Please note that unevaluated wetlands should be considered to be equal to Provincially Significant Wetlands if evaluation is not to occur. Impacts on unevaluated wetlands cannot be justified as a result of their "unevaluated" status, which merely represents a data gap, not a biophysical condition.	Enbridge acknowledges the importance of black ash to MSIFN. Enbridge is committed to avoiding surface disturbance in wetlands where possible to avoid impacts to wetland species including black ash. As requested by MSIFN, identification of black ash will be included in the post ER field surveys. During this time Stantec will identify black ash which may be impacted because of construction. Should there be potential for black ash species to be impacted because of construction, mitigation measures will be implemented in the EPP to reduce potential impacts. Enbridge does not differentiate between PSWs and unevaluated wetlands and therefore approaches protection and mitigation in the same manner
3.4.4.1 Significant Wildlife Habitat Rare Vegetation Communities or Specialized	Rare vegetation communities or specialized habitats are defined as separate components of SWH. Rare vegetation communities are habitats that are considered rare or uncommon in the ecoregion, as defined in the SWH Criteria Schedules (NDMNRF	As mentioned above, Enbridge will be completing additional field studies, which upon completion of the surveys Stantec biologists will be able to determine if and where SWH is present within the project footprint. Mitigation measures

are consistent adipatificant. Specialisad nabilists are microhabits that ear critical to some which specialisad nabilists are microhabits that ear critical to some which specialisad nabilists. Within the 3tudy Area, condicides 2 Markly for these components may be present within the 3tudy Area. If SWH is present within the 3tudy Area. If SWH is present, the impact of pround-level cooner from hughly the impact of pround-level cooner communities. 3.4.4.1 Significant which is present within the study area. If significant within the study area included, which communities considered in the impact analysis. Please refer to the above communities or communities. 3.4.4.1 Significant which is present within the study area. If significant was a provincial form of the study area, including a species of presides of components on concern more required the study area. Including a species of presides of components on concern more required to the study area. This is extremely concerning, as repolles and amphiliants have potential habitat present in the study area. This is extremely concerning, as repolles and amphiliants have potential habitat present in the study area. 3.4.4.2 Species at Risk (Table 3.4) and that both repolled and are especially vulnerable to the impact of the study area. 4. Exact locations of species of concernation of manufacture and analysis are result of room the company's operation are especies by ultimated to the impact of the climate critical e.g., the more trained by present of species of concernation concern relations to a result of room concernation concern and the study area. 4. Exact locations of species of concernation concern must	Habitat for	2015). These habitats may support wildlife species that	will be developed and incorporated into the EPP as
Review of the NINC (NUMNIER 2021) database aid not identify any rear vegetation communities or specialized habitats within the Study Area. Personal contents are provided in the study Area. Please outline what surveys will be completed to determine if SWH is present within the Study area. If SWH is present, the impacts of ground-level assone from furgitive methane emissions must be considered in the impact of ground-level assone from furgitive methane emissions must be considered in the impact analysis. Please refer to the above comment on the impacts of ground-level assone on all living relatives, which includes vegetation communities. 3.4.4.1 Significant Wilesian analysis. Please refer to the above comment on the impacts of ground-level assone on all living relatives, which includes vegetation communities. 3.4.4.1 Significant Subgries of conservation concern more ranges that overrip the Species of Conservation. Concern flow of grounding size, and 3 species of emission size of grounding size, and 3 species of amphilians. Jay and retreating Species at Risk (Table 3.4) note that both regulies and amphilians have potential habitat present in the study yere. This is extremely concerning, as reptiles and amphilians have potential habitat present in the study yere. This is extremely concerning, as reptiles and amphilians have potential habitat present in the study yere. The size of the study area, including 3 species of potentials of present or size of the study area. In a study Area, including 3 species of points as shown in Table 3.4. Sacret locations of species occurrences are not available, the study area. Associated and reported and respects of points as shown in Table 3.4. Exact locations of species occurrences are not available present with the above comment, the presence of sensitive habitat for Species of Conservation Concern, amphilian freeding behavior can be depressed as a result of once of Conservation Concern must be depressed as a result of some of Conservation Concern must be depressed as a resul	Wildlife	are considered significant. Specialized habitats are	necessary.
identify any rare vegetation communities or specified the abolitize within the Study Area, however, condicate SWH for these components may be present within the Study Area. Please outline what surveys will be completed to determine if SWH is present within the study area. If SWH is present within the study area is study area. If SWH is present within the study area is study area. If SWH is present within the study area is study area. If SWH is present with the study area is study area. If SWH is present with the study area is study area. This is extremely concerning, as reptiles and amphiliants have potential habitat present in the study area. This is extremely concerning, as reptiles and amphiliants are greatly impacted by existing activities within our territory (e.g., road mortality) and are especially unlearable to the impact of the climate crisis (e.g., temperature-dependent servelection can less to acknow for manual. Aspects of presents of security and are especially unlearable to the impacts of the climate crisis (e.g., temperature-dependent servelection can less to acknow for manual. Aspects of security and are especially unlearable to the impacts of the climate crisis (e.g., temperature-dependent servelection can be seen as to acknow for the surveys will decomplish the surveys and the surveys will decomplish the surveys and the surveys will decomplish the surveys will decomplish the surveys and the surveys and the surveys will decomplish the surveys and the surveys		microhabitats that are critical to some wildlife species.	
specialized nobitats within the Study Area, however, condidos SW for these components may be present within the Study Area. Please outline what surveys will be completed to determine if SWH is present, the impacts of ground-level abone from Lightie methane emissions must be considered in the impact analysis. Please refer to the above comment on the impact of ground-level abone on all living relatives, which includes vegetation communities. 3.4.4.1 Significant Wiles if which includes vegetation communities and supplications of amphibian, 21 species of amphibian species, and amphibians are greatly impacts by existing activities within our territory (e.g., rose mortality) and are especially vulnerable to the impacts of the climate crisis (e.g., temperature-dependent sex-selection can lead to skewed sex ratios and reduced population visibility as a result of warmer conditions). 3.4.4.2 Species at 8 species of plants or shown in Totals 3.4. Exact locations of species of conservation for species of warmer conditions, and the species of plants or shown in Totals 3.4. Exact locations of species of Conservation Concern ratics a need to actually amplity the impacts of the species of conservation or species of conservation concern in the species of conserva			Enbridge to Provide Input/Direction.
icondidate SW/ for these components may be present within the study Area. Flexes outline what surveys will be completed to determine if SWH is present within the study area. If SWH is present, the impacts of ground-level above comment on the impacts of ground level above comment on the impact of the study area. If surveys will be completing surveys during conservation concern flow a species of conservation of merital species of amphibian, 12 species of grazeling plants, and 2 species of amphibian, 12 species of preading plants, and 2 species of merital species at Risk (Table 3.4) note that both reptiles and amphibian bave potential habbits present in the study area. This is extremely concerning, as reptiles and amphibian are greatly impacted by existing activities within our territory (e.g., road mortalish) and amphibian are greatly impacted by existing activities within our territory (e.g., road mortalish) and are expecisity vulnerable to the impact of the climate crisis (e.g., temperature-dependent sex-selection can lead to skewed sex resious and resuperisely vulnerable to the impact of the climate crisis (e.g., temperature-dependent sex-selection can lead to skewed sex resious and resuperisely). 3.4.4.2 Species at Risk (Table 3.) and the protection of species of variety, as species of reading species have ranged that overage the Study Area. including 2 species of reading a species of reading species have reading the species of reading species have reading the species of reading species have reading to the climate crisis (e.g., temperature-dependent sex-selection can lead to skewed sex resious and reading species of r			
within the Study Area. Please outline what surveys will be completed to determine if SWH is present, the impacts of ground-level aone from hughtine methane emissions on must be considered in the impact analysis. Please refer to the above comment on the impacts of ground-level aone on all living relatives, which includes vegetation communities. 3.4.4.1 Significant Wildiff Habitat for species of conservation conservation conservation conservation conservation conservation conservation conservation conservation. Conservation Concern (Table 3.3) and Terrestrial Species of Conservation Concern (Table 3.3) and Terrestrial Species of Conservation Concern (Table 3.3) and Terrestrial Species of trails (Table 3.4) and Terrestrial Species of trails (Table 3.4) and Terrestrial Species of Conservation Concern (Table 3.3) and Terrestrial Species of Table strained to the that both reptiles and amphibians have potentials habitat present in the study area. This is extremely concerning, as reptiles and amphibians are greatly impacted by existing activities within our territory (e.g., road mortality) and are especially vulnerable to the impacts of the concerning are strained private, 3 species of the impacts of the concerning are strained proposed to skewed sex ratios and reduced population visibility as a result of warmer conditions.) 3.4.4.2 Species at Risk concerning as a result of warmer conditions, including a species of results, as species of presents and the potantial proposed to the potantial concerning as a result of warmer conditions, including a species of results of the concerning area of the potantial proposed to the potantial concerning and audiopsism, as a presult of warmer conditions, including a species of results and proposed to the potantial proposed to the potantial concerning and audiopsism are results of warmer conditions, including a species of results and proposed to the potantial proposed to the pro			
Please outline what surveys will be completed to determine if SWH is present within the study area. If SWH is present, the impact of ground-level oans from hughtive methane emissions must be considered in the impact analysis. Flesse of ground level acone on all invining relations analysis. Please refer to the above comment on the impact of ground level acone on all invining relations. All significant with the study area, if surveys will be completed and reported organization communities. 3.4.4.1 Significant Synchronic and the study area of conservation concorn make reports that overing the conservation concorn make of presenting pirris, and 2 species of conservation concorn from study area. This is extremely concerning, as reptiles and amphibiant are greatly impacted by existing activities within our territory (e.g., road mortality) and are especially vulnerable to the impact of the climate crisic (e.g., road mortality) and are especially vulnerable to the impact of the climate crisic (e.g., societion from shown in Table 3.4. 3.4.4.2 Species at first (make a secular or some conditions). 3.4.4.2 Species at Risk (make a secular or some conditions). 3.4.4.2 Species at Risk (make a secular or some conditions). 3.4.4.2 Species at Risk (make a secular or some conditions). 3.4.4.3 Species at Risk (make a secular or some conditions). 3.4.4.3 Species at Risk (make a secular or some conditions). 4.4.4.4 Species at Risk (make a secular or some conditions). 5.4.4.5 Species at Risk (make a secular or some conditions). 6.4.4.5 Species at Risk (make a secular or some conditions). 8.5.4.6 Species at Risk (make a secular or some conditions). 8.5.4.6 Species at Risk (make a secular or some conditions). 8.5.4.6 Species at Risk (make a secular or some conditions). 8.5.4.6 Species at Risk (make a secular or some conditions). 9.5.4.6 Species at Risk (make a secular or some conditions). 10.5.4 Exact locations of species of conservation for species to be present is limited by health at substitution or species of conser			
Please outline what surveys will be completed to determine if SWH is present, the impacts of ground-level acone from hughtis methane emissions must be considered in the impact analysis. Please refer to the above comment on the impacts of ground-level acone on all living relatives, which includes vegetation communities. 3.4.4.1.5 ignificant Wildiff Habitat for home of the state of conservation concern have ranges that overlap the Habitat for Study Area, including a species of reachies, 1 species of amphibian, 21 species of pressions, 1 species of conservation Concern (Table 3.3) and Terrestrial Species of Conservation Concern (Table 3.3) and Terrestrial Species of Conservation Concern (Table 3.3) and Terrestrial Species of this is extremely concerning, as reptiles and amphibians are greatly impacted by existing activities within our territory (e.g., road mortality) and are especially vulnerable to the impacts of the climate crisis (e.g., temperature-dependent sex-selection can lead to skewed sex ratios and reduced population visibility as a result of warmer conditions, including 2 species of relatives. It seems in Table 3.4. Based on this review, 20 threatened and andongared species have relative to the impacts of the climate crisis (e.g., temperature-dependent sex-selection can lead to skewed sex ratios and reduced population visibility as a result of warmer conditions, including 2 species of relatives and propriets and results of invariances, and 2 species of plants as shown in Table 3.4. Based on this review, 20 threatened and andongared species to be present is limited by habitat suitability and ovaliability. Therefore, its indirection can lead to skewed sex ratios and reduced population visibility as a result of warmer conditions, including 2 species of reality. Sepacies of presents of the potential propriets and provides the propriet is immitted by habitat suitability. Therefore, its indirection can be deviced by the propriets of the propriets of propriets and propriets that are required to be calculate		within the Study Area.	
determine if SWH is present, the impacts of ground-level acone from fugitive methane emissions must be considered in the impact analysis. Fleest refer to the above comment on the impacts of ground level cone on all living relatives, which includes vegetation communities. 3.4.4.1 Significant Wildlife habits to Species of Conservation concern hower ranget that overlapt the Acknowledged, Enbridge will be completing surveys during conservation concern hower ranget that overlapt the surveys during summer 2002 to better identify which species have habitat that has to report the surveys during summer 2002 to better identify which species have habitat that the survey area. Including a species of remarking a species of conservation Concern The provided lists of transcribing species of conservation Concern Table 3.3 profess and amphibitions have potential habitat present in the study area. This is extremely concerning, as replies and amphibitions rare greatly impacts on these species or their habitats. Exhibiting a civilidize within our territorial (s.g., rand mortality) and are especially vulnerable to the impacts of the climate crisis (e.g., temperature-decision can lead to alcewed sex ratios and reduced by existing activities within our territorial plants are shown in rapid to a result of warm conditions). 3.4.4.2 Species at Robition of the climate of the climate crisis (e.g., temperature-decision can lead to alcewed sex ratios and reduced by existing about the species of conservation for species of conservation for species of conservation for species and this review, 20 threatened and and andongered species have ranged that considerable the species of species		Please outline what supress will be completed to	
3.4.1.1 Significant Wildiffer Healbatt Mildiffer He			are included, which
from fugitive methance emissions must be considered in the impact analysis. Reser refer to the above comment on the impacts of ground level coone on all living relatives, which includes vegetation communities. 3.4.1.5 ignificant Wildiff's inabitat of conservation concern have ranges that oversipt the Habitat for Species of Conservation concern have ranges that oversipt the Study Area, Including a Species of restricts, 1 species of provided into the provided into the study area. This is extremely concerning, as replies and amphibians have potential by concerning, as replies and amphibians have potential by concerning, as replies and amphibians are greatly impacted by existing activities within our territory (e.g., road mortality) and are especially vulnerable to the impacts of restricts or invaliding 2 species of replies, 3 species of restricts or an ited to aktewed see ratios and reduced population viability as a result of warmer conditions). 3.4.4.2 Species at Species at Passage of restricts, 2 species of restricts, 2 species of restricts, 2 species of restricts or an ited to aktewed see ratios and reduced population viability as a result of warmer conditions). 3.4.4.2 Species at Passage of manual, 4 species of invertebrates, and 2 species of restricts or an ited to aktewed see ratios and reduced population viability and available from these actions and reduced population viability and available from the second provided in the project study area. Exact locations of species of conservation concern ratics and each of carefully analyze the impacts of species of conservation of species of conservation or fugitive methance emissions on these species. As only a single example of the many potential impacts of one on the noted SAR and Species of Conservation concern must be depressed as a result of some exposure. Short of security have required to be calculated and reported are included, which does not include ground-level cone. 3.5.11 Built Heritage Resources and Cultural Heritage Londscopes (the Chaculist laws			
in the impact analysis. Please refer to the above comment on the impact of ground level coors on all living relatives, which includes vegetation communities. 3.4.4.1 Significant Wildiffe Habitat Mobilet for Conservation concern have ranges that overlap the Study Area, including 4 species of resplies, 3 species of amphibian, 13 species of amphibian, 13 species of amphibian, 13 species of amphibian, 13 species of resplies, 3 species of Concernsion Concern The provided lists of Terrestrial Species of Concernsion Concern (Trable 3.3) and Terrestrial Species of Concernsion Concern (Trable 3.3) and Terrestrial Species of Concernsion have potential habitat present in the study area. This is extremely concerning, as replies and amphibiants are greatly impacted by existing activities within our territory (e.g., road mortality) and are especially vulnerable to the impacts of the climate crisis (e.g., temperature-dependent sex-selection can lead to skewed sex ratios and reduced population viability as a result of warmer conditions). 3.4.4.2 Species at Risk (Table 3.3) and Terrestrial Species of mortal content in the study area, including 2 species of mortal version the climate crisis (e.g., temperature-dependent sex-selection can lead to skewed sex ratios and reduced population viability as a result of warmer conditions). 3.4.4.2 Species at Risk (Table 3.3) species of pression of resolutions of species of conservation Concern raises a need to carefully analyze the impact of species and habitat are present within the project study area. Consistent with the above comment, the presence of sensitive habitat for Species of Conservation Concern raises a need to carefully analyze the impact of species and resoluted and reported are included, wh			
comment on the impacts of ground level acone on all ining relatives, which includes vegetation communities. 3.4.4.1 Significant Wildiffe Habitat to consume the consumer and the process of conservation concurs have ranges that overlap the Abbitat for Species of Conservation Concern have ranges that overlap the Study Area, including a Species of problems, 1.5 species of any species of problems, 1.5 species of problems, 1.5 species of making Times and amphibians have potential species and amphibians have potential habitat present in the study area. This is extremely concerning, as replies and amphibians are greatly impacted by existing activities within our territory (e.g., road morality) and are especially unlersable to the impacts of the climate crisis (e.g., temperature-dependent serv-sicietion can lead to akewed sex ratios and reduced population viability as a result of warmer conditions). 3.4.4.2 Species at Risk and the review, 20 threatened and anostogened species of morality and are especially unlersable to the impacts of the climate crisis (e.g., temperature-dependent serv-sicietion can lead to akewed sex ratios and reduced population viability as a result of warmer conditions). 3.4.4.2 Species at Risk and species of replies, 3 species of reprints, 4 species of invertable of the project. As mentioned above, Enbridge will be completing additional field studies which upon completion of the surveys will depend on the server will be server the splicable federal and provincial GHZ reporting programs. Only those a single server will be server be problem			
S.4.4.1 Significant Wildife Habitat Traview, 19 wildlife species of Conservation Conservation Concern The provided lists of Terrestrial Species of Conservation Concern The provided lists of Terrestrial Species of Conservation Concern The provided lists of Terrestrial Species of Conservation Concern The provided lists of Terrestrial Species of Conservation Concern [Table 3.3] and Terrestrial Species at Risk [Table 3.4] note that both replies and amphibians have potential habitat present in the study area. This is extremely concerning, as reptiles and amphibians are greatly impacted by existing activities within our territory (e.g., road mortality) and are especially ullerable to the impact of the climate crisis (e.g., temperature-dependent sex-selection can lead to skewed sex ratios and reduced population visibility as a result of warmer conditions.) 3.4.4.2 Species at Risk 8.3.4 paccies of mammal, 4 species of invariantests, and 2 species of protates and announcement abriag, 3 species of mammal, 4 species of invariantests, and 2 species of plants as shown in Table 3.4. Exoct locations of species occurrances are not available from these adiases, and the potential for species to be present is limited by habitat suitability and availability. Thereproxy, the identified species recorded from these adiases may not occur in the Study Area. Consistent with the above comment, the presence of sensitive habitat for Species of Conservation Concern, amphibian feeding behavior can be depressed as a result of doone exposure 5. Ozone impact on on Species of Conservation Concern and provincial Griff Reporting programments and anytherial province and be depressed as a result of acone exposure 5. Ozone impacts on Species of Conservation Concern may be a species of conservation Concern name of Species of Conservation Concern raises a need to carefully analyzed the impacts of ground-level concern that results from the outdistation of fugitive methane emissions on these species. As only a single example of the many potential		comment on the impacts of ground level ozone on all	
3.4.4.1 Significant Wildife Habitat Habitat for Species of Conservation Concern have ranges that overlap the support of conservation concern have ranges that overlap the support of conservation of concern have ranges that overlap the support of conservation of concern have ranges that overlap the support of conservation of concern have ranges that overlap the support of minimized to the support of conservation of concern from the support of conservation of conservation of concern from the support of conservation of conservation of concern raises a need to carefully analyze the impacts of the impacts of the support of consistent with the above comment, the presence of sensitive habitat for Species of Conservation of fugitive methane emissions on these species. As only a single example of the many potential impacts of the completing and consistent with the above comment, the presence of sensitive habitat for Species of Conservation Concern raises a need to carefully analyze the impacts of ground-level coone that results from the oxidization of fugitive methane emissions on these species. As only a single example of the many potential impacts of oxidiance, and success of conservation concern raises a need to carefully analyze the impacts of ground-level coone that results from the oxidiation of fugitive methane emissions on these species. As only a single example of the many potential impacts of oxidiance, and so species of conservation concern must be depressed as a result of oxone exposure 3. Oxone impacts on Species of Conservation Concern must be carefully analyzed. The MHSTC Critaria for Evidence for Conservation Concern must be carefully analyzed. The MHSTC Critaria for Evidence for Conservation Concern mu		living relatives, which includes vegetation	
wildife Habitat for Study Arac, including 4 species of repetiles, 1 species of amphibion, 12 spacies of preading birds, and 2 spacies of concern Table 3.3 and Terrestrial Spaces at Risk (Table 3.4) note that both reptiles and amphibians have potential habitat present in the study area. This is extremely concerning, as reptiles and amphibians have potential habitat present in the study area. This is extremely concerning, as reptiles and amphibians have potential habitat present in the study area. This is extremely concerning, as reptiles and amphibians have potential habitat present in the study area. This is extremely concerning, as reptiles and amphibians are greatly impacted by existing activities within our territory (e.g., road mortality) and are especially vulnerable to the impacts of the climate crisis (e.g., temperature-dependent exe-election can lead to skewed sex ratios and reduced population visibility as a result of warmer conditions.) 3.4.4.2 Species at Risk (Table 3.4) and the study Araa, including 2 spacies of reptile, 9 spacies of preading birds, 3 spacies of membrand, 4 spacies of investing the space of investigation of invertebrates, and 2 species of plants as shown in Table 3.4. Exact locations of spacies occurrences are not available from these actioses, and the potential for spacies to be present is limited by nobitat suitability and availability. Therefore, the identified spacies recorded from these actioses may not occur in the Study Araa. Consistent with the above comment, the presence of sensitive habitat for Species of Conservation Concern Tailes a need to carefully analyze the impact of a concern the object of the space of the space of the provided from these actions of the potential for Space and Cultural Harritage Landscapes (the Checklist is an Species of Conservation Concern must be depressed as a result of oone exposure 5. Osone i		communities.	
wildife Habitat for Study Arac, including 4 species of repetiles, 1 species of amphibion, 12 spacies of preading birds, and 2 spacies of concern Table 3.3 and Terrestrial Spaces at Risk (Table 3.4) note that both reptiles and amphibians have potential habitat present in the study area. This is extremely concerning, as reptiles and amphibians have potential habitat present in the study area. This is extremely concerning, as reptiles and amphibians have potential habitat present in the study area. This is extremely concerning, as reptiles and amphibians have potential habitat present in the study area. This is extremely concerning, as reptiles and amphibians are greatly impacted by existing activities within our territory (e.g., road mortality) and are especially vulnerable to the impacts of the climate crisis (e.g., temperature-dependent exe-election can lead to skewed sex ratios and reduced population visibility as a result of warmer conditions.) 3.4.4.2 Species at Risk (Table 3.4) and the study Araa, including 2 spacies of reptile, 9 spacies of preading birds, 3 spacies of membrand, 4 spacies of investing the space of investigation of invertebrates, and 2 species of plants as shown in Table 3.4. Exact locations of spacies occurrences are not available from these actioses, and the potential for spacies to be present is limited by nobitat suitability and availability. Therefore, the identified spacies recorded from these actioses may not occur in the Study Araa. Consistent with the above comment, the presence of sensitive habitat for Species of Conservation Concern Tailes a need to carefully analyze the impact of a concern the object of the space of the space of the provided from these actions of the potential for Space and Cultural Harritage Landscapes (the Checklist is an Species of Conservation Concern must be depressed as a result of oone exposure 5. Osone i			
Habitat for Species of Study Area, including 4 species of parties, 1 species of amphibian, 12 species of paraeling birds, and 2 species of amphibian, 12 species of amphibian, 12 species of paraeling birds, and 2 species of Conservation Concern The provided lists of Terrestrial Species of Conservation Concern (Table 3.3) and Terrestrial Species of Conservation Concern (Table 3.3) and Terrestrial Species at Risk (Table 3.4) note that both reptiles and amphibians have potential habitat present in the study area. This is extremely concerning, as reptiles and amphibians are greatly impacted by existing activities within our territory (e.g., road mortality) and are expecially vulnerable to the impacts of the climate crisis (e.g., temperature-dependent sex-selection can lead to skewed sex restiles and reduced population viability as a result of warmer conditions). 3.4.4.2 Species at Species of the same of the species of paraeling birds, 3 species of mommel, 4 species of invertences, and 2 species of paraeling birds, 3 species of mommel, 4 species of invertences and 2 species of paraeling birds, 3 species of plants as shown in Table 3.4. Exact locations of species occurrences are not available from these actioses, and the potential for species to be present is limited by nobitate suitability and availability. Therefore, the identified species reacrosed from these actioses may not occur in the Study Area. Consistent with the above comment, the presence of sensitive habitat for Species of Conservation Concern raises a need to carefully analyze the impacts of ground-level acone that results from the oxidisation of tugitive methane emissions on these species. As only a single example of the many potential impacts of conservation concern must be depressed as a result of oxone exposure 3. Oxone impacts on Species of Conservation Concern that Parael Reports on Species of Conservation Concern that Parael Reports on Species of Conservation Concern that Parael Reports that meet the requirements and provincial GHB reporting pr			
Species of Conservation Concern The provided lists of Terrestrial Species of Conservation Concern (Table 3.3) and Terrestrial Species at Risk (Table 3.4) note that both reptiles and amphibians have potential habitat present in the study area. This is extremely concerning, as reptiles and amphibians have potential habitat present in the study area. This is extremely concerning, as reptiles and amphibians are greatly impacted by existing activities within our territory (e.g., road mortality) and are especially vulnerable to the impacts of the climate crisis (e.g., temperature-dependent sev-relection can lead to skewed sex ratios and reduced population visibility as a result of warmer conditions in the project of more present as a result of warmer conditions of presents of presents and species of proteins of presents of presents in sextremely concerning. 3.4.4.2 Species at Based on this review, 20 threatened and andangered species have ranges that overlap the Study Area, including a species of repaile, a species of presents in the project. Based not mis review, 20 threatened and andangered species have ranges that overlap the Study Area, including a species of presents is precise of presents in sextremely concerning and studies which upon completion of the surveys will decipher which species and habitat are present within the project study area. Exact locations of species of courservation concern faises a need to carefully analyze the impacts of ground-level conce that results from the oxidization of fugitive methane emissions on these species. As any is single example of the many potential impacts of ground-level concern that results from the oxidization of fugitive methane emissions on these species. As any is single example of the many potential impacts of concernation on Society of Conservation Concern must be depressed as a result of concervation Concern must be depressed as a result of concervation Concern must be depressed as a result of concervation Concern must be depressed as a result of concervation			
Concern The provided lists of Terrestrial Species of Conservation Concern (Table 3.3) and Terrestrial Species at fils (Table 3.3) and Terrestrial Species and amphibians have potential habitat present in the study area. This is extremely concerning, as reptiles and amphibians have potential habitat present in the study area. This is extremely concerning, as reptiles and amphibians are greatly impacted by existing activities within our territory (e.g., road moralisty) and are especially vulnerable to the impacts of the climate crisis (e.g., temperature-dependent sex-selection can lead to skewed sex ratios and reduced population viability as a result of warmer conditions). 3.4.4.2 Species at Sasad on this review, 20 threatened and endangered species have ranges that overlap the Study Area, including 2 species of proplies, 3 species of preventing birds, 3 species of mammal, 4 species of invertabrotates, and 2 species of plants as shown in Table 3.4. Exact locations of species occurrences are not available from these actiones, and the potential for species to be present is limited by habitat suitability and availability. Therefore, the identified species recorded from these actiones, and the potential for species to be present is limited by habitat suitability and availability. Therefore, the identified species recorded from these actiones are not fully the methane emissions on these proplect study area. Consistent with the above comment, the presence of sensitive habitat for Species of Conservation Concern raises a need to carefully analyze the impacts of ground-level conne that results from the oxidization of fully time methane emissions on these scales and reported under the applicable federal and provincial GHG reporting programs. Only those pollutants that are required to be calculated and reported under the applicable federal and provincial GHG reporting programs. Only those pollutants that are required to be calculated and reported are included, which does not include ground-level coone that results from			
Concern The provided lists of Terrestrial Species of Conservation Concern (Table 3.4) note that both reptiles and amphibians have potential habitat present in the study area. This is extremely concerning, a reptiles and amphibians are greatly impacted by existing activities within our territory (e.g., road mortality) and are especially vulnerable to the impacts of the climate crisis (e.g., temperature-dependent sex-relection can lead to skewed sex ratios and reduced population viability as a result of warmer conditions). 3.4.4.2 Species at Risk Based on this review, 20 threatened and endangered species have ranges that overlap the Study Area, including 2 species of reptile, 9 species of preading birds, 3 species of mammal, 4 species of invertabrates, and 2 species of plants as shown in Table 3.4. Exact locations of species occurrences are not available from these actioses, and the potential for species to be present is limited by habitat suistability and availability. Therefore, the identified species recorded from these actioses may not occur in the Study Area. Consistent with the above comment, the presence of sensitive habitat for Species of Conservation Concern raises a need to carefully analyze the impacts of ground-level coone that results from the oxidistation of fugitive methane emissions on these species. As only a single example of the many potential impacts of oxone on the noted SAR and Species of Conservation Concern math and the species of Conservation Concern math and the species of the study Area. Concistent with the above response, Enbridge develops Environmental Reports that meet the requirements outlined in the Ontario Energy Board's "Environmental suicielines for hydrocarbon Pipelines and Facilities in Ontario, 2016" (the Guidelines do not environmental Reports that meet the requirements outlined in the Ontario Energy Board's "Environmental suicielines for hydrocarbon Pipelines and Facilities in Ontario, 2016" (the Guidelines do not exercised as a result of oxone exposure 3. Oxone impac			
The provided lists of Terrestrial Species of Conservation Concern (Table 3.3) and Terrestrial Species at fils (Table 3.4) note that both reptiles and amphibians are greatly impacted by existing activities within our territory (e.g., road mortality) and are especially vulnerable to the impacts of the climate crisis (e.g., temperature-dependent sex-selection can lead to skewed sex ratios and reduced population viability as a result of warmer conditions). 3.4.4.2 Species at Sasad on this raview, 20 threatened and endangered species have ranges that overaling the Study Area, includina 2 species of repatile, 9 species of breading birds, 3 species of mammal, 4 species of invertebrates, and 2 species of plants as shown in Table 3.4. Exact locations of species of conservation of variables from these atiases may not occur in the Study Area. Consistent with the above comment, the presence of sensitive habitat for Species of Conservation Concern raises a need to carefully analyze the impacts of ground-level cone that results from the oxidization or fugitive methane emissions on these species. As only a single example of the many potential impacts of ground-level cone that results from the oxidization or fugitive methane emissions on these species. As only a single example of the many potential impacts of ground-level cone that results from the oxidization or fugitive methane emissions on these species. As only a single example of the many potential impacts of come on the noted SAR and Species or Conservation Concern must be deprezsed as a result of ozone exposure 5. Ozone impacts on Species of Conservation Concern must be carefully analyzed. 3.5.11 Built Heritage 18. The MHSTO Cinterio for Evaluating Potential for Study Area. The Cultural Heritage Palauctes and Cultural Heritage Landscapes (the Checklist) was complicate for the Study Area. The Cultural Heritage Cultural Heritage Candocap		of morteorates.	
Conservation Concern (Table 3.3) and Terrestrial Species at Risk (Table 3.4) into that both reptiles and amphibilians have potential habitat present in the study area. This is extremely concerning, as reptiles and amphibilians are greatly impacted by existing activities within our territory (e.g., road montainty) and are especially vulnerable to the impacts of the climate crisis (e.g., temperature-dependent sex-selection can lead to skewed sex ratios and reduced population visibility as a result of warmer conditions). 3.4.4.2 Species at Species of warmer conditions, species have ranges that oversipe the Study Area, including 2 species of praptile, 9 species of invertebrates, and 2 species of praptile, 9 species of invertebrates, and 2 species of plants as shown in Toble 3.4. Exact locations of species occurrences are not available from these atlases, and the potential for species to be present is fimited by habitat suitability and availability. Therefore, the identified species recorded from these atlases may not occur in the Study Area. Consistent with the above comment, the presence of sensitive habitat for Species of Conservation Concern raises a need to carefully analyze the impacts of ground-level ocone that results from the oxidiation of fugitive methane emissions on these species. As only a single example of the many potential impacts of aground-level ocone that results from the oxidiation of fugitive methane emissions on these species. As only a single example of the many potential impacts of conservation Concern impacts on Species of Conservation Concern with the species of Conservation Concern to the depressed as a result of coone exposure 3. Ozone impacts on Species of Conservation Concern must be depressed as a result of coone exposure 5. Ozone impacts on Species of Conservation Concern to the depressed as a result of coone exposure 5. Ozone impacts on Species of Conservation Concern to the depressed as a result of coone exposure 5. Ozone impacts on Species of Conservation Concern to the carefull		The provided lists of Terrestrial Species of	
Species at Risk (Table 3.4) note that both reptiles and amphibians have potential habitat present in the study area. This is extremely concerning, as reptiles and amphibians are greatly impacted by existing activities within our retriory (e.g., road mortality) and are especially vulnerable to the impacts of the climate crisis (e.g., temperature-dependent sex-selection can lead to skewed sex rotios and reduced population visibility as a result of warmer conditions). 3.4.4.2 Species at Risk and this review, 20 threatened and endangered species have ranges that overlap the Study Area, including 2 species of profesile, 9 species of the study area. In Table 3.4. Exact locations of species occurrences are not available from these atlases, and the potential for species to be present is limited by habitat suitability and availability. Therefore, the identified species recorded from these atlases may not occur in the Study Area. Consistent with the above comment, the presence of sensitive habitat for Species of Conservation Concern raises a need to carefully analyze the impacts of ground-level conce that results from the oxidistation of fugitive methane emissions on these species. As only a single example of the many potential impacts of concernation Concern, amphibian feeding behavior can be depressed as a result of concer exposure 5. Other impacts on Species of Conservation Concern, amphibian feeding behavior can be depressed as a result of concer exposure 5. Other impacts on Species of Conservation Concern must be carefully analyzed. 3.3.11 Built Heritage Resources and Cultural Heritage Checklist is used to identifyly protected and potantial for Evaluating Potantial for Evaluating Potantial for Species and Cultural Heritage Landscapes (the Checklist is used to identifyly protected and potantial for Species and calcultural Heritage Landscapes (the Checklist is used to identifyly protected and potantial for Species of undisturbed natural areas, 15th		· ·	
study area. This is extremely concerning, as reptiles and amphibians are greatly impacted by existing activities within our territory (e.g., road mortality) and are especially vulnerable to the impacts of the climate crisis (e.g., temperature-dependent sex-selection can lead to skewed sex ratios and reduced population viability as a result of warmer conditions). 3.4.4.2 Species at Based on this review, 20 threatened and endangered species have ranges that overing the Study Area, including 2 species of reptile, 9 species of breading birds, 3 species of reptile, 9 species of plants as shown in Table 3.4. Exact locations of species occurrences are not availability. Therefore, the identified species recorded from these actioses, and the potential for species to be present is limited by habitat suitability and availability. Therefore, the identified species recorded from these actioses may not occur in the Study Area. Consistent with the above comment, the presence of sensitive habitat for Species of Conservation Concern raises a need to carefully analyze the impacts of ground-level ozone that results from the oxidisation of fugitive methane emissions on these species. As only a single example of the many potential impacts of conservation Concern, amphibian feeding behavior can be depressed as a result of ozone exposure 5. Ozone impacts on species of Conservation Concern must be depressed as a result of ozone exposure 5. Ozone impacts on species of Conservation Concern must be depressed as a result of ozone exposure 5. Ozone impacts on species of Conservation Concern must be depressed as a result of ozone exposure 5. Ozone impacts on species of Conservation for Service and Cultural Heritage 8.3.3.11 Built Heritage Resources and Cultural Heritage Cultural Heritage Cultural Heritage Cultural Heritage Consistent with the above completed for the Study Area. The Cultural Heritage and is developing and implementing a scope 1 and 2 GHG emissions resident of suprisor of the Study Area. The Cultural Heritage (supp			
and amphibians are greatly impacted by existing activities within our territory (e.g., road mortality) and are especially uninerable to the impacts of the climate crisis (e.g., temperature-dependent sex-selection can lead to skewed sex ratios and reduced population viability as a result of warmer conditions). 3.4.4.2 Species at Based on this review, 20 threatened and endangered species have ranges that overlap the Study Area, including 2 species of reptile, 9 species of preeding birds, 3 species of momental, 4 species of invertebrates, and 2 species of plants as shown in Table 3.4. Exact locations of species occurrences are not available from these atlases, and the potential for species to be present is limited by habitat suitability and availability. Therefore, the identified species recorded from these atlases may not occur in the Study Area. Consistent with the above comment, the presence of sensitive habitat for Species of Conservation concern raises a need to carefully analyze the impacts of ground-level ozone that results from the oxidization of fugitive methane emissions on these species. As only a single example of the many potential impacts of orgonic-level ozone that results from the oxidization of fugitive methane emissions on these species. As only a single example of the many potential impacts of conservation Concern, amphibian feeding behavior can be depressed as a result of ozone exposure 5. Ozone impacts on Species of Conservation Concern must be carefully analyzed. 3.5.11 Built Heritage Resources and Cultural Heritage Alexandres and contention of the study Area. The Cultural Heritage Resources and Cultural Heritag		amphibians have potential habitat present in the	
activities within our territory (e.g., road mortality) and are especially vulnerable to the impacts of the climate crisis (e.g., temperature-dependent sex-selection can lead to skewed sex ratios and reduced population viability as a result of warmer conditions). 3.4.4.2 Species at Risk Based on this review, 20 threatened and endengared sincluding 2 species flow ronges that overlop the Study Area, including 2 species of reptile, 9 species of breeding birds, 3 species of mammal, 4 species of invertebrates, and 2 species of plants as shown in Table 3.4. Exact locations of species occurrences are not available from these atlases, and the potential for species to be present is limited by habitat suitability and availability. Therefore, the identified species recorded from these atlases may not occur in the Study Area. Consistent with the above comment, the presence of sensitive habitat for Species of Conservation Concern raises a need to carefully analyze the impacts of ground-level ozone that results from the oxidization of fugitive methane emissions and habitat are present within the project study area. Consistent with the above comment, the presence of sensitive habitat for Species of Conservation Concern raises a need to carefully analyze the impacts of ground-level ozone that results from the oxidization of fugitive methane emissions and the potential for species and habitat are present within the project study area. Consistent with the above comment, the presence of sensitive habitat for Species of Conservation Concern raises a need to carefully analyze the impacts of ground-level ozone that results from the oxidization of fugitive methane emissions on these species. As only a single example of the many potential impacts of oxone on the noted SAR and Species of Conservation Concern and the control of the Study Area. 3.5.11 Built Heritage Besources and Countrial Heritage Londscapes (the Checklist) was completed for the Study Area. The Cultural Heritage (the Checklist) was completed for the Study Area.		study area. This is extremely concerning, as reptiles	
are especially vulnerable to the impacts of the climate crisis (e.g., temperature-dependent zex-selection can lead to skewed sex ratios and reduced population visibility as a result of warmer conditions). 3.4.4.2 Species at Risk 3.4.4.2 Species at Risk 3.4.4.2 Species at Risk 3.4.4.2 Species at Risk 3.5.4 Species of manual, 4 species of preading birds, 3 species of reptile, 9 species of breeding birds, 3 species of manual, 4 species of plants as shown in Table 3.4. 5.5.4 Exact locations of species of plants as shown in Table 3.4. 5.5.5 Exact locations of species occurrences are not availability. Therefore, the identified species recorded from these atlases, and the potential for species to be present is limited by habitat suitability and availability. Therefore, the identified apacies recorded from these atlases may not occur in the Study Area. Consistent with the above comment, the presence of sensitive habitat for Species of Conservation Concern raises a need to carefully analyze the impacts of ground-level ozone that results from the axidization of fugitive methane emissions on these species. As only a single example of the many potential impacts of on the noted SAR and Species of Conservation Concern, amphibian feeding behavior can be depressed as a result of ozone exposure 5. Ozone impacts on Species of Conservation Concern must be carefully analyzed. 3.5.11 Built The MHSTCI Critaria for Evaluating Potential I for Built Haritage Resources and (Cultural Haritage Landscapes) are seven the financy potential I was a read to determine potential to cultural heritage value. Using historic, the cultural Heritage (Cultural Heritage) are seven as a result of ozone and provincial for suit Haritage Resources and (Cultural Haritage Landscapes) are seven as a result of ozone and provincial for suit the field study Area. The Cultural Heritage (Cultural Heritage) are seven as a result of ozone and provincial for suit the field study Area. The Cultural Heritage (Cultural Heritage) are seven as a field for potenti			
crisis (e.g., temperature-dependent sex-selection can lead to skewed sex ratios and reduced population viability as a result of warmer conditions). 3.4.4.2 Species at Based on this review, 20 threatened and endangered species have ranges that overlap the Study Area, including 2 species of reptile, 9 species of breeding birds, 3 species of mammal, 4 species of invertebrates, and 2 species of plants as shown in Table 3.4. Exact locations of species occurrences are not available from these atlases, and the potential for species to be present is imitted by habitat suitability and availability. Therefore, the identified species recorded from these atlases may not occur in the Study Area. Consistent with the above comment, the presence of sensitive habitat for Species of Conservation Concern relises a need to carefully analyze the impacts of ground-level ozone that results from the oxidization of fugitive methane emissions no these species. As only a single example of the many potential impacts of conservation Concern, amphibian feeding behavior can be depressed as a result of ozone exposure 3. Ozone impacts on Species of Conservation Concern must be carefully analyzed. 3.5.11 Built Heritage Resources and (Cultural Haritage Landscapes Resources and Cultural Haritage Landscapes (the Checklist is used to identify protected and potential Cultural heritage to the situal Area. The Cultural Heritage (Cultural Heritage)			
lead to skewed sex ratios and reduced population visibility as a result of warmer conditions]. 3.4.4.2 Species at Risk Based on this review, 20 threatened and endangered species have ranges that overlag the Study Area, including 2 species of regatile, 9 species of breading birds, 3 species of mammal, 4 species of seminary birds, 3 species of mammal, 4 species of invertebrates, and 2 species of plants as shown in Table 3.4. Exact locations of species occurrences are not available from these atlases, and the potential for species to be present is limited by habitat suitability and availability. Therefore, the identified species recorded from these atlases may not occur in the Study Area. Consistent with the above comment, the presence of sensitive habitat for Species of Conservation Concern raises a need to carefully analyze the impacts of ground-level ozone that results from the oxidiation of furgitive methane emissions on these species and provincial GHG reporting programs. Only those pollutants that are required to be calculated and reported and reported and provincial GHG reporting programs. Only those pollutants that are required to be calculated and reported and encountered are included, which does not include ground-level ozone. Consistent with the above comment, the presence of ground-level ozone that results from the oxidiation of furgitive methane emissions on these species and the project. Consistent with the above comment, the presence of ground-level ozone that results from the oxidiation of furgitive methane emissions on these species and habitat are present within the project study area. Consistent with the above comment, the presence of ground-level ozone that results from the oxidiation of furgitive methane emissions on the completion of the study area. Consistent with the above completing additional field studies which upon completion of the surveys will decipher which species and habitat are present within the project. Consistent with the above complete federal and provincial GHG repor			
Sased on this review, 20 threatened and endangered species have ranges that overlap the Study Area, including 2 species of proteins of precises of p			
3.4.4.2 Species at Risk Based on this review, 20 threatened and endangered species have ranges that overlap the Study Area, including 2 species of reptile, 9 species of breeding birds, 3 species of mammal, 4 species of invertebrates, and 2 species of plants as shown in Table 3.4. Exact locations of species occurrences are not available from these atlases, and the potential for species to be present is limited by habitat suitability and availability. Therefore, the identified species recorded from these atlases may not occur in the Study Area. Consistent with the above comment, the presence of sensitive habitat for Species of Conservation Concern raises a need to carefully analyze the impacts of ground-level ozone that results from the oxidization of fugitive methane emissions on these species. As only a single example of the many potential impacts of concern, amphibian feeding behavior can be depressed as a result of ozone exposure 5. Ozone impacts on Species of Conservation Concern must be carefully analyzed. 3.5.11 Built Heritage Based on this review, 20 threatened and endangered included provide input/Direction on potential changes in methane emissions as a result of the project. As mentioned above, Enbridge will be completing additional field studies which upon completion of the surveys will decipher which species and habitat are present within the project study area. Fugitive emissions resulting from the company's operations are calculated and reported under the applicable federal and provincial GHG reporting programs. Only those pollutarious are required to be calculated and reported are included, which does not include ground-level ozone. Consistent with the above response, Enbridge develops Environmental Reports that meet the requirements outlined in the Ontario Energy Board's "Environmental Guidelines on the ordario Energy Board's "Environmental Guidelines on the currently have requirements relating to impacts of emissions on terrestrial or aquatic species, however, Enbridge to Provide Input/Di			
Risk species have ranges that overlap the Study Area, including 2 species of reptile, 9 species of breeding birds, 3 species of matter projects of plants as shown in Table 3.4. Exact locations of species occurrences are not available from these atlases, and the potential for species to be present is limited by habitot suitability and availability. Therefore, the identified species recorded from these atlases may not occur in the Study Area. Consistent with the above comment, the presence of sensitive habitat for Species of Conservation Concern raises a need to carefully analyze the impacts of ground-level coone that results from the oxidization of fugitive methane emissions on these species. As only a single example of the many potential impacts of conservation Concern, amphibian feeding behavior can be depressed as a result of acone exposure 5. Ozone impacts on Species of Conservation Concern must be carefully analyzed. 3.5.11 Built The MHSTCI Critaria for Evaluating Potential for Built Heritage Resources and Cultural Heritage (Internal Project. As mentioned above, Enbridge will be completing additional field studies which upon completion of the surveys will decipher which species and habitat are present within the project. As mentioned above, Enbridge will be completing additional field studies which upon completion of the surveys will decipher which species and habitat are present within the project. As mentioned above, Enbridge will be completing additional field studies which upon completion of the surveys will decipher which species and habitat are present within the project. As mentioned above, Enbridge will be completing additional field studies which upon completion of the surveys will decipher which species and habitat are present within the project. As mentioned above, Enbridge will be completing additional field studies which upon completion of the surveys will decipher which species and potential for suitable studies which upon completion of the surveys will decipher which species and habi			
Risk species have ranges that overlap the Study Area, including 2 species of reptile, 9 species of breeding birds, 3 species of matter projects of plants as shown in Table 3.4. Exact locations of species occurrences are not available from these atlases, and the potential for species to be present is limited by habitat suitability and availability. Therefore, the identified species recorded from these atlases may not occur in the Study Area. Consistent with the above comment, the presence of sensitive habitat for Species of Conservation Concern raises a need to carefully analyze the impacts of ground-level coone that results from the oxidization of fugitive methane emissions on these species. As only a single example of the many potential impacts of conservation Concern, amphibian feeding behavior can be depressed as a result of coone exposure 5. Ozone impacts on Species of Conservation Concern must be carefully analyzed. 3.5.11 Built The MHSTCI Criteria for Evaluating Potential for Built Heritage Resources and Cultural Heritage Cultural Heritage Chacklist is used to identify protected and potential Cultural Heritage In methane emissions as a result of the project. As mentioned above, Enbridge will be completing additional field studies which upon completion of the surveys will decipher which species and habitat are present within the project. As mentioned above, Enbridge will be completing additional field studies which upon completion of the surveys will decipher which species and habitat are present within the project. As mentioned above, Enbridge will be completion of the surveys will decipher which species and habitat are present within the project. As mentioned above, Enbridge will be completion of the surveys will decipher which species and habitat are present within the project. As mentioned above, Enbridge will be completion of the surveys will decipher which species and habitat are present within the project study area. The suit decipher which species and habitat are present within the decip		viability as a result of warmer conditions).	
birds, 3 species of mammal, 4 species of invertebrates, and 2 species of plants as shown in Table 3.4. Exact locations of species occurrences are not available from these atlases, and the potential for species to be present is limited by habitat suitability and availability. Therefore, the identified species recorded from these atlases may not occur in the Study Area. Consistent with the above comment, the presence of sensitive habitat for Species of Conservation Concern raises a need to carefully analyze the impacts of ground-level acone that results from the oxidization of fugitive methane emissions on these species. As only a single example of the many potential impacts of ozone on the noted SAR and Species of Conservation Concern, amphibian feeding behavior can be depressed as a result of ozone exposure 3. Ozone impacts on Species of Conservation Concern must be carefully analyzed. 3.5.11 Built Heritage Resources and Cultural Heritage Checklist is used to identify protected and potential	3.4.4.2 Species at		Enbridge to Provide Input/Direction on potential changes
invertebrates, and 2 species of plants as shown in Table 3.4. Exact locations of species occurrences are not available from these atlases, and the potential for species to be present is limited by habitat suitability and availability. Therefore, the identified species recorded from these atlases may not occur in the Study Area. Consistent with the above comment, the presence of sensitive habitat for Species of Conservation Concern raises a need to carefully analyze the impacts of figitive methane emissions on these species. As only a single example of the many potential impacts of concern, amphibian feeding behavior can be depressed as a result of ozone exposure 5. Ozone impacts on Species of Conservation Concern, amphibian feeding behavior can be carefully analyzed. 3.5.11 Built Heritage Resources and Cultural Heritage Checklist is used to identify protected and potential Field studies which upon completion of the surveys will decipher which species and habitat are present within the project study area. Figitive emissions resulting from the company's operations are calculated and reported under the applicable federal and provincial GHG reporting programs. Only those project study area. Fugitive emissions resulting from the company's operations are calculated and reported under the applicable federal and provincial GHG reporting programs. Only those project study area. Fugitive emissions resulting from the company's operations are calculated and reported under the applicable federal and provincial GHG reporting programs. Only those project study area. Fugitive emissions resulting from the company's operations are calculated and reported under the applicable federal and provincial GHG reporting programs. Only those project study area. Fugitive emissions resulting from the company's operations are calculated and reported under the applicable federal and provincial GHG reporting programs. Only those projects that surveys will decipher which species and habitat are presention project study area. Fugitive		Based on this review, 20 threatened and endangered	
decipher which species and habitat are present within the project study area. Exact locations of species occurrences are not available from these atlases, and the potential for species to be present is limited by habitat suitability and availability. Therefore, the identified species recorded from these atlases may not occur in the Study Area. Consistent with the above comment, the presence of sensitive habitat for Species of Conservation Concern raises a need to carefully analyze the impacts of ground-level azone that results from the oxidization of fugitive methane emissions on these species. As only a single example of the many potential impacts of concern, amphibian feeding behavior can be depressed as a result of azone exposure 5. Ozone impacts on Species of Conservation Concern must be carefully analyzed. 3.5.11 Built The MHSTCI Criteria for Evaluating Potential for Built Heritage Resources and Cultural Heritage all condescapes (the Checklist is used to identify protected and potential) decipher which species and habitat are present within the project study area. Fugitive emissions resulting from the company's operations are calculated and reported under the applicable federal and provincial GHG reporting programs. Only those pollutants that are resulting from the company's operations are calculated and reported under the applicable federal and provincial GHG reporting programs. Only those pollutants that are resulting from the company's operations are calculated and reported under the applicable federal and provincial GHG reporting programs. Only those pollutants that are resulting from the company's operations are calculated and reported under the applicable federal and provincial GHG reporting programs. Only those pollutants that are required to be calculated and reported under the applicable federal and provincial GHG reporting programs. Only those pollutants that are required to be calculated and reported are calculated and reported under the applicable federal and provincial GHG reporting pro		Based on this review, 20 threatened and endangered species have ranges that overlap the Study Area,	
project study area. Exact locations of species occurrences are not available from these atlases, and the potential for species to be present is limited by habitat suitability and availability. Therefore, the identified species recorded from these atlases may not occur in the Study Area. Consistent with the above comment, the presence of sensitive habitat for Species of Conservation Concern raises a need to carefully analyze the impacts of ground-level ozone that results from the oxidization of fugitive methane emissions on these species. As only a single example of the many potential impacts of ozone on the noted SAR and Species of Conservation Concern, amphibian feeding behavior can be depressed as a result of ozone exposure 5. Ozone impacts on Species of Conservation Concern must be carefully analyzed. 3.5.11 Built Heritage Resources and Cultural Heritage Checklist is used to identify protected and potential		Based on this review, 20 threatened and endangered species have ranges that overlap the Study Area, including 2 species of reptile, 9 species of breeding	in methane emissions as a result of the project.
Exact locations of species occurrences are not available from these atlases, and the potential for species to be present is limited by habitat suitability and availability. Therefore, the identified species recorded from these atlases may not occur in the Study Area. Consistent with the above comment, the presence of sensitive habitat for Species of Conservation Concern raises a need to carefully analyze the impacts of ground-level ozone that results from the oxidization of fugitive methane emissions on these species. As only a single example of the many potential impacts of ozone on the noted SAR and Species of Conservation Concern, amphibian feeding behavior can be depressed as a result of ozone exposure 3. Ozone impacts on Species of Conservation Concern must be carefully analyzed. 3.5.11 Built Heritage Resources and Cultural Heritage Checklist is used to identify protected and potential		Based on this review, 20 threatened and endangered species have ranges that overlap the Study Area, including 2 species of reptile, 9 species of breeding birds, 3 species of mammal, 4 species of invertebrates, and 2 species of plants as shown in	in methane emissions as a result of the project. As mentioned above, Enbridge will be completing additional field studies which upon completion of the surveys will
available from these atlases, and the potential for species to be present is limited by habitat suitability and availability. Therefore, the identified species recorded from these atlases may not occur in the Study Area. Consistent with the above comment, the presence of sensitive habitat for Species of Conservation Concern raises a need to carefully analyze the impacts of figitive methane emissions on these species. As only a single example of the many potential impacts of concern, amphibian feeding behavior can be depressed as a result of ozone exposure 5. Ozone impacts on Species of Conservation Concern must be carefully analyzed. 3.5.11 Built The MHSTCI Critaria for Evaluating Potential for Built Heritage Resources and Cultural Heritage Checklist is used to identify protected and potential		Based on this review, 20 threatened and endangered species have ranges that overlap the Study Area, including 2 species of reptile, 9 species of breeding birds, 3 species of mammal, 4 species of invertebrates, and 2 species of plants as shown in	in methane emissions as a result of the project. As mentioned above, Enbridge will be completing additional field studies which upon completion of the surveys will decipher which species and habitat are present within the
species to be present is limited by habitat suitability and availability. Therefore, the identified species recorded from these atlases may not occur in the Study Area. Consistent with the above comment, the presence of sensitive habitat for Species of Conservation Concern raises a need to carefully analyze the impacts of ground-level ozone that results from the oxidization of fugitive methane emissions on these species. As only a single example of the many potential impacts or osone on the noted SAR and Species of Conservation Concern, amphibian feeding behavior can be depressed as a result of ozone exposure 3. Ozone impacts on Species of Conservation Concern must be carefully analyzed. 3.3.11 Built The MHSTCI Criteria for Evaluating Potential for Built Heritage Resources and Cultural Heritage Landscapes (the Checklist is used to identify protected and potential) The Checklist is used to identify protected and potential		Based on this review, 20 threatened and endangered species have ranges that overlap the Study Area, including 2 species of reptile, 9 species of breeding birds, 3 species of mammal, 4 species of invertebrates, and 2 species of plants as shown in Table 3.4.	in methane emissions as a result of the project. As mentioned above, Enbridge will be completing additional field studies which upon completion of the surveys will decipher which species and habitat are present within the
and availability. Therefore, the identified species recorded from these atlases may not occur in the Study Area. Consistent with the above comment, the presence of sensitive habitat for Species of Conservation Concern raises a need to carefully analyze the impacts of ground-level ozone that results from the oxidization of fugitive methane emissions on these species. As only a single example of the many potential impacts of concern on the noted SAR and Species of Conservation Concern, amphibian feeding behavior can be depressed as a result of ozone exposure 5. Ozone impacts on Species of Conservation Concern must be carefully analyzed. 3.5.11 Built Heritage Resources and Cultural Heritage Checklist is used to identify protected and potential		Based on this review, 20 threatened and endangered species have ranges that overlap the Study Area, including 2 species of reptile, 9 species of breeding birds, 3 species of mammal, 4 species of invertebrates, and 2 species of plants as shown in Table 3.4. Exact locations of species occurrences are not	in methane emissions as a result of the project. As mentioned above, Enbridge will be completing additional field studies which upon completion of the surveys will decipher which species and habitat are present within the project study area.
pollutants that are required to be calculated and reported are included, which does not include ground-level ozone. Consistent with the above comment, the presence of sensitive habitat for Species of Conservation Concern raises a need to carefully analyze the impacts of ground-level ozone that results from the oxidization of fugitive methane emissions on these species. As only a single example of the many potential impacts of on the noted SAR and Species of Conservation Concern, amphibian feeding behavior can be depressed as a result of ozone exposure 5. Ozone impacts on Species of Conservation Concern must be carefully analyzed. 3.5.11 Built Heritage Resources and Cultural Heritage Checklist is used to identify protected and potential pollutants that are required to be calculated and reported are included, which does not include ground-level ozone. Consistent with the above response, Enbridge develops Environmental Reports that meet the requirements outlined in the Ontario Energy Board's "Environmental Reports that meet the requirements outlined in the Ontario Energy Board's "Environmental Reports that meet the requirements outlined in the Ontario Energy Board's "Environmental Reports that meet the requirements outlined in the Ontario Energy Board's "Environmental Reports that meet the requirements outlined in the Ontario Energy Board's "Environmental Reports that meet the requirements outlined in the Ontario Energy Board's "Environmental Reports that meet the requirements outlined in the Ontario Energy Board's "Environmental Reports that meet the requirements outlined in the Ontario Energy Board's "Environmental Reports that meet the requirements outlined in the Ontario Energy Board's "Environmental Reports that meet the requirements outlined in the Ontario Energy Board's "Environmental Reports that meet the requirements outlined in the Ontario Energy Board's "Environmental Reports that meet the requirements outlined in the Ontario Energy Board's "Environmental Reports that meet the requirements outlined		Based on this review, 20 threatened and endangered species have ranges that overlap the Study Area, including 2 species of reptile, 9 species of breeding birds, 3 species of mammal, 4 species of invertebrates, and 2 species of plants as shown in Table 3.4. Exact locations of species occurrences are not available from these atlases, and the potential for	in methane emissions as a result of the project. As mentioned above, Enbridge will be completing additional field studies which upon completion of the surveys will decipher which species and habitat are present within the project study area. Fugitive emissions resulting from the company's operations
Study Area. Consistent with the above comment, the presence of sensitive habitat for Species of Conservation Concern raises a need to carefully analyze the impacts of ground-level ozone that results from the oxidization of fugitive methane emissions on these species. As only a single example of the many potential impacts of ozone on the noted SAR and Species of Conservation Concern, amphibian feeding behavior can be depressed as a result of ozone exposure 5. Ozone impacts on Species of Conservation Concern must be carefully analyzed. 3.5.11 Built Heritage Resources and Cultural Heritage Checklist is used to identify protected and potential Area included, which does not include ground-level ozone. Consistent with the above response, Enbridge develops Environmental Reports that meet the requirements outlined in the Ontario Energy Board's "Environmental Reports that meet the requirements outlined in the Ontario Energy Board's "Environmental Reports that meet the requirements outlined in the Ontario Energy Board's "Environmental Reports that meet the requirements outlined in the Ontario Energy Board's "Environmental Reports that meet the requirements outlined in the Ontario Energy Board's "Environmental Reports that meet the requirements outlined in the Ontario Energy Board's "Environmental Reports that meet the requirements outlined in the Ontario Energy Board's "Environmental Reports that meet the requirements outlined in the Ontario Energy Board's "Environmental Reports that meet the requirements outlined in the Ontario Energy Board's "Environmental Reports that meet the requirements outlined in the Ontario Energy Board's "Environmental Reports that meet the requirements outlined in the Ontario Energy Board's "Environmental Reports that meet the requirements outlined in the Ontario Energy Board's "Environmental Reports that meet the requirements outlined in the Ontario Energy Board's "Environmental Reports that meet the requirements outlined in the Ontario Energy Board's "Environmental Reports that meet the		Based on this review, 20 threatened and endangered species have ranges that overlap the Study Area, including 2 species of reptile, 9 species of breeding birds, 3 species of mammal, 4 species of invertebrates, and 2 species of plants as shown in Table 3.4. Exact locations of species occurrences are not available from these atlases, and the potential for species to be present is limited by habitat suitability	in methane emissions as a result of the project. As mentioned above, Enbridge will be completing additional field studies which upon completion of the surveys will decipher which species and habitat are present within the project study area. Fugitive emissions resulting from the company's operations are calculated and reported under the applicable federal
Consistent with the above comment, the presence of sensitive habitat for Species of Conservation Concern raises a need to carefully analyze the impacts of ground-level ozone that results from the oxidization of fugitive methane emissions on these species. As only a single example of the many potential impacts of ozone on the noted SAR and Species of Conservation Concern, amphibian feeding behavior can be depressed as a result of ozone exposure 5. Ozone impacts on Species of Conservation Concern must be carefully analyzed. 3.5.11 Built The MHSTCI Criteria for Evaluating Potential for Built Heritage Resources and Cultural Heritage (Internating Potential) Checklist is used to identify protected and potential Consistent with the above response, Enbridge develops Environmental Reports that meet the requirements outlined in the Ontario Energy Board's "Environmental Guidelines for Hydrocarbon Pipelines and Facilities in Ontario, 2016" (the Guidelines). The Guidelines for Hydrocarbon Pipelines and Facilities in Ontario, 2016" (the Guidelines). The Guidelines for Hydrocarbon Pipelines and Facilities in Ontario, 2016" (the Guidelines). The Guidelines for Hydrocarbon Pipelines and Facilities in Ontario, 2016" (the Guidelines). The Guidelines for Hydrocarbon Pipelines and Facilities in Ontario, 2016" (the Guidelines). The Guidelines for Hydrocarbon Pipelines and Facilities in Ontario, 2016" (the Guidelines). The Guidelines for Hydrocarbon Pipelines and Facilities in Outlined in the Ontario Energy Board's "Environmental Guidelines for Hydrocarbon Pipelines and Facilities in Outlined in the Ontario Energy Board's "Environmental Cultures in the Ontar		Based on this review, 20 threatened and endangered species have ranges that overlap the Study Area, including 2 species of reptile, 9 species of breeding birds, 3 species of mammal, 4 species of invertebrates, and 2 species of plants as shown in Table 3.4. Exact locations of species occurrences are not available from these atlases, and the potential for species to be present is limited by habitat suitability and availability. Therefore, the identified species	in methane emissions as a result of the project. As mentioned above, Enbridge will be completing additional field studies which upon completion of the surveys will decipher which species and habitat are present within the project study area. Fugitive emissions resulting from the company's operations are calculated and reported under the applicable federal and provincial GHG reporting programs. Only those
sensitive habitat for Species of Conservation Concern raises a need to carefully analyze the impacts of ground-level ozone that results from the oxidization of fugitive methane emissions on these species. As only a single example of the many potential impacts of ozone on the noted SAR and Species of Conservation Concern, amphibian feeding behavior can be depressed as a result of ozone exposure 5. Ozone impacts on Species of Conservation Concern must be carefully analyzed. 3.5.11 Built Heritage Heritage Resources and Cultural Heritage Landscapes (the Checklist is used to identify protected and potential) Environmental Reports that meet the requirements outlined in the Ontario, 2016" (the Guidelines). The Guidelines on the requirements relating to impacts of emissions on terrestrial or aquatic species, however, Enbridge takes GHG emissions seriously, and as mentioned above, has ESG targets and is developing and implementing a scope 1 and 2 GHG emission reduction strategy. The MHSTCI Checklist is a high-level desktop review to determine potential cultural heritage value. Using historic, topographic, and existing mapping of the Study Area, the area was examined for undisturbed natural areas, 19th		Based on this review, 20 threatened and endangered species have ranges that overlap the Study Area, including 2 species of reptile, 9 species of breeding birds, 3 species of mammal, 4 species of invertebrates, and 2 species of plants as shown in Table 3.4. Exact locations of species occurrences are not available from these atlases, and the potential for species to be present is limited by habitat suitability and availability. Therefore, the identified species recorded from these atlases may not occur in the	in methane emissions as a result of the project. As mentioned above, Enbridge will be completing additional field studies which upon completion of the surveys will decipher which species and habitat are present within the project study area. Fugitive emissions resulting from the company's operations are calculated and reported under the applicable federal and provincial GHG reporting programs. Only those pollutants that are required to be calculated and reported
outlined in the Ontario Energy Board's "Environmental ground-level ozone that results from the oxidization of fugitive methane emissions on these species. As only a single example of the many potential impacts of ozone on the noted SAR and Species of Conservation Concern, amphibian feeding behavior can be depressed as a result of ozone exposure 5. Ozone impacts on Species of Conservation Concern must be carefully analyzed. 3.5.11 Built Heritage Heritage Resources and Cultural Heritage Landscapes (the Checklist is used to identify protected and potential) outlined in the Ontario Energy Board's "Environmental Guidelines for Hydrocarbon Pipelines and Facilities in Ontario, 2016" (the Guidelines). The Guidelines for Hydrocarbon Pipelines and Facilities in Ontario, 2016" (the Guidelines). The Guidelines for Hydrocarbon Pipelines and Facilities in Ontario, 2016" (the Guidelines). The Guidelines for Hydrocarbon Pipelines and Facilities in Ontario, 2016" (the Guidelines). The Guidelines for Hydrocarbon Pipelines and Facilities in Ontario, 2016" (the Guidelines). The Guidelines for Hydrocarbon Pipelines and Facilities in Ontario, 2016" (the Guidelines for Hydrocarbon Pipelines and Facilities in Ontario, 2016" (the Guidelines for Hydrocarbon Pipelines and Facilities in Ontario, 2016" (the Guidelines for Hydrocarbon Pipelines and Facilities in Ontario, 2016" (the Guidelines for Hydrocarbon Pipelines and Facilities in Ontario, 2016" (the Guidelines for Hydrocarbon Pipelines and Facilities in Ontario, 2016" (the Guidelines for Hydrocarbon Pipelines and Facilities in Ontario, 2016" (the Guidelines for Hydrocarbon Pipelines and Facilities in Ontario, 2016" (the Guidelines for Hydrocarbon Pipelines and Facilities in Ontario, 2016" (the Guidelines for Hydrocarbon Pipelines and Facilities in Ontario, 2016" (the Guidelines for Hydrocarbon Pipelines and Facilities in Ontario, 2016" (the Guidelines for Hydrocarbon Pipeline, 2016" (the Guidelines for Hydrocarbon Pipelines and Facilities in Ontario, 2016" (the Guidelines for Hydroc		Based on this review, 20 threatened and endangered species have ranges that overlap the Study Area, including 2 species of reptile, 9 species of breeding birds, 3 species of mammal, 4 species of invertebrates, and 2 species of plants as shown in Table 3.4. Exact locations of species occurrences are not available from these atlases, and the potential for species to be present is limited by habitat suitability and availability. Therefore, the identified species recorded from these atlases may not occur in the	in methane emissions as a result of the project. As mentioned above, Enbridge will be completing additional field studies which upon completion of the surveys will decipher which species and habitat are present within the project study area. Fugitive emissions resulting from the company's operations are calculated and reported under the applicable federal and provincial GHG reporting programs. Only those pollutants that are required to be calculated and reported
ground-level ozone that results from the oxidization of fugitive methane emissions on these species. As only a single example of the many potential impacts of ozone on the noted SAR and Species of Conservation Concern, amphibian feeding behavior can be depressed as a result of ozone exposure 5. Ozone impacts on Species of Conservation Concern must be carefully analyzed. 3.5.11 Built The MHSTCI Critaria for Evaluating Potential for Built Heritage Resources and Cultural Heritage Landscapes (the Checklist is used to identify protected and potential) Guidelines for Hydrocarbon Pipelines and Facilities in Ontario, 2016" (the Guidelines). The Guidelines do not currently have requirements relating to impacts of emissions on terrestrial or aquatic species, however, Enbridge takes GHG emissions seriously, and as mentioned above, has ESG targets and is developing and implementing a scope 1 and 2 GHG emission reduction strategy. The MHSTCI Checklist is a high-level desktop review to determine potential cultural heritage value. Using historic, topographic, and existing mapping of the Study Area, the area was examined for undisturbed natural areas, 19th		Based on this review, 20 threatened and endangered species have ranges that overlap the Study Area, including 2 species of reptile, 9 species of breeding birds, 3 species of mammal, 4 species of invertebrates, and 2 species of plants as shown in Table 3.4. Exact locations of species occurrences are not available from these atlases, and the potential for species to be present is limited by habitat suitability and availability. Therefore, the identified species recorded from these atlases may not occur in the Study Area.	in methane emissions as a result of the project. As mentioned above, Enbridge will be completing additional field studies which upon completion of the surveys will decipher which species and habitat are present within the project study area. Fugitive emissions resulting from the company's operations are calculated and reported under the applicable federal and provincial GHG reporting programs. Only those pollutants that are required to be calculated and reported are included, which does not include ground-level ozone.
Tugitive methane emissions on these species. As only a single example of the many potential impacts of ozone on the noted SAR and Species of Conservation Concern, amphibian feeding behavior can be depressed as a result of ozone exposure 5. Ozone impacts on Species of Conservation Concern must be carefully analyzed. 3.5.11 Built The MHSTCI Criteria for Evaluating Potential for Built Heritage Heritage Resources and Cultural Heritage Landscapes (the Checklist is used to identify protected and potential) Cultural Heritage Checklist is used to identify protected and potential		Based on this review, 20 threatened and endangered species have ranges that overlap the Study Area, including 2 species of reptile, 9 species of breeding birds, 3 species of mammal, 4 species of invertebrates, and 2 species of plants as shown in Table 3.4. Exact locations of species occurrences are not available from these atlases, and the potential for species to be present is limited by habitat suitability and availability. Therefore, the identified species recorded from these atlases may not occur in the Study Area. Consistent with the above comment, the presence of sensitive habitat for Species of Conservation Concern	in methane emissions as a result of the project. As mentioned above, Enbridge will be completing additional field studies which upon completion of the surveys will decipher which species and habitat are present within the project study area. Fugitive emissions resulting from the company's operations are calculated and reported under the applicable federal and provincial GHG reporting programs. Only those pollutants that are required to be calculated and reported are included, which does not include ground-level ozone. Consistent with the above response, Enbridge develops Environmental Reports that meet the requirements
single example of the many potential impacts of ozone on the noted SAR and Species of Conservation Concern, amphibian feeding behavior can be depressed as a result of ozone exposure 5. Ozone impacts on Species of Conservation Concern must be carefully analyzed. 3.5.11 Built Heritage Heritage Resources and Cultural Heritage Landscapes (the Checklist is used to identify protected and potential) Cultural Heritage Checklist is used to identify protected and potential Currently have requirements relating to impacts of emissions on terrestrial or aquatic species, however, Enbridge takes GHG emissions seriously, and as mentioned above, has ESG targets and is developing and implementing a scope 1 and 2 GHG emission reduction strategy. The MHSTCI Checklist is a high-level desktop review to determine potential cultural heritage value. Using historic, topographic, and existing mapping of the Study Area, the area was examined for undisturbed natural areas, 19th		Based on this review, 20 threatened and endangered species have ranges that overlap the Study Area, including 2 species of reptile, 9 species of breeding birds, 3 species of mammal, 4 species of invertebrates, and 2 species of plants as shown in Table 3.4. Exact locations of species occurrences are not available from these atlases, and the potential for species to be present is limited by habitat suitability and availability. Therefore, the identified species recorded from these atlases may not occur in the Study Area. Consistent with the above comment, the presence of sensitive habitat for Species of Conservation Concern raises a need to carefully analyze the impacts of	in methane emissions as a result of the project. As mentioned above, Enbridge will be completing additional field studies which upon completion of the surveys will decipher which species and habitat are present within the project study area. Fugitive emissions resulting from the company's operations are calculated and reported under the applicable federal and provincial GHG reporting programs. Only those pollutants that are required to be calculated and reported are included, which does not include ground-level ozone. Consistent with the above response, Enbridge develops Environmental Reports that meet the requirements outlined in the Ontario Energy Board's "Environmental
on the noted SAR and Species of Conservation Concern, amphibian feeding behavior can be depressed as a result of ozone exposure 3. Ozone impacts on Species of Conservation Concern must be carefully analyzed. 3.5.11 Built Heritage Heritage Resources and Cultural Heritage Landscapes (the Checklist is used to identify protected and potential) emissions on terrestrial or aquatic species, however, Enbridge takes GHG emissions seriously, and as mentioned above, has ESG targets and is developing and implementing a scope 1 and 2 GHG emission reduction strategy. The MHSTCI Checklist is a high-level desktop review to determine potential cultural heritage value. Using historic, topographic, and existing mapping of the Study Area, the area was examined for undisturbed natural areas, 19th		Based on this review, 20 threatened and endangered species have ranges that overlap the Study Area, including 2 species of reptile, 9 species of breeding birds, 3 species of mammal, 4 species of invertebrates, and 2 species of plants as shown in Table 3.4. Exact locations of species occurrences are not available from these atlases, and the potential for species to be present is limited by habitat suitability and availability. Therefore, the identified species recorded from these atlases may not occur in the Study Area. Consistent with the above comment, the presence of sensitive habitat for Species of Conservation Concern raises a need to carefully analyze the impacts of ground-level ozone that results from the oxidization of	in methane emissions as a result of the project. As mentioned above, Enbridge will be completing additional field studies which upon completion of the surveys will decipher which species and habitat are present within the project study area. Fugitive emissions resulting from the company's operations are calculated and reported under the applicable federal and provincial GHG reporting programs. Only those pollutants that are required to be calculated and reported are included, which does not include ground-level ozone. Consistent with the above response, Enbridge develops Environmental Reports that meet the requirements outlined in the Ontario Energy Board's "Environmental Guidelines for Hydrocarbon Pipelines and Facilities in
Concern, amphibian feeding behavior can be depressed as a result of ozone exposure 5. Ozone impacts on Species of Conservation Concern must be carefully analyzed. 3.5.11 Built The MHSTCI Criteria for Evaluating Potential for Built Heritage Resources and Cultural Heritage Landscapes Resources and Cultural Heritage Checklist is used to identify protected and potential Enbridge takes GHG emissions seriously, and as mentioned above, has ESG targets and is developing and implementing a scope 1 and 2 GHG emission reduction strategy. The MHSTCI Checklist is a high-level desktop review to determine potential cultural heritage value. Using historic, topographic, and existing mapping of the Study Area, the area was examined for undisturbed natural areas, 19th		Based on this review, 20 threatened and endangered species have ranges that overlap the Study Area, including 2 species of reptile, 9 species of breeding birds, 3 species of mammal, 4 species of invertebrates, and 2 species of plants as shown in Table 3.4. Exact locations of species occurrences are not available from these atlases, and the potential for species to be present is limited by habitat suitability and availability. Therefore, the identified species recorded from these atlases may not occur in the Study Area. Consistent with the above comment, the presence of sensitive habitat for Species of Conservation Concern raises a need to carefully analyze the impacts of ground-level axone that results from the oxidization of fugitive methane emissions on these species. As only a	in methane emissions as a result of the project. As mentioned above, Enbridge will be completing additional field studies which upon completion of the surveys will decipher which species and habitat are present within the project study area. Fugitive emissions resulting from the company's operations are calculated and reported under the applicable federal and provincial GHG reporting programs. Only those pollutants that are required to be calculated and reported are included, which does not include ground-level ozone. Consistent with the above response, Enbridge develops Environmental Reports that meet the requirements outlined in the Ontario Energy Board's "Environmental Guidelines for Hydrocarbon Pipelines and Facilities in Ontario, 2016" (the Guidelines). The Guidelines do not
depressed as a result of ozone exposure 3. Ozone impacts on Species of Conservation Concern must be carefully analyzed. 3.5.11 Built The MHSTCI Criteria for Evaluating Potential for Built Heritage Resources and Cultural Heritage Landscapes Resources and Checklist is used to identify protected and potential Cultural Heritage Checklist is used to identify protected and potential above, has ESG targets and is developing and implementing a scope 1 and 2 GHG emission reduction strategy. The MHSTCI Checklist is a high-level desktop review to determine potential cultural heritage value. Using historic, topographic, and existing mapping of the Study Area, the area was examined for undisturbed natural areas, 19th		Based on this review, 20 threatened and endangered species have ranges that overlap the Study Area, including 2 species of reptile, 9 species of breeding birds, 3 species of mammal, 4 species of invertebrates, and 2 species of plants as shown in Table 3.4. Exact locations of species occurrences are not available from these atlases, and the potential for species to be present is limited by habitat suitability and availability. Therefore, the identified species recorded from these atlases may not occur in the Study Area. Consistent with the above comment, the presence of sensitive habitat for Species of Conservation Concern raises a need to carefully analyze the impacts of ground-level ozone that results from the oxidization of fugitive methane emissions on these species. As only a single example of the many potential impacts of ozone	in methane emissions as a result of the project. As mentioned above, Enbridge will be completing additional field studies which upon completion of the surveys will decipher which species and habitat are present within the project study area. Fugitive emissions resulting from the company's operations are calculated and reported under the applicable federal and provincial GHG reporting programs. Only those pollutants that are required to be calculated and reported are included, which does not include ground-level ozone. Consistent with the above response, Enbridge develops Environmental Reports that meet the requirements outlined in the Ontario Energy Board's "Environmental Guidelines for Hydrocarbon Pipelines and Facilities in Ontario, 2016" (the Guidelines). The Guidelines do not currently have requirements relating to impacts of
impacts on Species of Conservation Concern must be carefully analyzed. 3.5.11 Built The MHSTCI Criteria for Evaluating Potential for Built Heritage Resources and Cultural Heritage Landscapes (the Checklist) was completed for the Study Area. The Cultural Heritage Checklist is used to identify protected and potential Cultural Heritage a scope 1 and 2 GHG emission reduction strategy. The MHSTCI Checklist is a high-level desktop review to determine potential cultural heritage value. Using historic, topographic, and existing mapping of the Study Area, the area was examined for undisturbed natural areas, 19th		Based on this review, 20 threatened and endangered species have ranges that overlap the Study Area, including 2 species of reptile, 9 species of breeding birds, 3 species of mammal, 4 species of invertebrates, and 2 species of plants as shown in Table 3.4. Exact locations of species occurrences are not available from these atlases, and the potential for species to be present is limited by habitat suitability and availability. Therefore, the identified species recorded from these atlases may not occur in the Study Area. Consistent with the above comment, the presence of sensitive habitat for Species of Conservation Concern raises a need to carefully analyze the impacts of ground-level ozone that results from the oxidization of fugitive methane emissions on these species. As only a single example of the many potential impacts of ozone on the noted SAR and Species of Conservation	in methane emissions as a result of the project. As mentioned above, Enbridge will be completing additional field studies which upon completion of the surveys will decipher which species and habitat are present within the project study area. Fugitive emissions resulting from the company's operations are calculated and reported under the applicable federal and provincial GHG reporting programs. Only those pollutants that are required to be calculated and reported are included, which does not include ground-level ozone. Consistent with the above response, Enbridge develops Environmental Reports that meet the requirements outlined in the Ontario Energy Board's "Environmental Guidelines for Hydrocarbon Pipelines and Facilities in Ontario, 2016" (the Guidelines). The Guidelines do not currently have requirements relating to impacts of emissions on terrestrial or aquatic species, however,
carefully analyzed. 3.5.11 Built The MHSTCI Criteria for Evaluating Potential for Built Heritage Resources and Cultural Heritage Landscapes (the Checklist is used to identify protected and potential cultural heritage value. Using historic, topographic, and existing mapping of the Study Area, the Cultural Heritage Checklist is used to identify protected and potential area was examined for undisturbed natural areas, 19th		Based on this review, 20 threatened and endangered species have ranges that overlap the Study Area, including 2 species of reptile, 9 species of breeding birds, 3 species of mammal, 4 species of invertebrates, and 2 species of plants as shown in Table 3.4. Exact locations of species occurrences are not available from these atlases, and the potential for species to be present is limited by habitat suitability and availability. Therefore, the identified species recorded from these atlases may not occur in the Study Area. Consistent with the above comment, the presence of sensitive habitat for Species of Conservation Concern raises a need to carefully analyze the impacts of ground-level ozone that results from the oxidization of fugitive methane emissions on these species. As only a single example of the many potential impacts of ozone on the noted SAR and Species of Conservation Concern, amphibian feeding behavior can be	in methane emissions as a result of the project. As mentioned above, Enbridge will be completing additional field studies which upon completion of the surveys will decipher which species and habitat are present within the project study area. Fugitive emissions resulting from the company's operations are calculated and reported under the applicable federal and provincial GHG reporting programs. Only those pollutants that are required to be calculated and reported are included, which does not include ground-level ozone. Consistent with the above response, Enbridge develops Environmental Reports that meet the requirements outlined in the Ontario Energy Board's "Environmental Guidelines for Hydrocarbon Pipelines and Facilities in Ontario, 2016" (the Guidelines). The Guidelines do not currently have requirements relating to impacts of emissions on terrestrial or aquatic species, however, Enbridge takes GHG emissions seriously, and as mentioned
3.5.11 Built The MHSTCI Criteria for Evaluating Potential for Built Heritage Heritage Resources and Cultural Heritage Landscapes Resources and (the Checklist) was completed for the Study Area. The Cultural Heritage Checklist is used to identify protected and potential The MHSTCI Checklist is a high-level desktop review to determine potential cultural heritage value. Using historic, topographic, and existing mapping of the Study Area, the area was examined for undisturbed natural areas, 19th		Based on this review, 20 threatened and endangered species have ranges that overlap the Study Area, including 2 species of reptile, 9 species of breeding birds, 3 species of mammal, 4 species of invertebrates, and 2 species of plants as shown in Table 3.4. Exact locations of species occurrences are not available from these atlases, and the potential for species to be present is limited by habitat suitability and availability. Therefore, the identified species recorded from these atlases may not occur in the Study Area. Consistent with the above comment, the presence of sensitive habitat for Species of Conservation Concern raises a need to carefully analyze the impacts of ground-level acone that results from the oxiditation of fugitive methane emissions on these species. As only a single example of the many potential impacts of ozone on the noted SAR and Species of Conservation Concern, amphibian feeding behavior can be depressed as a result of ozone exposure 5. Ozone	in methane emissions as a result of the project. As mentioned above, Enbridge will be completing additional field studies which upon completion of the surveys will decipher which species and habitat are present within the project study area. Fugitive emissions resulting from the company's operations are calculated and reported under the applicable federal and provincial GHG reporting programs. Only those pollutants that are required to be calculated and reported are included, which does not include ground-level ozone. Consistent with the above response, Enbridge develops Environmental Reports that meet the requirements outlined in the Ontario Energy Board's "Environmental Guidelines for Hydrocarbon Pipelines and Facilities in Ontario, 2016" (the Guidelines). The Guidelines do not currently have requirements relating to impacts of emissions on terrestrial or aquatic species, however, Enbridge takes GHG emissions seriously, and as mentioned above, has ESG targets and is developing and implementing
Heritage Heritage Resources and Cultural Heritage Landscapes Resources and (the Checklist) was completed for the Study Area. The Cultural Heritage Checklist is used to identify protected and potential determine potential cultural heritage value. Using historic, topographic, and existing mapping of the Study Area, the area was examined for undisturbed natural areas, 19th		Based on this review, 20 threatened and endangered species have ranges that overlap the Study Area, including 2 species of reptile, 9 species of breeding birds, 3 species of mammal, 4 species of invertebrates, and 2 species of plants as shown in Table 3.4. Exact locations of species occurrences are not available from these atlases, and the potential for species to be present is limited by habitat suitability and availability. Therefore, the identified species recorded from these atlases may not occur in the Study Area. Consistent with the above comment, the presence of sensitive habitat for Species of Conservation Concern raises a need to carefully analyze the impacts of ground-level ozone that results from the oxidization of fugitive methane emissions on these species. As only a single example of the many potential impacts of ozone on the noted SAR and Species of Conservation Concern, amphibian feeding behavior can be depressed as a result of ozone exposure 5. Ozone impacts on Species of Conservation Concern must be	in methane emissions as a result of the project. As mentioned above, Enbridge will be completing additional field studies which upon completion of the surveys will decipher which species and habitat are present within the project study area. Fugitive emissions resulting from the company's operations are calculated and reported under the applicable federal and provincial GHG reporting programs. Only those pollutants that are required to be calculated and reported are included, which does not include ground-level ozone. Consistent with the above response, Enbridge develops Environmental Reports that meet the requirements outlined in the Ontario Energy Board's "Environmental Guidelines for Hydrocarbon Pipelines and Facilities in Ontario, 2016" (the Guidelines). The Guidelines do not currently have requirements relating to impacts of emissions on terrestrial or aquatic species, however, Enbridge takes GHG emissions seriously, and as mentioned above, has ESG targets and is developing and implementing
Cultural Heritage Checklist is used to identify protected and potential area was examined for undisturbed natural areas, 19th	Risk	Based on this review, 20 threatened and endangered species have ranges that overlap the Study Area, including 2 species of reptile, 9 species of breeding birds, 3 species of mammal, 4 species of invertebrates, and 2 species of plants as shown in Table 3.4. Exact locations of species occurrences are not available from these atlases, and the potential for species to be present is limited by habitat suitability and availability. Therefore, the identified species recorded from these atlases may not occur in the Study Area. Consistent with the above comment, the presence of sensitive habitat for Species of Conservation Concern raises a need to carefully analyze the impacts of ground-level ozone that results from the oxidization of fugitive methane emissions on these species. As only a single example of the many potential impacts of ozone on the noted SAR and Species of Conservation Concern, amphibian feeding behavior can be depressed as a result of ozone exposure 5. Ozone impacts on Species of Conservation Concern must be carefully analyzed.	in methane emissions as a result of the project. As mentioned above, Enbridge will be completing additional field studies which upon completion of the surveys will decipher which species and habitat are present within the project study area. Fugitive emissions resulting from the company's operations are calculated and reported under the applicable federal and provincial GHG reporting programs. Only those pollutants that are required to be calculated and reported are included, which does not include ground-level ozone. Consistent with the above response, Enbridge develops Environmental Reports that meet the requirements outlined in the Ontario Energy Board's "Environmental Guidelines for Hydrocarbon Pipelines and Facilities in Ontario, 2016" (the Guidelines). The Guidelines do not currently have requirements relating to impacts of emissions on terrestrial or aquatic species, however, Enbridge takes GHG emissions seriously, and as mentioned above, has ESG targets and is developing and implementing a scope 1 and 2 GHG emission reduction strategy.
" "	Risk 3.5.11 Built	Based on this review, 20 threatened and endangered species have ranges that overlap the Study Area, including 2 species of reptile, 9 species of breeding birds, 3 species of mammal, 4 species of invertebrates, and 2 species of plants as shown in Table 3.4. Exact locations of species occurrences are not available from these atlases, and the potential for species to be present is limited by habitat suitability and availability. Therefore, the identified species recorded from these atlases may not occur in the Study Area. Consistent with the above comment, the presence of sensitive habitat for Species of Conservation Concern raises a need to carefully analyze the impacts of ground-level acone that results from the oxidization of fugitive methane emissions on these species. As only a single example of the many potential impacts of ozone on the noted SAR and Species of Conservation Concern, amphibian feeding behavior can be depressed as a result of acone exposure 5. Ozone impacts on Species of Conservation Concern must be carefully analyzed. The MHSTCI Criteria for Evaluating Potential for Built	in methane emissions as a result of the project. As mentioned above, Enbridge will be completing additional field studies which upon completion of the surveys will decipher which species and habitat are present within the project study area. Fugitive emissions resulting from the company's operations are calculated and reported under the applicable federal and provincial GHG reporting programs. Only those pollutants that are required to be calculated and reported are included, which does not include ground-level ozone. Consistent with the above response, Enbridge develops Environmental Reports that meet the requirements outlined in the Ontario Energy Board's "Environmental Guidelines for Hydrocarbon Pipelines and Facilities in Ontario, 2016" (the Guidelines). The Guidelines do not currently have requirements relating to impacts of emissions on terrestrial or aquatic species, however, Enbridge takes GHG emissions seriously, and as mentioned above, has ESG targets and is developing and implementing a scope 1 and 2 GHG emission reduction strategy. The MHSTCI Checklist is a high-level desktop review to
Landscapes century Euro-Canadian settlement, and modern infill (such	Risk 3.5.11 Built Heritage Resources and	Based on this review, 20 threatened and endangered species have ranges that overlap the Study Area, including 2 species of reptile, 9 species of breeding birds, 3 species of mammal, 4 species of invertebrates, and 2 species of plants as shown in Table 3.4. Exact locations of species occurrences are not available from these atlases, and the potential for species to be present is limited by habitat suitability and availability. Therefore, the identified species recorded from these atlases may not occur in the Study Area. Consistent with the above comment, the presence of sensitive habitat for Species of Conservation Concern raises a need to carefully analyze the impacts of ground-level ozone that results from the oxidization of fugitive methane emissions on these species. As only a single example of the many potential impacts of ozone on the noted SAR and Species of Conservation Concern, amphibian feeding behavior can be depressed as a result of ozone exposure 5. Ozone impacts on Species of Conservation Concern must be carefully analyzed. The MHSTCI Criteria for Evaluating Potential for Built Heritage Resources and Cultural Heritage Landscapes [the Checklist] was completed for the Study Area. The	in methane emissions as a result of the project. As mentioned above, Enbridge will be completing additional field studies which upon completion of the surveys will decipher which species and habitat are present within the project study area. Fugitive emissions resulting from the company's operations are calculated and reported under the applicable federal and provincial GHG reporting programs. Only those pollutants that are required to be calculated and reported are included, which does not include ground-level ozone. Consistent with the above response, Enbridge develops Environmental Reports that meet the requirements outlined in the Ontario Energy Board's "Environmental Guidelines for Hydrocarbon Pipelines and Facilities in Ontario, 2016" (the Guidelines). The Guidelines do not currently have requirements relating to impacts of emissions on terrestrial or aquatic species, however, Enbridge takes GHG emissions seriously, and as mentioned above, has ESG targets and is developing and implementing a scope 1 and 2 GHG emission reduction strategy. The MHSTCI Checklist is a high-level desktop review to determine potential cultural heritage value. Using historic, topographic, and existing mapping of the Study Area, the
	3.5.11 Built Heritage Resources and Cultural Heritage	Based on this review, 20 threatened and endangered species have ranges that overlap the Study Area, including 2 species of reptile, 9 species of breeding birds, 3 species of mammal, 4 species of invertebrates, and 2 species of plants as shown in Table 3.4. Exact locations of species occurrences are not available from these atlases, and the potential for species to be present is limited by habitat suitability and availability. Therefore, the identified species recorded from these atlases may not occur in the Study Area. Consistent with the above comment, the presence of sensitive habitat for Species of Conservation Concern raises a need to carefully analyze the impacts of ground-level ozone that results from the oxidization of fugitive methane emissions on these species. As only a single example of the many potential impacts of ozone on the noted SAR and Species of Conservation Concern, amphibian feeding behavior can be depressed as a result of ozone exposure 5. Ozone impacts on Species of Conservation Concern must be carefully analyzed. The MHSTCI Criteria for Evaluating Potential for Built Heritage Resources and Cultural Heritage Landscapes [the Checklist] was completed for the Study Area. The	in methane emissions as a result of the project. As mentioned above, Enbridge will be completing additional field studies which upon completion of the surveys will decipher which species and habitat are present within the project study area. Fugitive emissions resulting from the company's operations are calculated and reported under the applicable federal and provincial GHG reporting programs. Only those pollutants that are required to be calculated and reported are included, which does not include ground-level ozone. Consistent with the above response, Enbridge develops Environmental Reports that meet the requirements outlined in the Ontario Energy Board's "Environmental Guidelines for Hydrocarbon Pipelines and Facilities in Ontario, 2016" (the Guidelines). The Guidelines do not currently have requirements relating to impacts of emissions on terrestrial or aquatic species, however, Enbridge takes GHG emissions seriously, and as mentioned above, has ESG targets and is developing and implementing a scope 1 and 2 GHG emission reduction strategy. The MHSTCI Checklist is a high-level desktop review to determine potential cultural heritage value. Using historic, topographic, and existing mapping of the Study Area, the area was examined for undisturbed natural areas, 19th

cultural heritage resources in the Study Area and make recommendations for future work,

as appropriate. The Checklist completed for the Project identified two indicators of cultural heritage value or interest (CHVI) in the Study Area. Results of the Checklist are included in Table 3.9 and the completed Checklist is included in Appendix F.

Can Enbridge please clarify if Indigenous Cultural Heritage Landscapes have been specifically considered? Cultural heritage landscapes are mentioned, but there is no elaboration on these in relation to Indigenous communities. The following Provincial Policy Statement (2020) definition of a "Cultural Heritage Landscape" (emphasis is ours) is especially relevant:

"Means a defined geographical area that may have been modified by human activity and is identified as having cultural heritage value or interest by a community, including an Indigenous community. The area may include features such as buildings, structures, spaces, views, archaeological sites or natural elements that are valued together for their interrelationship, meaning or association. Cultural heritage landscapes may be properties that have been determined to have cultural heritage value or interest under the Ontario Heritage Act or have been included on federal and/or international registers, and/or protected through official plan, zoning by-law, or other land use planning mechanisms."

as structures and roadways]. The Checklist determined the potential for cultural heritage value and a Cultural Heritage Report: Existing Conditions and Preliminary Impact Assessment (CHECPIA) was recommended. The CHECPIA will include further examination of the Study Area, including the consideration for indigenous Cultural Heritage Landscapes, based on the background research, site visit, and consultation undertaken with the MSIFN.

Since the completion of the MHSTCI Checklist, we have reexamined the Checklist, and given the presence of Miller Creek, and the archaeological resource potential determined in the Stage 1 Archaeological Assessment: Selwyn Community Expansion Project, we have revised the checklist to include indicator 5c. "contains or is part of a cultural heritage landscape," as potential value, until this can be confirmed during the CHECPIA.

Wildlife Habitat, Wildlife, and Species at Risk Section 3.4.3 Shallow marshes, ponds or watercourses identified within the Study Area may have the potential to provide habitat for Blanding's Turtle or other turtle SOCC. Regulatory requirements for Blanding's Turtle are at the discretion of the MECP, with recommended mitigation measures outlined below.

- Implement ESC measures as outlined in this table to protect turtle habitat (wetlands).
- Exclusion fencing (e.g., silt fence) should be erected on both sides of the road prior to activities occurring during the active season (e.g., April 1 – September 30) in areas identified as having turties (30 m for SOCC species, 250 m for Blanding's turtie) or as being high potential, such as stream/river crossings, lake shores, ponds, wetlands, dips or valleys between rock outcrops, wetted ditches connected to natural water
- Exclusion fencing should be installed prior to the sensitive nesting season (May 1 and June 30) if activities are anticipated to occur throughout this period to prevent turtles from entering and/or nesting; or pre-screening can be completed to avoid nests if work must begin during nesting season.
- No heavy machinery should be permitted on the shoulder of the road past the exclusion fencing to prevent compaction and prevent destruction of nests and habitat
- Where possible, restrict construction activities within 30 m of a nesting site.

The use of silt fencing is unlikely to be sufficient for effectively excluding reptiles and amphibians from work areas. The impacts of road mortality on reptile and amphibian populations within the study area are immense and must be prioritized. Exclusion fencing (where required) will be established to meet the standards identified in the Province of Ontario's Reptile and Amphibian Exclusion Fencing guidelines available at:

https://www.ontario.ca/page/reptile-and-amphibianexclusion-fencing

Exclusion fencing will be monitored daily by on-site Enbridge Inspectors and weekly by qualified Environmental Inspectors. Observed deficiencies will be addressed immediately.

Temporary workspace (TWS) along the alignment will be minimized primarily by p installing the pipeline by horizontal directional drilling (HDD). TWS areas will be small and will generally be isolated from each other and should not act as a barrier between habitats required to carry out their various life cycle events.

Enbridge Gas Inc.	Michael Thomas Mississaugas of Scugog Island First	Acknowledged and updated.
Selwyn	Nation	
Community	Community Consultation	
Expansion Project	Specialist	
- Indigenous	22521 Island Road, RR#5 Port Perry ON L9L 186 905-	
Communities	985-3337, ext. 229 905-985-8828	
Contact List -	mthomas@scuqoqfirstnation.com	
PAGE 112		
	Please note that this contact information is outdated.	
	This contact should be replaced with the MSIFN	
	Consultation Office via	
	consultation@scueoefirstnation.com	
7.0 MONITORING	Recommendations and commitments made in this ER	As detailed above, Enbridge will be completing additional
AND		
CONTINGENCY	and other applicable permits and reports should be	field studies which will identify the need for further
PLANS	incorporated into an EPP detailing construction	permitting and additional mitigation measures.
7 1 MONITORING	activity. The EPP should also include site and feature	The results of these studies and additional mitigation
7.1 MONITORING	specific mitigation. The EPP should become part of the	
	contract specification with the contractor selected to	measures will be included in the EPP. MSIFN will have the
	construct the project, as noted in Section 5.8.4 of the	opportunity to participate in these field studies and/or
	OEB Environmental Guidelines (2016).	review reports, if desired.
	Please keep MSIFN up to date with the drafting of the	
	Environmental Protection Plan (EPP). Enbridge Gas	
	should provide the EPP to MSIFN and other interested	
	WTFNs for review and comment several weeks prior	
	to commencing construction. There may be interest in	
	fielding environmental monitors if deemed necessary	
	by MSIFN leadership.	

Filed: 2023-01-18 EB-2022-0156 Exhibit I Tab 1 Schedule 1 Page 1 of 1

CONDITIONS OF APPROVAL

1. The OEB has developed standard conditions that are typically imposed in leave to construct approvals. Enbridge Gas has reviewed these standard conditions and has not identified any additional or revised conditions that the Company wishes to propose for this Project.

¹ Standard conditions of approval are included in Schedule 1 of the OEB's standard issues list for leave to construct applications: https://www.oeb.ca/sites/default/files/issues-list-LTC-natural-gas.pdf