Dave Janisse Technical Manager Regulatory Affairs

tel 519-436-5442 dave.janisse@enbridge.com

Enbridge Gas Inc. 50 Keil Drive North, Canada

VIA EMAIL and RESS

May 26, 2022

Nancy Marconi Registrar Ontario Energy Board 2300 Yonge Street, Suite 2700 Toronto, Ontario, M4P 1E4

Dear Nancy Marconi:

Re: Enbridge Gas Inc. ("Enbridge Gas") Ontario Energy Board ("OEB") File No. EB-2022-0003 NPS 20 Waterfront Relocation Project - Interrogatory Responses

In accordance with Procedural Order No. 1, attached please find interrogatory responses of Enbridge Gas for the NPS 20 Waterfront Relocation Project.

If you have any questions, please contact the undersigned.

Sincerely,

(Original Digitally Signed)

Dave Janisse Technical Manager, Leave to Construct Applications

Filed: 2022-05-26 EB-2022-0003 Exhibit I.STAFF.1 Page 1 of 2

ENBRIDGE GAS INC.

Answer to Interrogatory from OEB Staff ("STAFF")

INTERROGATORY

Reference:

Exhibit B, Tab 1, Schedule 1, Page 6
Exhibit B, Tab 1, Schedule 3, Page 1
Exhibit D, Tab 1, Schedule 1, Attachment 1

Preamble:

In a letter from the City of Toronto to Enbridge Gas dated July 29, 2021, the City of Toronto stated that it is prepared to allow Enbridge Gas to remain on the existing Keating Railway Bridge until April 30, 2023. The City of Toronto also stated that it is prepared to permit Enbridge Gas to relocate its pipeline to a permanent location on the Keating Rail Bridge utility corridor on terms and conditions that would be contained in a mutually acceptable long-term license. Among other matters, the City of Toronto said the licence should address a proportionate contribution by Enbridge Gas to the capital maintenance and repair of the new utility corridor.

To date, Enbridge Gas has not filed a copy of any licence granted to it by the City of Toronto for use of the new utility corridor.

Question:

- a) When does Enbridge Gas anticipate that the licence agreement will be executed? Has a draft licence agreement been prepared? If so, can Enbridge Gas file the draft as part of its interrogatory responses. If not, why not?
- b) What will be the term of the licence agreement? What are the terms on which the licence may be renewed, and can the City of Toronto refuse to renew it? Can the licence be terminated by the City of Toronto before it expires? What are the implications for ratepayers if the City of Toronto refuses to renew the licence, terminates the licence, or requires Enbridge Gas to relocate its pipeline from the new utility corridor when the term of the licence expires?
- c) Have the terms and conditions relating to the "proportionate contribution" to the capital maintenance and repair of the new utility corridor been addressed? If so,

Filed: 2022-05-26 EB-2022-0003 Exhibit I.STAFF.1 Page 2 of 2

please briefly describe the terms and conditions and provide an estimate for the amount of the contribution. If not, please briefly describe the anticipated terms and conditions and provide an estimate for the amount of the contribution.

Response

- a) The license agreement which will permit Enbridge Gas to relocate its pipeline to a permanent location on the newly constructed Keating Railway Bridge utility corridor is still under negotiation with the City of Toronto. Enbridge Gas expects to finalize this agreement by the end of August 2022.
- b) and c) Terms and conditions under the licence agreement are still being finalized, and therefore Enbridge Gas is unable to provide this information at this time.

Filed: 2022-05-26 EB-2022-0003 Exhibit I.STAFF.2 Page 1 of 2

ENBRIDGE GAS INC.

Answer to Interrogatory from OEB Staff ("STAFF")

INTERROGATORY

Reference:

Exhibit C, Tab 1, Schedule 1, Pages 5-7

Preamble:

Enbridge Gas re-assessed several alternatives that were initially assessed as part of its original application including micro-tunnelling, station relocations or enhancements, etc. 1 Enbridge Gas noted that the Integrated Resource Planning (IRP) framework states that if an identified system constraint/need must be met in under three years then an IRP evaluation is not required, 2 and that Waterfront Toronto requires the removal of the existing gas main from the Keating Railway Bridge to the south side of the Lake Shore Bridge by April 30, 2023 (which is less than three years). Finally, Enbridge Gas states that, since the existing gas main is embedded within its distribution network, there is no ability for a third-party natural gas market participant to deliver gas directly to the region served by the existing natural gas main. Therefore, market-based supply side alternatives do not exist to meet the Project need.

There is no evidence to suggest whether Enbridge Gas considered replacing the existing pipeline with a smaller diameter pipeline as an alternative to a like-for-like replacement.

Question:

Did Enbridge Gas assess the alternative of replacing the existing NPS 20 pipeline with a smaller than NPS 20 diameter pipeline? If so, what where the results of that assessment? If not, why not?

¹ EB-2020-0198, Exhibit B-1-1

² EB-2020-0091, Decision and Order, July 22, 2021

Filed: 2022-05-26 EB-2022-0003 Exhibit I.STAFF.2 Page 2 of 2

Response

Enbridge Gas assessed the replacement of the existing NPS 20 pipeline with a smaller diameter pipeline as part of this Project. Enbridge Gas determined that a reduction to NPS 16 would cause the flow velocity to double, increasing restriction through the pipeline and reducing capacity to the area of benefit shown in Exhibit B, Tab 1, Schedule 1, Figure 3. This is consistent with previous assessments completed for the Company's NPS 20 Replacement Cherry to Bathurst Project, where Enbridge Gas ran additional scenarios to determine if the Cherry to Bathurst segment of the KOL pipeline could be downsized to NPS 16 and determined that minimum system pressures could not be maintained at or greater than 100 psig in any of the scenarios.³

Furthermore, reducing the size of the NPS 20 gas main spanning the Keating Railway Bridge would preclude Enbridge Gas from being able to complete in-line inspections on the Lisgar to Station B portion of the KOL.

_

³ EB-2020-0136, Exhibit B, Tab 1, Schedule 1, p. 19-25.

Filed: 2022-05-26 EB-2022-0003 Exhibit I.STAFF.3 Page 1 of 6

ENBRIDGE GAS INC.

Answer to Interrogatory from OEB Staff ("STAFF")

INTERROGATORY

Reference:

Exhibit D, Tab 1, Schedule 1, Pages 1 to 4

Preamble:

The total cost for the Project is estimated to be \$23.5 million, less a contribution from Waterfront Toronto of \$5.0 million, for a net Project cost of \$18.5 million. Waterfront Toronto will also be responsible for the costs it incurs related to consulting and construction services to design and construct a new utility corridor on the Keating Rail bridge, the estimated value of which is approximately \$3 million.

Enbridge Gas says that the cost estimate for the Project includes a 30.0% contingency applied to all direct capital and abandonment costs to reflect the preliminary design stage of the Project. Enbridge Gas says that this contingency amount has been calculated based on the risk profile of the Project and is consistent with contingency amounts calculated for similar Enbridge Gas projects – specifically, the NPS 20 Cherry to Bathurst Replacement Project³ and the St. Laurent North Replacement Project⁴.

Enbridge Gas says that it has prudently managed the potential ratepayer impacts of the Project by determining a new, lower cost preferred alternative and negotiating a fair contribution to the Project from Waterfront Toronto.

OEB staff prepared the following summary table to facilitate a comparison of the costs between the Cherry to Bathurst Replacement Project, the St. Laurent North Replacement Project and the Waterfront Relocation Project.

³ EB-2020-0136

⁴ EB-2020-0293

Project	Cherry to Bathurst	St. Laurent North Ph-3	St. Laurent North Ph-4	Waterfront Relocation
Docket	EB-2020-0136	EB-2020-0293	EB-2020-0293	EB-2022-0003
NPS	20	2, 4, 6, 12, 16	4, 12	20
Material	Steel	Steel & Plastic	Steel & Plastic	Steel
Length (m)	4,500	13,713	6,100	350
Material Costs	\$3,486,320	\$358,484	\$1,268,313	\$2,531,319
Labour Costs	\$71,820,730	\$20,369,317	\$49,053,572	\$10,176,815
External Permiting & Land Costs	\$1,055,700	\$6,303	\$687,387	\$20,241
Outside Service Costs	\$5,199,780	\$2,783,359	\$4,523,815	\$2,230,858
Direct Overhead Costs	\$950,975	\$531,061	\$605,700	\$272,759
Sub-Total	\$82,513,505	\$24,048,524	\$56,138,787	\$15,231,992
Contingency %	30.0	14.1	29.5	30.0
Budgeted Contingency	\$24,754,052	\$3,384,108	\$16,551,960	\$4,569,598
Indirect Overhead Costs	\$24,073,159	\$5,647,458	\$15,228,034	\$3,251,073
Interest During Construction	\$1,707,176	\$348,748	\$673,345	\$407,708
Total Project Costs	\$133,047,922	\$33,428,852	\$88,592,155	\$23,460,401
Unit Cost (\$/m)	\$29,566	\$2,438	\$14,523	\$67,030

Question:

a) Please confirm that Enbridge Gas is responsible for the costs to physically remove the existing pipeline from the Keating Railway Bridge and the temporary bypass from the Lakeshore Bridge. If this cannot be confirmed, please clarify who is responsible for those costs. If known, please provide the separate estimated costs to physically remove the existing pipeline from the Keating Railway Bridge and the temporary bypass from the Lakeshore Bridge.

b) Please explain:

- i. The rationale for a \$5 million contribution by Waterfront Toronto as opposed to some other amount.
- ii. Why the City of Toronto has not committed any capital funding toward the Project?
- iii. Whether the City of Toronto is contributing any capital funding toward the new utility corridor. If so, how much?
- c) Please discuss the costs of the Waterfront Relocation Project relative to the Cherry to Bathurst Replacement Project and the St. Laurent North Replacement Project. Please explain why the costs of the Waterfront Relocation Project are reasonable relative to the lower per unit costs of the two comparator projects. Please reference in the response such considerations as pipeline material and diameter, construction methods and risks.

Filed: 2022-05-26 EB-2022-0003 Exhibit I.STAFF.3 Page 3 of 6

- d) If the Cherry to Bathurst Replacement Project and the St. Laurent North Replacement Project are not appropriate comparator projects, please provide alternative comparator projects and discuss how they demonstrate that the costs of the Waterfront Relocation Project are reasonable.
- e) What estimation standard was used in the development of the Project costs (e.g., American Association of Cost Engineers)? What maturity level is the cost estimate (i.e., what class is the estimate)?
- f) Please identify and briefly describe any risks associated with the Project and explain how the proposed contingency budget is appropriate and consistent with the identified risks.
- g) Please identify and describe the controls that would be used to help manage costs after the OEB issues its decision (e.g., fixed bid contract, Owner's Engineer).

Response:

a) Waterfront Toronto is responsible for the cost of removing and disposing of the abandoned gas main on the existing Keating Railway Bridge. Enbridge Gas is responsible for cost and expense associated with removing and disposing of the abandoned gas main from the Temporary Bypass.

The Company has not prepared a cost estimate for removing and disposing the abandoned gas main from the Keating Railway Bridge, as it is the responsibility of Waterfront Toronto to complete this work. The estimated cost of removing and disposing of the Temporary Bypass is approximately \$2.1 million. This includes removal of the above-ground portions of the Temporary Bypass and abandoning-in-place the underground portions of the Temporary Bypass.

b)

i. The \$5 million contribution to Project cost from Waterfront Toronto is the maximum amount that Waterfront Toronto would agree to. The contribution was made in addition to Waterfront Toronto assuming the costs of disposing the abandoned the gas main on the existing Keating Railway Bridge and for the construction/consulting activities associated with building the utility corridor on the newly constructed bridge. The negotiations with Waterfront Toronto were informed and constrained by the specific circumstances necessitating the relocation of the pipeline including: (a) the termination of the license to occupy the railway bridge; (b) the need to maintain a secure supply for Enbridge Gas's

Filed: 2022-05-26 EB-2022-0003 Exhibit I.STAFF.3 Page 4 of 6

customers; (c) the judgement of the court in the City of Toronto Application; (d) the OEB's decision in EB-2020-0198 regarding its ability to require contributions from Waterfront Toronto; and (e) the separate legal status of Waterfront Toronto and the City of Toronto. In the end, the cash contribution is part of a total package which includes schedule accommodation to enable the current proposed Project at a much lower total cost than other alternatives, and significant non-cash contributions.

- ii. The budget for the PLFPEI project is maintained by Waterfront Toronto. All three levels of government have contributed to the funding of Waterfront Toronto, including the City of Toronto. The City of Toronto is an indirect contributor of the PLFPEI project, and therefore an indirect contributor to the \$5 million contribution to the Project.
- iii. The utility corridor is part of the PLFPEI project which is funded by all three levels of government (including the City of Toronto).
- c) Project cost estimates are created specific to the unique circumstances surrounding each project, and therefore unit cost comparisons are not always an appropriate metric to compare different projects. In pipeline installation projects, tie-ins represent the largest costs per meter for the project due to the technical complexity associated with the work. In the instance of this Project, there are four tie-ins required (two for the Temporary Bypass and two for the Permanent Relocation) instead of the typical two, which increased the overall per-meter costs along with the additional costs of multiple mobilization and demobilization activities. This effect is exacerbated due to the short lengths of each installation, as the Project does not benefit from the economies of scale that can be shown on longer pipeline installations.

Costs relative to the St. Laurent project are further increased on a per-meter basis due to the complexities associated with installing NPS 20 gas main as compared to smaller diameters and different materials.

As outlined in Exhibit C, Tab 1, Schedule 1, the proposed Project is the lowest cost alternative that will allow the relocation to occur within the timing of PLFPEI project.

d) The Project is unique as in both the Temporary Bypass and the Permanent Relocation has above grade installation, which differs from most projects. However, a similar project that required a shorter length of pipe to be installed is the Don River NPS 30 Replacement Project (EB-2018-0108). Enbridge Gas reproduced OEB staff's table below to include a comparison of per meter costs.

Filed: 2022-05-26 EB-2022-0003 Exhibit I.STAFF.3 Page 5 of 6

Project	Don River NPS 30 Replacement Project	Waterfront Toronto Relocation Project
Docket	EB-2018-0108	EB-2022-0003
NPS	30	20
Material	Steel	Steel
Length (m)	326	350
Material Costs	\$679,569	\$2,531,319
Labour Costs	\$17,481,147	\$10,176,815
External Permitting & Land Costs	\$4,823,230	\$20,241
Outside Services Costs	Included in Labour Costs	\$2,230,858
Direct Overhead Costs	\$754,045	\$272,759
Sub-Total	\$23,706,759	\$15,231,992
Contingency %	30.0	30.0
Budgeted Contingency	\$5,842,647 ⁵	\$4,569,598
Indirect Overhead Costs	Not included in Post Construction financial report	\$3,251,073
Interest During Construction	Not included in Post Construction financial report	\$407,708
Total Project Costs	\$23,706,759	\$23,460,401
Unit Cost (\$/m)	\$72,720	\$67,030

- e) The estimate standard used by Enbridge Gas is the American Association of Cost Engineers International Cost Estimate Classification System. The Project cost estimate is a Class 4 estimate.
- f) The contingency amount applied to the Project is reflective of the status of project development, project risk profile and expected construction characteristics. As the Project is to be constructed in an urban environment, construction is occurring on several bridges, and work is being completed in coordination with nearby active construction on Waterfront Toronto's PLFPEI project, the 30% contingency applied is reflective of this high risk compared to projects with less complex construction characteristics.

Some additional risks for this project include, but are not limited to: (i) standard construction risks encountered in the downtown Toronto area which include encountering unknown abandoned utilities and subsurface structures which were not identified in the subsurface utility engineering studies, (ii) issues with the weldability of the pipeline due to laminations which will involve tracing the existing gas main back to find a weldable location for tapping equipment (thus lengthening the overall Project relocation and footprint), (iii) environmental risks brought on by contaminated soils, and (iv) the proximity to the Keating Channel.

⁵ Contingency was allocated to project-specific items listed in the line items above. A total of \$1,611,382 was remained unused on an actual basis.

Filed: 2022-05-26 EB-2022-0003 Exhibit I.STAFF.3 Page 6 of 6

g) Enbridge Gas's contracting strategy for the Project is under development. The fully executed contract will consider provisions to manage unexpected risks to mitigate cost overruns. Additionally, Enbridge Gas will have a dedicated Project Manager onsite to manage the construction contractor and ensure all risks are managed in a cost-effective manner. Contingency will be allocated to mitigate identified cost pressures and overruns as they arise.

Filed: 2022-05-26 EB-2022-0003 Exhibit I.STAFF.4 Page 1 of 1

ENBRIDGE GAS INC.

Answer to Interrogatory from OEB Staff ("STAFF")

INTERROGATORY

Reference:

Exhibit D, Tab 1, Schedule 1, Page 4

Preamble:

Enbridge Gas says that a Discounted Cash Flow assessment was not completed because the Project is underpinned by compliance requirements and will not create any incremental capacity or new revenues from customers.

Question:

Did Enbridge Gas's use any other financial metrics to compare alternatives (e.g., NPV)? If so, please discuss what metrics were used and what Enbridge Gas's conclusions were. If not, why not?

Response:

Enbridge Gas compared project alternatives based on total capital cost. A summary of this comparison is provided in Table 2 of Exhibit C, Tab 1, Schedule 1.

Enbridge Gas did not use any other financial metrics, such as an NPV analysis, to compare alternatives. Since the proposed Project has a significantly lower cost than all other alternatives, and all alternatives had similar project timing and useful lives, the time-value of money considered by an NPV analysis would not be a factor when making any decisions on the preferred alternative.

Filed: 2022-05-26 EB-2022-0003 Exhibit I.STAFF.5 Page 1 of 2 Plus Attachment

ENBRIDGE GAS INC.

Answer to Interrogatory from OEB Staff ("STAFF")

INTERROGATORY

Reference:

Exhibit F, Tab 1, Schedule 1, Attachment 2

Preamble:

The updated Environmental Report for the Project was submitted to the Ontario Pipeline Coordinating Committee, the Toronto and Region Conservation Authority (TRCA), the City of Toronto, and the Mississaugas of the Credit First Nation on December 17, 2021. An updated consultation log covering the period between December 17, 2021 and February 22, 2022 was included in the application. According to the updated consultation log:

- Enbridge Gas informed the Ministry of Heritage, Sport, Tourism and Culture Industries that a Stage 1 Archaeological Assessment would be completed and filed by February 21, 2022.
- Enbridge Gas informed the TRCA that it would provide the TRCA with information on a) any impacts to the Don Roadway Flood Protection Landform and b) Enbridge Gas's sediment and debris management plans as part of the TRCA permitting process.

Question:

- a) Please provide an update on the status of the Stage 1 Archaeological Assessment.
- b) Please provide an update on the TRCA permitting process. Does Enbridge Gas foresee any reason why it may not receive any necessary permits from the TRCA?

Response:

Filed: 2022-05-26 EB-2022-0003 Exhibit I.STAFF.5 Page 2 of 2 Plus Attachment

a) A Stage 1 Archaeological Assessment ("AA") was completed in 2018 for the three alternative routes as well as an additional 10 m buffer along the entire lengths of the three routes. This report was submitted to the MHSTCI on July 29, 2020. Based on comments received from the MHSTCI, an updated report was submitted May 17, 2022. This report is currently under review.

An additional Stage 1 AA was submitted on February 23, 2022 to assess the archaeological potential of the Preferred Route, which was not previously evaluated in 2018. The report was entered into the Ontario Public Register of Archaeological Reports by the MHSTCI on April 5, 2022. The letter can be found at Attachment 1 to this response.

b) No permits have been applied for with the TRCA at this time. Enbridge Gas does not foresee any issues in obtaining permits from the TRCA, should the OEB grant Enbridge Gas leave-to-construct the Project.

Filed: 2022-05-26, EB-2022-0003, Exhibit I.STAFF.5, Attachment 1, Page 1 of 2

Page 1 of 2

Ministry of Heritage, Sport, Tourism, and Culture Industries

Archaeology Program Unit Programs and Services Branch Heritage, Tourism and Culture Division 5th Floor, 400 University Ave. Toronto ON M7A 2R9 Tel.: (437) 339-9197

Email: Andrea.Williams@ontario.ca

Ministère des Industries du patrimoine, du sport, du tourisme et de la culture

Unité des programme d'archéologie Direction des programmes et des services Division du patrimoine, du tourisme et de la culture 5e étage, 400 ave. University Toronto ON M7A 2R9 Tél. : (437) 339-9197

Email: Andrea.Williams@ontario.ca



Apr 5, 2022

Patrick Hoskins (P415) Stantec Consulting 400 - 1331 Clyde Ottawa ON K2C3G4

RE: Review and Entry into the Ontario Public Register of Archaeological Reports:
Archaeological Assessment Report Entitled, "Proposed Don River NPS 20 Pipeline
Relocation: Stage 1 Archaeological Assessment: Part of Lot 15 and 14, Broken
Front Concession, Geographic Township of York, former York County, now City of
Toronto, Ontario", Dated Feb 22, 2022, Filed with MHSTCI Toronto Office on Feb 24,
2022, MHSTCI Project Information Form Number P415-0334-2022, MHSTCI File
Number 0006957

Dear Mr. Hoskins:

This office has reviewed the above-mentioned report, which has been submitted to this ministry as a condition of licensing in accordance with Part VI of the *Ontario Heritage Act*, R.S.O. 1990, c 0.18.¹ This review has been carried out in order to determine whether the licensed professional consultant archaeologist has met the terms and conditions of their licence, that the licensee assessed the property and documented archaeological resources using a process that accords with the 2011 *Standards and Guidelines for Consultant Archaeologists* set by the ministry, and that the archaeological fieldwork and report recommendations are consistent with the conservation, protection and preservation of the cultural heritage of Ontario.

The report documents the assessment of the study area as depicted in Figure 20 of the above titled report and recommends the following:

"The Stage 1 archaeological assessment determined that the study area retains low to no archaeological potential due to various modern disturbances. Thus, the study area retains low to no potential for the identification or recovery of archaeological resources. In accordance with Section 1.3.2 and Section 7.7.4 Standard 1.b of the MHSTCI's 2011 Standards and Guidelines for Consultant Archaeologists (Government of Ontario 2011), Stage 2 archaeological assessment is not required for the study area (Figure 20).

The MHSTCI is asked to review and accept this report into the Ontario Public Register of Archaeological Reports."

Based on the information contained in the report, the ministry is satisfied that the fieldwork and reporting for the archaeological assessment are consistent with the ministry's 2011 Standards and Guidelines for

Filed: 2022-05-26, EB-2022-0003, Exhibit I.STAFF.5, Attachment 1, Page 2 of 2
Page 2 of 2

Consultant Archaeologists and the terms and conditions for archaeological licences. This report has been entered into the Ontario Public Register of Archaeological Reports. Please note that the ministry makes no representation or warranty as to the completeness, accuracy or quality of reports in the register.

Should you require any further information regarding this matter, please feel free to contact me.

Sincerely,

Andrea Williams Archaeology Review Officer

cc. Archaeology Licensing Officer Tanya Turk, Enbridge Gas Inc. Tanya Turk, Enbridge Gas Inc.

¹In no way will the ministry be liable for any harm, damages, costs, expenses, losses, claims or actions that may result: (a) if the Report(s) or its recommendations are discovered to be inaccurate, incomplete, misleading or fraudulent; or (b) from the issuance of this letter. Further measures may need to be taken in the event that additional artifacts or archaeological sites are identified or the Report(s) is otherwise found to be inaccurate, incomplete, misleading or fraudulent.

Filed: 2022-05-26 EB-2022-0003 Exhibit I.STAFF.6 Page 1 of 2

ENBRIDGE GAS INC.

Answer to Interrogatory from OEB Staff ("STAFF")

INTERROGATORY

Reference:

Exhibit G, Tab 1, Schedule 1, Page 1
Exhibit G, Tab 1, Schedule 1, Attachments 1 and 2

Preamble:

Enbridge Gas states that the two proposed pipelines follow public road allowance for the majority of the Project. However, bylaw or easement may be required where municipal road allowances are not dedicated. Attachment 1 contains Enbridge Gas's standard form of Working Area agreement that would be provided to landowners. Attachment 2 contains the standard form of Easement Agreement that would be provided to landowners if a permanent easement is required. Enbridge Gas states that these agreements are the same as those used in Enbridge Gas's St. Laurent North Replacement Project.⁵

OEB staff notes that the forms of agreement filed with the OEB for the St. Laurent North Replacement Project were previously approved by the OEB for use in Enbridge Gas's Innes Road Project.⁶

Question:

- a) Please briefly describe the status of negotiations for any bylaw or easement that is required where municipal road allowances are not dedicated. When are these negotiations anticipated to be completed? Is there any risk to the Project costs or schedule arising from these negotiations? Please explain.
- b) Please confirm that no changes have been made to the forms of agreement since they were last approved for use by the OEB. If this cannot be confirmed, please identify and explain any changes.

⁵ EB-2020-0293

⁶ EB-2012-0438, OEB Decision and Order, April 11, 2013, pp. 5-6

Filed: 2022-05-26 EB-2022-0003 Exhibit I.STAFF.6 Page 2 of 2

Response:

a) The Permanent Relocation phase of the Project will be located within the road allowance. Easements will not be required. For the Temporary Bypass, Enbridge Gas is currently working with Waterfront Toronto on the proposed alignment. Once the alignment has been finalized, Enbridge Gas can then determine if easements are required. Enbridge Gas has discussed the requirements of the proposed Project with the Waterfront Toronto and does not anticipate any issues acquiring easement or bylaw land rights, if necessary, for the Temporary Bypass.

b) Confirmed.

Filed: 2022-05-26 EB-2022-0003 Exhibit I.STAFF.7 Page 1 of 2

ENBRIDGE GAS INC.

Answer to Interrogatory from OEB Staff ("STAFF")

INTERROGATORY

Reference:

Exhibit F, Tab 1, Schedule 1, Pages 4 and 7

Preamble:

The Ministry of Heritage, Sport, Tourism and Culture Industries (Ministry of Heritage) advised Enbridge Gas that its Environmental Report is not complete until a Stage 1 Archaeological Assessment (AA) for the Preferred Route (PR) has been completed and submitted to the Ministry of Heritage, and its recommendations incorporated into the ER.

Enbridge Gas stated:

- An expedited review request was sent to the Ministry of Heritage on January 10, 2022. On January 25, 2022, the Ministry of Heritage provided comments to the report, requesting additional information on portions of the study area. Enbridge Gas responded to the Ministry of Heritage on February 23, 2022, addressing their concerns.⁷
- Enbridge Gas advised the Ministry of Heritage on February 22, 2022, that a Stage 1 AA for the PR would be submitted for review the week of February 21, 2022.8
- Enbridge Gas states that a Stage 1 AA that included the current PR was submitted to the Ministry of Heritage for review and acceptance into the Ontario Public Register of Archaeological Reports on February 22, 2022, and an expedited review request was sent February 23, 2022.⁹

⁷ F-1-1 page 7

⁸ F-1-1 page 4

⁹ F-1-1 page 7

Filed: 2022-05-26 EB-2022-0003 Exhibit I.STAFF.7 Page 2 of 2

Enbridge Gas stated that it will provide the clearance letter to the OEB once it is received from Ministry of Heritage.

OEB staff notes that the current application was filed with the OEB on February 24, 2022.

Question:

- a) The sequence of communications between Enbridge Gas and the Ministry of Heritage is difficult to follow. Please confirm that the Stage 1 AA for the PR was submitted to the Ministry of Heritage on February 23, 2022. Otherwise, please provide the date that the Stage 1 AA submitted to the Ministry of Heritage.
- b) Has the Ministry of Heritage responded to the Enbridge Gas's submission of the Stage 1 AA for the PR? If so, what was the Ministry of Heritage's response? If not, when does Enbridge Gas anticipate a response from the Ministry of Heritage?

Response:

- a) Confirmed.
- b) Please see the response at Exhibit I.STAFF.5 part a).

Filed: 2022-05-26 EB-2022-0003 Exhibit I.STAFF.8 Page 1 of 2

ENBRIDGE GAS INC.

Answer to Interrogatory from OEB Staff ("STAFF")

INTERROGATORY

Reference:

Exhibit E, Tab 1, Schedule 1, Page 2, Table 1 Exhibit F, Tab 1, Schedule 1, Appendix B5 – 2021 Consultation Materials

Preamble:

OEB staff notes that several elements of the design specifications and testing procedures in Table 1 are yet to be determined; these include pipe grade, wall thickness and the hoop stress at design pressure – all of which are required information for the Technical Standards and Safety Authority (TSSA) to complete a review of the project.

In an email to Enbridge Gas dated October 29, 2021, the TSSA requested that Enbridge Gas complete and submit a <u>project review form</u>.

Question:

- a) Has Enbridge Gas submitted a completed project review form to the TSSA for the Project? If not, why not? If so, what is the status of the review?
- b) Does Enbridge Gas intend to file with the OEB a complete Table 1? If not, why not? If so, when?
- c) Has Enbridge Gas filed with the TSSA a risk assessment per CSA Z662 Annex B? If not, why not? If so, please explain the status of that filing?

Response:

- a) Enbridge Gas has resubmitted an application for project review to the TSSA for the Project. The application has been accepted and is under review by the TSSA.
- b) It is common that complete pipeline design specifications and leak test parameters for a project are not final at the time Enbridge Gas applies for leave to construct

Filed: 2022-05-26 EB-2022-0003 Exhibit I.STAFF.8 Page 2 of 2

approval from the OEB. These specifications are finalized as final project designs are completed and materials ordered. In some cases, these specifications will not be final until immediately prior to project construction. Should the OEB determine that its approval of the Project should be conditional upon the Company filing final design specifications and leak test parameters, Enbridge Gas will file an updated version of Table 1 in Exhibit E, Tab 1, Schedule 1 once the requested information is finalized.

c) Enbridge Gas has not filed a risk assessment with the TSSA. CSA Z662 Annex B is an informative (non-mandatory) part of the standard and as such, there is no requirement for Enbridge Gas to file with the TSSA a risk assessment. The Annex provides guidelines on the application of risk assessment to pipeline systems.

Filed: 2022-05-26 EB-2022-0003 Exhibit I.STAFF.9 Page 1 of 4

ENBRIDGE GAS INC.

Answer to Interrogatory from OEB Staff ("STAFF")

INTERROGATORY

Reference:

Exhibit F, Tab 1, Schedule 1, Table 2-4
Exhibit G, Tab 1, Schedule 1, Page 1, Table 1
Exhibit H, Tab 1, Schedule 1, Attachment 1, Page 4

Preamble:

In Table 1, Enbridge Gas lists a series of potentially required permits and agreements.

In a letter to the Ministry of Energy dated October 4, 2021, Enbridge Gas identified a number of "potential required authorizations" that are not listed in Table 1; they are Infrastructure Ontario, Ministry of Natural Resources, Hydro One Networks, and various rail operators (CN Rail, CP Rail and Metrolinx).

Table 2-4 indicates that the temporary above ground by-pass will require two railway crossings and there will be one railway crossing for the final pipeline construction.

Question:

- a) Please confirm that the additional potential required authorizations listed in Enbridge Gas's letter to the Ministry of Energy are not listed in Table 1 because they are not applicable to this Project. If this cannot be confirmed, then please explain why the additional authorizations were not listed in Table 1. In particular, please comment on the railway crossing permit required from CN Railway for the NPS 20 temporary bypass.
- b) If applicable, please briefly describe the status of any additional potential required authorizations. When are these authorizations anticipated to be granted? Is there any risk to the Project costs or schedule arising from the need to obtain these authorizations?

Filed: 2022-05-26 EB-2022-0003 Exhibit I.STAFF.9 Page 2 of 4

Response:

- a) The letter to the Ministry of Energy dated October 4, 2021 lists potential required authorizations for the Project, based on what was known at the time of writing and based on Enbridge Gas's experience with previous projects. The permits listed in Table 1 of Exhibit G, Tab 1, Schedule 1 were updated based on what was known of the Project at the time of filing and did not include permits that were no longer anticipated. Permit requirements will be confirmed after Enbridge Gas is granted leave to construct for the Project.
- b) Table 1 below lists the permits/authorizations anticipated as of May 26, 2022, which will be confirmed after Enbridge Gas is granted leave to construct for the Project. Based on the current schedule and the expected lead times for these permits/authorizations, Enbridge Gas does not foresee any risk to schedule at this time.

Table 1: Status and Timing of Permits/Authorizations for the Project

AUTHORITY	<u>PURPOSE</u>	STATUS/TIMING
Toronto Harbor Commissioners/Toronto Port Authority (Ports Toronto)	Potential temporary or permanent easement(s), as required.	Enbridge Gas has confirmed that there will be no permanent easement required for the Project. Details on temporary easements for working purposes have not yet been finalized. If temporary easements are required, they will be identified and executed by December 31, 2022 to allow Enbridge Gas to begin construction in early 2023.
Toronto & Region Conservation Authority	Permit for Development, Interference with Wetlands and Alterations to Shorelines and Watercourses, as required.	Enbridge Gas will apply for this permit after leave to construct approval is granted. No permits have been applied for with the TRCA at this time.
City of Toronto	Noise Exemption Permit, as required.	The Noise Exemption Permit would only be required if over night work is deemed necessary. No noise exemption permit has been identified as being needed, nor has been applied for at this time.

Filed: 2022-05-26 EB-2022-0003 Exhibit I.STAFF.9 Page 3 of 4

City of Toronto Transportation Services – ROW Management	Street Occupation Permit. Cut Permit Application for Installation of Services within the City of Toronto Streets. Follow Toronto Public Utilities Coordinating Committee process and contact required utilities. Sewer Discharge	Enbridge Gas intends to follow the Toronto Public Utilities Coordinating Committee ("TPUCC") process for the Project. The Company anticipates the first round of utility circulation to take place in July 2022. No sewer discharge permit has
City of Toronto Toronto Water Environmental Monitoring & Protection	Permit(s)/Agreement(s) as per Chapter 681 of the City of Toronto Municipal Code if discharging private water into the city's sewer system, as required.	been identified as being required, nor has been applied for at this time.
City of Toronto Urban Forestry	Permit to remove or injure trees as per Chapter 813, 658 and/or 608 of the City of Toronto Municipal Code, as required.	No permits have been applied for with the City of Toronto at this time. Enbridge Gas does not foresee any issues in obtaining permits from the City.
MHSTCI	An AA (i.e., a Stage 1 and 2 AA along the right-of-way (RoW)) to identify areas of archaeological potential is required prior to any ground disturbance and/or site alteration. The completed AA reports are forwarded to the MHSTCI for review.	A Stage 1 AA has been submitted to the MHSTCI for the PR and accepted into the Ontario Public Register of Archaeological Reports. See the response at Exhibit I.STAFF.5 part a).
Ontario Ministry of the Environment, Conservation and Parks (MECP) Environmental Approvals Branch	Environmental Activity and Sector Registry (EASR) registration if dewatering from a natural source of more than 50,000 litres (L) per day but less than 400,000 L per day is required. Permit to Take Water (PTTW) if water taking is greater than 400,000L per day.	This permit requirement will be confirmed and applied for after leave to construct approval is granted, if necessary, based on the hydrological conditions of the study area. A PTTW or EASR have not been applied for at this time.
MECP Species at Risk Branch	Consultation may be required with the MECP to identify the approval process under the ESA (e.g., permit, registration, letter of advice), if applicable. Approval would be required for any protected species and/or their habitat under the ESA.	Removal of natural vegetation (SAR habitat) is not anticipated. Should SAR and SAR habitat be identified, Enbridge Gas will undertake consultation with the MECP to confirm permitting requirements.
Environment and Climate Change Canada	Nest sweeps to be conducted at a maximum of 7 days prior to vegetation removal during the bird nesting season, (e.g., April 1 to August 31), as per the <i>Migratory Birds Convention Act, 1994.</i>	Nest sweeps will be conducted if vegetation removal is required between April 1 - August 31.

Filed: 2022-05-26 EB-2022-0003 Exhibit I.STAFF.9 Page 4 of 4

Transport Canada Navigation Protection Program	Enbridge Gas will follow the appropriate notification and approvals process identified under the Canadian Navigable Waters Act, if required, and implement relevant mitigation measures to avoid or minimize temporary disruption to the navigability of the waterways.	Enbridge Gas will undertake consultation with Transport Canada to confirm required notifications and approvals after the Company has received leave to construct approval.
Fisheries and Oceans Canada (DFO)	DFO review and possible Fisheries Act authorization is required at watercourse crossings containing species protected under the Species at Risk Act (SARA) (2002).	Should the OEB grant Enbridge Gas leave to construct, Enbridge Gas will confirm if DFO authorizations are required at that time. No permits have been applied for with DFO at this time.
Hydro One Networks Inc	Working in close proximity to Hydro towers	No permits have been applied for at this time.
City of Toronto	Licence agreement to locate the Permanent Relocation pipeline in the utility corridor on the new Keating Railway Bridge	See response at Exhibit I.STAFF.1

Filed: 2022-05-26 EB-2022-0003 Exhibit I.ED.1 Page 1 of 2

ENBRIDGE GAS INC.

Answer to Interrogatory from Environmental Defence ("ED")

INTERROGATORY

Reference:

Exhibit B, Tab 1, Schedule 1, Page 1

Preamble:

Enbridge Gas has identified the need to relocate and abandon approximately 154 m of NPS 20-inch HP ST natural gas main. The main must be relocated due to: (i) a conflict with Waterfront Toronto's PLFPEI project and (ii) termination of the license granted by the City of Toronto allowing Enbridge Gas to utilize the Keating Railway Bridge to support the existing NPS 20-inch natural gas main.

Question(s):

- (a) In its application for EB-2020-0198 Enbridge stated that sections of the pipeline in the Kipling Oshawa Loop ("KOL") near the Don River had been identified as in need of replacement (the "Don River Replacement Project"). Please explain the extent to which this project overlaps with the Don River Replacement Project.
- (b) If this project is approved and constructed, is the Don River Replacement Project still necessary in whole or in part? Please explain.
- (c) If the main did not need to be relocated due to the termination of the licence, when would it need to be replaced due to other reasons (e.g. integrity issues)?
- (d) Please list the dates on which the pipe in question would have been replaced in the various previous iterations of this project.

¹ See: EB-2020-1098, Exhibit B, Tab 1, Schedule 1, Pages 4-6.

Filed: 2022-05-26 EB-2022-0003 Exhibit I.ED.1 Page 2 of 2

Response

- a) The requirement to relocate a portion of the NPS 20 natural gas steel main spanning the Don River was within the original scope of the Don River Replacement Project (October-December 2017). In November 2017, the Don River Replacement Project was split into two distinct projects: (i) the NPS 30 XHP ST replacement became the NPS 30 Don River Replacement Project (EB-2018-0108) and (ii) the NPS 20 HP ST replacement became the NPS 20 Natural Gas Pipeline Replacement Project. In May and June 2018, Enbridge Gas conducted integrity work on the NPS 20 natural gas steel main to gain a better understanding of its condition. An integrity dig, visual inspection and structural assessment were completed, and results showed that the NPS 20 natural gas steel main was in good condition and not in need of replacement. As such, in August 2018, Enbridge Gas cancelled the NPS 20 Natural Gas Pipeline Replacement Project. There is no overlap between the NPS 30 Don River Replacement Project (EB-2018-0108) and the current Project.
- b) Please see the response to part a) above. The NPS 20 Natural Gas Pipeline Replacement Project is not necessary and has been cancelled. The decision to cancel the NPS 20 Natural Gas Pipeline Replacement Project was made independent of the current Project.
- c) If the main did not need to be relocated due to the termination of the licence, it would still need to be relocated due to the conflict with Waterfront Toronto's PLFPEI project. The buried main west of the Don River is required to be relocated due to the widening of the Don River and associated road works. As part of the PLFPEI, the proposal is to replace the existing railway bridge with a utility corridor that will transverse the widened river.
- d) See the response to part a) above for a brief history of the Don River Replacement Project and the NPS 20 Natural Gas Pipeline Replacement Project. The Don River Replacement Project was proposed to be placed into service in 2019. Prior to its cancellation, the NPS 20 Natural Gas Pipeline Replacement Project was proposed to be placed into service in 2020. The first iteration of the current Project, filed as EB-2020-0198, was proposed to be in service by March 2022 to meet the original PLFPEI project schedule. The Project as currently filed in this proceeding proposes the Temporary Bypass to be placed into service by April 30, 2023, and the Permanent Relocation to be placed into service by August 31, 2024. These timelines align with the current PLFPEI project schedule and have been agreed to with Waterfront Toronto and the City of Toronto.

Filed: 2022-05-26 EB-2022-0003 Exhibit I.ED.2 Page 1 of 1

ENBRIDGE GAS INC.

Answer to Interrogatory from Environmental Defence ("ED")

INTERROGATORY

Reference:

Exhibit B, Tab 1, Schedule 1, Attachment 3, Page 1

Preamble:

"This will also confirm that the City is prepared to permit Enbridge to relocate its pipeline to a permanent location on the Keating rail bridge "utility corridor" on terms and conditions that would be contained in a mutually acceptable long-term license. Among other matters, the license should address a proportionate contribution by Enbridge to the capital maintenance and repair of the utility corridor."

Question(s):

(a) Please provide complete details on the "proportionate contribution by Enbridge to the capital maintenance and repair of the utility corridor" that will be provided. If none will be provided, please confirm that was requested.

Response

Please see the response at Exhibit I.STAFF.1.

Filed: 2022-05-26 EB-2022-0003 Exhibit I.ED.3 Page 1 of 1

ENBRIDGE GAS INC.

Answer to Interrogatory from Environmental Defence ("ED")

INTERROGATORY

Reference:

Exhibit D, Tab 1, Schedule 1, Page 1

Question(s):

- (a) Approximately when will replacement costs for the proposed pipelines be fully depreciated? Please make and state all assumptions and caveats as necessary.
- (b) How much of the cost of the pipeline replacement will likely remain undepreciated by (i) 2040 and (ii) 2050? Please make and state all assumptions and caveats as necessary.

Response

- using the existing amortization policy and assuming the assets are fully intact without any damages and replacements, the proposed pipelines will be fully depreciated in 2064.
- b) Using the existing amortization policy and assuming the assets are fully intact without any damages and replacements, the undepreciated capital cost of the Project (classified as HP ST Main pipeline) will be:
 - (i) In 2040: \$11,141,550.
 - (ii) In 2050: \$6,636,930.

Filed: 2022-05-26 EB-2022-0003 Exhibit I.ED.4 Page 1 of 1

ENBRIDGE GAS INC.

Answer to Interrogatory from Environmental Defence ("ED")

INTERROGATORY

Reference:

Exhibit D, Tab 1, Schedule 1, Attachment 2, Page 16

Preamble:

Following installation and energization of the temporary above ground by-pass, Enbridge will deenergize and abandon in place the applicable portions of the existing NPS 20 gas main. The abandoned pipe will subsequently be removed and disposed of by Waterfront Toronto as part of the Project.

Question(s):

- (a) Please confirm that Waterfront Toronto is only responsible for removing and disposing the abandoned pipe on the existing Keating Railway Bridge.
- (b) Please confirm that Enbridge is responsible for removing and disposing of the abandoned pipe on the Temporary Bypass (i.e., on the decking to be built on the south side of Lake Shore Blvd). If not, please clarify which party is responsible for this work.

Response

- a) Confirmed.
- b) Confirmed. Enbridge Gas is responsible for removing and disposing of the abandoned pipe on the above ground portions of the Temporary Bypass. The below ground portions of the Temporary Bypass will be abandoned in place.

Filed: 2022-05-26 EB-2022-0003 Exhibit I.ED.5 Page 1 of 2

ENBRIDGE GAS INC.

Answer to Interrogatory from Environmental Defence ("ED")

INTERROGATORY

Reference:

Exhibit D, Tab 1, Schedule 1, Attachment 2, Page 22

Preamble:

...existing gas mains and services are to be abandoned in place and any subsequent removal and disposal of such abandoned gas mains and services shall be at the sole cost and expense of Waterfront Toronto and prior to such removal Waterfront Toronto shall first confirm the status of such abandonment by contacting Enbridge; [...]

Question(s):

- (a) Please confirm whether Waterfront Toronto is responsible for the cost and expense of removing and disposing of abandoned gas mains and services on: (i) the Keating Railway Bridge; and (ii) the Temporary Bypass.
- (b) Please provide a detailed estimate of the cost of removing and disposing of abandoned gas mains and services from: (i) the Keating Railway Bridge; and (ii) the Temporary Bypass.
- (c) Please confirm that the costs to be incurred by Waterfront Toronto to remove and dispose of abandoned gas mains and services will be paid by Waterfront Toronto in addition to the \$5,000,000 Waterfront Toronto is paying as a contribution in aid of construction.

Response

a) and b) Please see the response to Exhibit I.STAFF.3, part a).

Filed: 2022-05-26 EB-2022-0003 Exhibit I.ED.5 Page 2 of 2

c) Costs incurred by Waterfront Toronto in relation to the removal and disposition of the abandoned gas main on the existing Keating Railway Bridge are independent of the \$5 million contribution to the Project.

Filed: 2022-05-26 EB-2022-0003 Exhibit I.ED.6 Page 1 of 1

ENBRIDGE GAS INC.

Answer to Interrogatory from Environmental Defence ("ED")

INTERROGATORY

Reference:

Exhibit C, Tab 1, Schedule 1, Page 2

Preamble:

First, once the south half of the Lake Shore Bridge is constructed and widened, the existing NPS 20-inch natural gas main will be relocated temporarily from the Keating Railway Bridge to the south side of Lake Shore Blvd and will run above grade along the newly constructed decking on the south side of the Lake Shore Bridge. This first stage of relocation is referred to as the ("Temporary Bypass").

Question(s):

- (a) Please confirm that the "newly constructed decking on the south side of the Lake Shore Bridge" is being built by and paid for Waterfront Toronto.
- (b) Please explain whether the decking on the south side of the Lake Shore Bridge is being built solely to accommodate the Temporary Bypass.

Response

- a) Confirmed.
- b) The decking on the south side of the Lake Shore Bridge is required as part of the PLFPEI project. The sequencing of Waterfront Toronto's construction schedule was adjusted to accommodate the Temporary Bypass installation by advancing the timing of the construction of the south side of the Lake Shore Bridge (including bridge decking).

Filed: 2022-05-26 EB-2022-0003 Exhibit I.EP.1 Page 1 of 2

ENBRIDGE GAS INC.

Answer to Interrogatory from Energy Probe ("EP")

INTERROGATORY

Reference:

Exhibit D, Tab 1, Schedule 1, Page 1, Table 1

Question:

- a) Please provide a more detailed table of estimated project costs that separately shows cost components of the following phases of the project: the cost removal of the existing NPS 20, the construction of the Temporary Bypass, the cost of removal of the Temporary Bypass, and the construction cost of the Permanent Relocation.
- b) Will the costs of removal of the existing NPS 20 and of the Temporary Bypass be charged to Accumulated Depreciation? If the answer is no, please explain why not.

Response

a) Enbridge Gas has forecasted and will record the cost of the Project as a whole rather than by specific phase of construction. In an effort to be as responsive as possible, Enbridge Gas has broken out the cost components for materials and labour costs as requested. This is not possible for the remaining cost items, as these items pertain to the Project as a whole and not any specific component or phase of the Project. As discussed in the response to Exhibit I.STAFF.3 part a), the cost of removal of the existing NPS 20 gas main is the responsibility of Waterfront Toronto.

Table 1: Materials and Labour Project Costs by Component

<u>Item</u>	Construction of	Removal of	Construction of
	Temporary Bypass	<u>Temporary</u>	<u>Permanent</u>
		<u>Bypass</u>	<u>Relocation</u>
Material Costs	\$1,374,144	N/A	\$1,157,174
Labour Costs	\$4,209,255	\$2,055,581	\$3,911,979

Filed: 2022-05-26 EB-2022-0003 Exhibit I.EP.1 Page 2 of 2

b) The abandonment costs of both the existing pipeline and the Temporary Bypass will be charged/debited to accumulated depreciation, thereby reducing the provision or outstanding liability for future abandonment costs (or costs of retirement or net salvage amount) recognized by the Company.

Filed: 2022-05-26 EB-2022-0003 Exhibit I.EP.2 Page 1 of 2

ENBRIDGE GAS INC.

Answer to Interrogatory from Energy Probe ("EP")

INTERROGATORY

Reference:

Exhibit D, Tab 1, Schedule 1, Pages 2 and 3, and Attachment 1

Preamble:

Any portion of the cost of relocation that Enbridge does not recover from Waterfront Toronto, Enbridge will recover from its ratepayers in gas distribution rates. Since Enbridge shareholders will not bear any of the cost, Energy Probe is concerned that Enbridge may not have tried hard enough to get a better deal in its negotiations with Waterfront Toronto.

Question(s):

- a) On which dates did the negotiation meetings that resulted in the agreement with Waterfront Toronto take place?
- b) Please provide the titles of Enbridge representatives at the negotiation meetings and indicate if they had the authority to settle.
- c) How can the OEB be assured that the \$5 million contribution is the best deal Enbridge could make to reach an agreement with Waterfront Toronto?

Response

- a) Enbridge Gas and Waterfront Toronto met on June 14, 2021 and June 23, 2021 to negotiate Waterfront Toronto's contribution to the Project costs. Following these meetings, the Project Work Agreement was drafted, reviewed, and executed via email correspondence.
- b) The Enbridge Gas representatives at the negotiation meetings were the Manager, Capital Development & Delivery and the Supervisor, Capital Development. Authority to negotiate/settle was delegated to these representatives by the Director, System

Filed: 2022-05-26 EB-2022-0003 Exhibit I.EP.2 Page 2 of 2

Improvement. The Project Work Agreement between Waterfront Toronto and Enbridge Gas was executed by the Director, System Improvement.

c) Please see the response at Exhibit I.STAFF.3, part b).

Filed: 2022-05-26 EB-2022-0003 Exhibit I.PP.1 Page 1 of 1

ENBRIDGE GAS INC.

Answer to Interrogatory from Pollution Probe ("PP")

INTERROGATORY

Question(s):

- a) The original Leave to Construct application (EB-202-0198) indicated that urgent relocation of the pipeline was required prior to May 2022. Please explain why that date is no longer relevant and what the latest possible date is for relocating the existing pipeline.
- b) Has any work along the Don River (e.g. Waterfront Toronto, City of Toronto or TRCA) occurred to date? If yes, please explain why the pipeline did not need to be relocated prior to this work.

Response

- a) Please refer to Exhibit B, Tab 1, Schedule 1, paragraphs 9 11. In this section of pre-filed evidence, the Company summarized the events leading to the change in deadline for Enbridge Gas to remove the NPS 20-inch natural gas main from the Keating Railway Bridge from May 2, 2022 to April 30, 2023. A letter from the City of Toronto confirming the new deadline is included as Attachment 3 to Exhibit B. April 30, 2023 is the latest possible date for relocating the existing pipeline.
- b) There has been demolition work performed on the Lake Shore Bridge and Gardiner Expressway by Waterfront Toronto. The demolition work to the Lake Shore Bridge is only taking place on the south side of the bridge (eastbound lanes) which allows the existing pipeline to remain in place on the north side of the Keating Railway Bridge, as the pipeline is not in conflict with the ongoing work on the south side of the Lake Shore Bridge. In addition, Enbridge Gas and Waterfront Toronto coordinated protective measures to the existing pipeline prior to commencement of this work.

Filed: 2022-05-26 EB-2022-0003 Exhibit I.PP.2 Page 1 of 1

ENBRIDGE GAS INC.

Answer to Interrogatory from Pollution Probe ("PP")

INTERROGATORY

Reference:

[Ex. A, Tab 2, Sch. 1]

Question(s):

Please confirm that Enbridge will proceed with the project if incremental capital is not provided by the OEB. If that is not correct, please explain.

Response

Enbridge Gas is not seeking cost recovery of the Project as part of this application. Enbridge Gas expects that, upon rebasing, the net capital costs associated with the Project will be included within rate base. Enbridge Gas will allocate Project costs to rate classes according to the applicable OEB-approved cost allocation methodology in place at the time the Company applies for such rate recovery.

In this application, Enbridge Gas is applying for leave to construct the Project. Enbridge Gas will proceed with construction of the Project if the OEB grants the Company leave to construct.

Please see the response at Exhibit I.SEC.1.

Filed: 2022-05-26 EB-2022-0003 Exhibit I.PP.3 Page 1 of 2

ENBRIDGE GAS INC.

Answer to Interrogatory from Pollution Probe ("PP")

INTERROGATORY

Question(s):

- a) Please explain how the proposed temporary and permanent pipelines requirements relate to the broader scope and timing of flood protection work to be performed along the Don River.
- b) Is it possible that additional relocations will be required for future flood management work along the Don River? Please explain what has been done to mitigate that risk.

Response

a) The proposed Temporary Bypass and Permanent Relocation pipeline requirements relate solely to the widening of the mouth of the Don River as part of the PLFPEI project. Because the mouth of the river will be widened, the Lake Shore Bridge and Keating Railway Bridge will also need to be widened as part of the PLFPEI project scope. The existing pipeline is located on the Keating Railway Bridge and as such, must be relocated to facilitate the widening of the Keating Railway Bridge.

The PLFPEI project, as it relates to the Project, is scheduled in the following phases:

- Waterfront Toronto will complete necessary construction on the south side of the Lake Shore Bridge;
- The existing NPS 20-inch natural gas steel main will be relocated temporarily from the Keating Railway Bridge (existing location) to the south side of Lake Shore Bridge (Temporary Bypass);
- Waterfront Toronto will complete necessary construction on the north side of the Lake Shore Bridge and rebuild the Keating Railway Bridge; and
- The NPS 20-inch natural gas main will be permanently relocated to a specifically designed utility corridor on the north side of the newly constructed Keating Railway Bridge (Permanent Relocation).
- b) Waterfront Toronto has shared the full scope of the PLFPEI project with Enbridge Gas and both parties have identified all corresponding conflicts of the PLFPEI

Filed: 2022-05-26 EB-2022-0003 Exhibit I.PP.3 Page 2 of 2

project with the existing NPS 20-inch natural gas main. There are no additional future relocations of this pipeline that will be required as part of the PLFPEI project. Enbridge Gas and Waterfront Toronto are engaged in ongoing biweekly discussions regarding the status of the PLFPEI project, which will ensure Enbridge Gas is apprised of any potential changes to the scope that could necessitate an update to the NPS 20 Waterfront Relocation Project.

Filed: 2022-05-26 EB-2022-0003 Exhibit I.PP.4 Page 1 of 1

ENBRIDGE GAS INC.

Answer to Interrogatory from Pollution Probe ("PP")

INTERROGATORY

Reference:

[Ex. C, Tab 1, Sch. 1]

Question(s):

Please explain why a permanent pipeline cannot be constructed avoiding the impact and expense of a temporary pipeline?

Response

Please see Exhibit C, Tab 1, Schedule 1, paragraphs 10 -19. Several single-phase permanent relocation alternatives were evaluated but were not preferred due to: (i) cost, (ii) safety risk from ongoing congestion of third-party project work in the vicinity, (iii) land constraints related to new routing, (iv) potential risk of damage to the Company's pipeline from ongoing PLFPEI work, and (v) inability to meet the required deadline for Enbridge Gas to remove the NPS 20-inch natural gas main off the Keating Railway Bridge¹.

¹ Exhibit B, Tab 1, Schedule 1, P. 6, Enbridge Gas is required to remove the NPS 20-inch natural gas main from the Keating Railway Bridge by April 30, 2023.

Filed: 2022-05-26 EB-2022-0003 Exhibit I.PP.5 Page 1 of 1

ENBRIDGE GAS INC.

Answer to Interrogatory from Pollution Probe ("PP")

INTERROGATORY

Question(s):

Please confirm that the amortization period for the proposed permanent pipeline is 40 years. If incorrect, please indicate the correct value.

Response

Confirmed.

Filed: 2022-05-26 EB-2022-0003 Exhibit I.PP.6 Page 1 of 3 Plus Attachments

ENBRIDGE GAS INC.

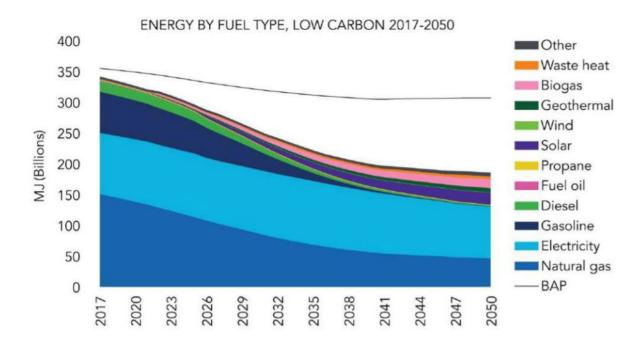
Answer to Interrogatory from Pollution Probe ("PP")

<u>INTERROGATORY</u>

Reference:

"The existing NPS 20-inch natural gas main forms a critical section of Enbridge Gas's Kipling Oshawa Loop ("KOL"). It is supplied from the Station B feeder station in the east and it supplies a large area of downtown Toronto with natural gas." [Ex. B, Tab 1, Sch. 1, pg 2]. "The Project is the best alternative to meet the project need and is in the best interests of ratepayers with respect to Project cost and reliability and quality of gas service to the City of Toronto" [Ex. A, Tab 2, Sch. 1, pg. 3].

City of Toronto Transform TO Report, Figure 33



Filed: 2022-05-26 EB-2022-0003 Exhibit I.PP.6 Page 2 of 3 Plus Attachments

Question(s):

- a) Has Enbridge conducted a peak demand assessment of the future load for the KOL loop and/or Toronto over the life of the proposed pipeline life (i.e. to 2063)? If not why not. If yes, please provide a copy of all materials and reports related to the demand assessment.
- b) Has Enbridge conducted a recent integrity assessment for the KOL? If no, why not. If yes, please provide a copy of any reports or other materials related to the integrity assessment of the KOL.
- c) Please provide details on any other sections of the KOL that will need to be replaced or relocated from now to 2063.
- d) Has Enbridge considered the proposed decrease in natural gas use in the City of Toronto in its assessment of the proposed pipeline? If yes, please provide a copy of all materials related to this assessment. If no, why not.

Response

- a) Assessment of future natural gas demands for the KOL and/or the broader Toronto region is beyond the scope of this proceeding. See the response to part d) below for further information.
- b) Enbridge Gas described the integrity assessment on this segment of pipeline, completed in 2018, in EB-2020-0198, Exhibit B, Tab 1, Schedule 1. For convenience, an excerpt from this evidence as well as the applicable attachments are included with this response:

In May and June 2018, concurrent with the consultation phase of the NPS 20 Natural Gas Pipeline Replacement Project, Enbridge Gas conducted integrity work on the NPS 20 HP ST segment of pipeline to be replaced in order to gain a better understanding of the condition of the pipeline. This integrity work involved an integrity dig which exposed the natural gas main at one location on the west side of the Bridge and completing a visual pipe condition inspection. In addition, recent records for in line inspections and pipeline integrity digs on the east side of the Bridge were referenced to confirm the condition of the pipeline.

The integrity dig on the west side of the Bridge and the records for the pipeline on the east side of the Bridge indicated that the NPS 20 HP ST pipeline was recently repaired and was in good condition and therefore did not require replacement. Results of the integrity dig on the west side of the Bridge are set out at Attachment

Filed: 2022-05-26 EB-2022-0003 Exhibit I.PP.6 Page 3 of 3 Plus Attachments

1 to this Exhibit. The integrity records for the sections of pipeline on the east side of the Bridge are set out at Attachments 2 to 5 of this Exhibit.

In addition, Enbridge Gas had a structural assessment and failure calculations (Structural Assessment) completed for the pipeline on the Bridge. The Structural Assessment indicated that there were no signs of erosion around the Bridge and that no abutment deterioration was observed. It also indicated that the saddle supports and bracket that support the pipeline on the Bridge were in good condition. The Structural Assessment recommended that flood risk and therefore damage to the pipeline on the Bridge could be mitigated by installing a metal fence around the on-land portion of the pipeline to protect against large debris that the Don River may carry at high water levels. The Structural assessment is set out at Attachment 6 to this Exhibit.

Based on the results of the integrity dig and records, and the Structural Assessment, Enbridge Gas determined that the condition of the pipeline was better than anticipated by the initial AHR ... As a result of this integrity work and the condition of the pipeline, in August of 2018 Enbridge Gas cancelled the NPS 20 Natural Gas Pipeline Replacement Project.

- c) At this time, there are no plans to replace any section of the KOL. Enbridge Gas does not plan replacements beyond the time horizon of the 10-year Asset Management Plan.
 - Enbridge Gas is aware of two future relocation projects on the NPS 20 KOL pipeline. The first is due to a third-party conflict located north of Lakeshore Blvd. and east of the Don River. The second is located at 2150 Lake Shore Blvd West to accommodate a third-party development that conflicts with the NPS 20 KOL gas main. There are other potential relocations that may or may not be required but are too early in the project lifecycle to comment on with any level of certainty.
- d) No. The proposed Project is necessary to meet the imminent timelines required by Waterfront Toronto for the PLFPEI. The Project is limited to relocation of a 154m segment, or less than 1% of the total length, of the NPS 20 KOL system which conflicts with PLFPEI project activities. As outlined in the response at Exhibit I.STAFF.2, Enbridge Gas has assessed and determined that reduction of the size of the pipeline to NPS 16 while maintaining supply security to area of benefit is not possible. Furthermore, any broad assessment of the future demands within the City of Toronto or an assessment of any related IRP Plan would be applicable to the NPS 20 KOL as a whole and not limited to the 154m segment of pipeline that is at issue in this proceeding.

As outlined in Exhibit C, Tab 1, Schedule 1, there is no other viable and costeffective alternative that meets the required timing for the PLFPEI project.

	-	·						
6	_	<u>.</u>	_	_				_
$\overline{}$	E	N	В	R	п	21	G.	E

Pipeline Integrity Preliminary Field Report NDE Vendor:

	L
Target Fe	atu
Girth	W

		Date:	Thursday, January 05, 1900	
Pipe Information				
Line Name:	Lakeshore/Cherry st.	Reference Girth Weld:	2	
Pipe Installation Year:	1956	Pipe Grade:	Unknown	
Pipe Standard:		_		
Network:		High node:		
Nominal Pipewall Thickness		Actual Pipewall		

Pipe Standard:					
Network:		High node:		Low node:	
I Pipewall Thickness		Actual Pipewall		Line Diameter (mm):	508
(mm):	unknown (Thickness (mm):	7.2-8.9		

Excavation Information

Upstream GW			Longseam Orient.	GPS Latitude (*)	GPS Longitude (°)	GPS Elevation at TDC (m)	
1	2.10	Partial	N/A	not exposed	Not Exposed	Not Exposed	
2	12.97	Full	N/A	43.64864	-79.3531	89m	
3	1.73	Partial	N/A	43.64864	-79.35321	90	

		5		ê	ê		÷ .	€ .		_				
Feature Number	Type of Feature	ILI Feature Number	Reference GW	Feature Start (mm) Relative to GW	Feature End (mm) Relative to GW	Length (mm)	Feature Start (mm) Relative to Circ	Feature End (mm) Relative to Circ	Width (mm)	Max Depth (mm)	Remaining wall	Actual wall	Is Feature On or Near GW or SW	Repair (if grind, state depth)
Ol-1	Mill scab	N/A	2.00	-1886	-1868	18	1530	1554	24	N/A	N/A	7.60	No	left as is
Ol-2	Mill scab	N/A	2.00	-1858	-1848	10	1416	1431	15	N/A	N/A	7.80	No	left as is
Ol-3	Mill scab	N/A	2.00	-1838	-1808	30	0	30	30	N/A	N/A	7.85	No	left as is
Ol-4	Mill scab	N/A	2.00	-1782	-1764	18	1364	1390	26	N/A	N/A	7.55	No	left as is
OI-5	Mill scab	N/A	2.00	-1734	-1605	129	55	183	128	N/A	N/A	7.95	No	Removed by grinding (Grind Depth 0.75)
OI-6	Mill scab	N/A	2.00	-1412	-1388	24	1482	1489	7	N/A	N/A	7.90	No	left as is
Ol-7	Mill scab	N/A	2.00	-1186	-962	224	35	140	105	N/A	N/A	8.00	No	Removed by grinding (Grind Depth 0.8)
Ol-8	Mill scab	N/A	2.00	-1175	-1002	173	315	437	122	N/A	N/A	8.00	No	left as is
Ol-9	Mill scab	N/A	2.00	-1125	-455	670	1410	1446	36	N/A	N/A	8.00	No	left as is
Ol-10	Mill scab	N/A	2.00	-1148	-962	186	35	140	105	N/A	N/A	8.00	No	left as is
Ol-11	Mill scab	N/A	2.00	-477	-470	7	1490	1505	15	N/A	N/A	8.30	No	left as is Removed by grinding (Grind
Ol-12	Arc strike	N/A	2.00	-24	-9	15	1558	1571	13	N/A	N/A	8.98	Yes	Depth 1.18) Not removed Due to
Ol-13	Arc strike	N/A	2.00	-18	-7	11	665	685	20	N/A	N/A	7.62	Yes	proximity to ground cement Removed by grinding (Grind
Ol-14	Arc strike	N/A	2.00	-17	-7	10	1310	1324	14	N/A	N/A	8.45	Yes	Depth 0.75) Removed by grinding (Grind
Ol-15	Arc strike	N/A	2.00	-13	-6	7	1345	1355	10	N/A	N/A	8.45	Yes	Depth 0.75) Removed by grinding (Grind
Ol-16	Arc strike	N/A	2.00	2	7	5	1150	1159	9	N/A	N/A	7.90	Yes	Depth 0.2) Removed by grinding (Grind
Ol-17	Arc strike	N/A	2.00	7	13	6	280	288	8	N/A	N/A	8.00	Yes	Depth 0.4) Removed by grinding (Grind
Ol-18	Arc strike	N/A	2.00	7	13	6	586	595	9	N/A	N/A	7.68	Yes	Depth 0.62) Removed by grinding (Grind
Ol-19	Arc strike	N/A	2.00	7	11	4	600	610	10	N/A	N/A	7.68	Yes	Depth 0.32)
OI-20	Mill Scab	N/A	2.00							N/A	N/A		No	left as is Removed by grinding (Grind
Ol-21	Mill Scab	N/A	2.00	13	19	6	1562	1571	9	N/A	N/A	8.28	No	Depth 0.48) Removed by grinding (Grind
Ol-22	Mill Scab	N/A	2.00	18	85	67	320	349	29	N/A	N/A	7.80	No	Depth 0.2)
Ol-23	Mill Scab	N/A	2.00	100	148	48	380	411	31	N/A	N/A	7.80	No	left as is Removed by grinding (Grind
Ol-24	Arc Strike	N/A	2.00	12976	12981	5	320	335	15	N/A	N/A	7.90	Yes	Depth 0.7) Removed by grinding (Grind
OI-25	Arc Strike	N/A	2.00	12945	12960	15	720	730	10	N/A	N/A	8.50	Yes	Depth 0.48) Removed by grinding (Grind
Ol-26	Arc strike	N/A	2.00	12995	13005	10	705	715	10	N/A	N/A	7.70	Yes	Depth 0.6)
OI-27	Arc Strike	N/A	2.00	13005	13015	10	715	725	10	N/A	N/A	7.90	Yes	left as is Removed by grinding (Grind
OI-28	Arc Strike	N/A	2.00	13065	13080	15	700	710	10	N/A	N/A	7.90	Yes	Depth 0.68) Removed by grinding (Grind
OI-29	Arc Strike	N/A	2.00	12950	12965	15	965	980	15	N/A	N/A	8.00	Yes	Depth 0.7)
OI-30	Arc Strike	N/A	2.00	12955	12960	5	1360	1375	15	N/A	N/A	9.10	Yes	left as is Removed by grinding (Grind
Ol-31	Arc Strike	N/A	2.00	12985	12996	11	1590	1600	10	N/A	N/A	7.90	Yes	Depth 0.9) Removed by grinding (Grind
Ol-32	Mill scab	N/A	2.00	2586	2603	17	290	355	65	N/A	N/A	7.80	No	Depth 0.2) Removed by grinding (Grind
Ol-33	Mill scab	N/A	2.00	2631	2639	8	350	375	25	N/A	N/A	7.70	No	Depth 0.2)
Ol-34	Mill scab	N/A	2.00	4635	4755	120	445	455	10	N/A	N/A	8.30	No	oved by grinding (Grind Depth (Removed by grinding (Grind
OI-35 OI-36	Mill scab	N/A	2.00	10746	10849	103	1535	1550	15	N/A N/A	N/A N/A	8.04	No	Depth 0.54) Removed by grinding (Grind
	Mil scab	N/A		10126	10194	220	1325	1332	15	N/A N/A	N/A N/A	8.18	No.	Depth 0.58) Removed by grinding (Grind
Ol-37 COR1	Mil scab	N/A N/A	2.00	13595	13815	220	515	530	15		N/A 7.25	7.74	No No	Depth 0.34)
COR1	External Corrosion	N/A N/A	2.00	-134 355	-123 427	72	1266	1325	59	1.56	7.25 6.50	7.25 8.28	No No	left as is
						72 115				1.63				
COR3	External Corrosion	N/A	2.00	1155	1270		1250	1350	100		6.20	7.70	No	left as is
COR4	External Corrosion	N/A	2.00	775	790	15	690	700	10	0.95	7.10 6.80	8.00	No No	left as is
Commen		N/A	2.00	1215	1250	35	625	690	65	0.95	6.80	7.80	No	left as is

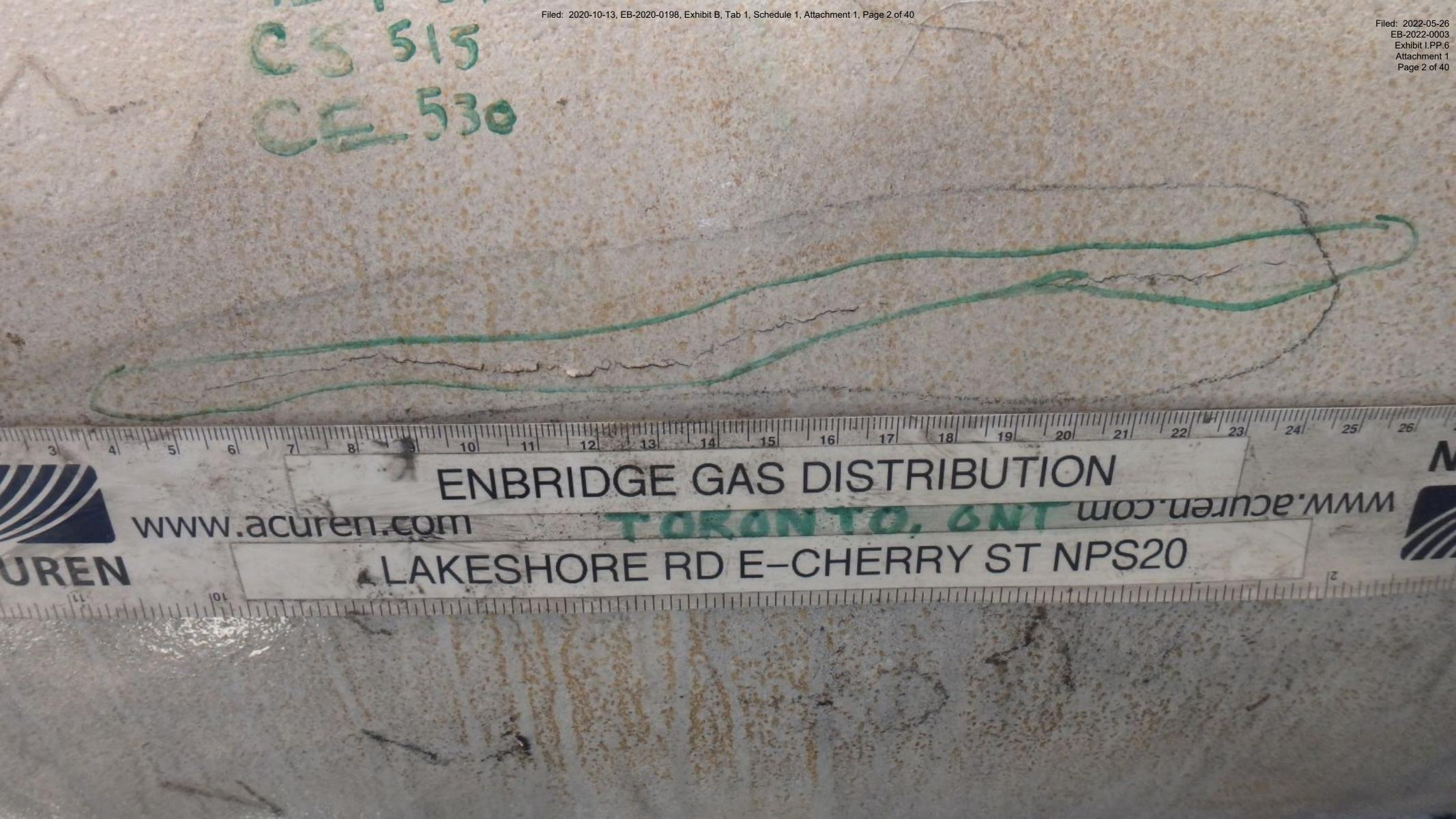
Comments		
Upon initial inspection	of the pipe at this site numerous abnorm	alities were noticed.

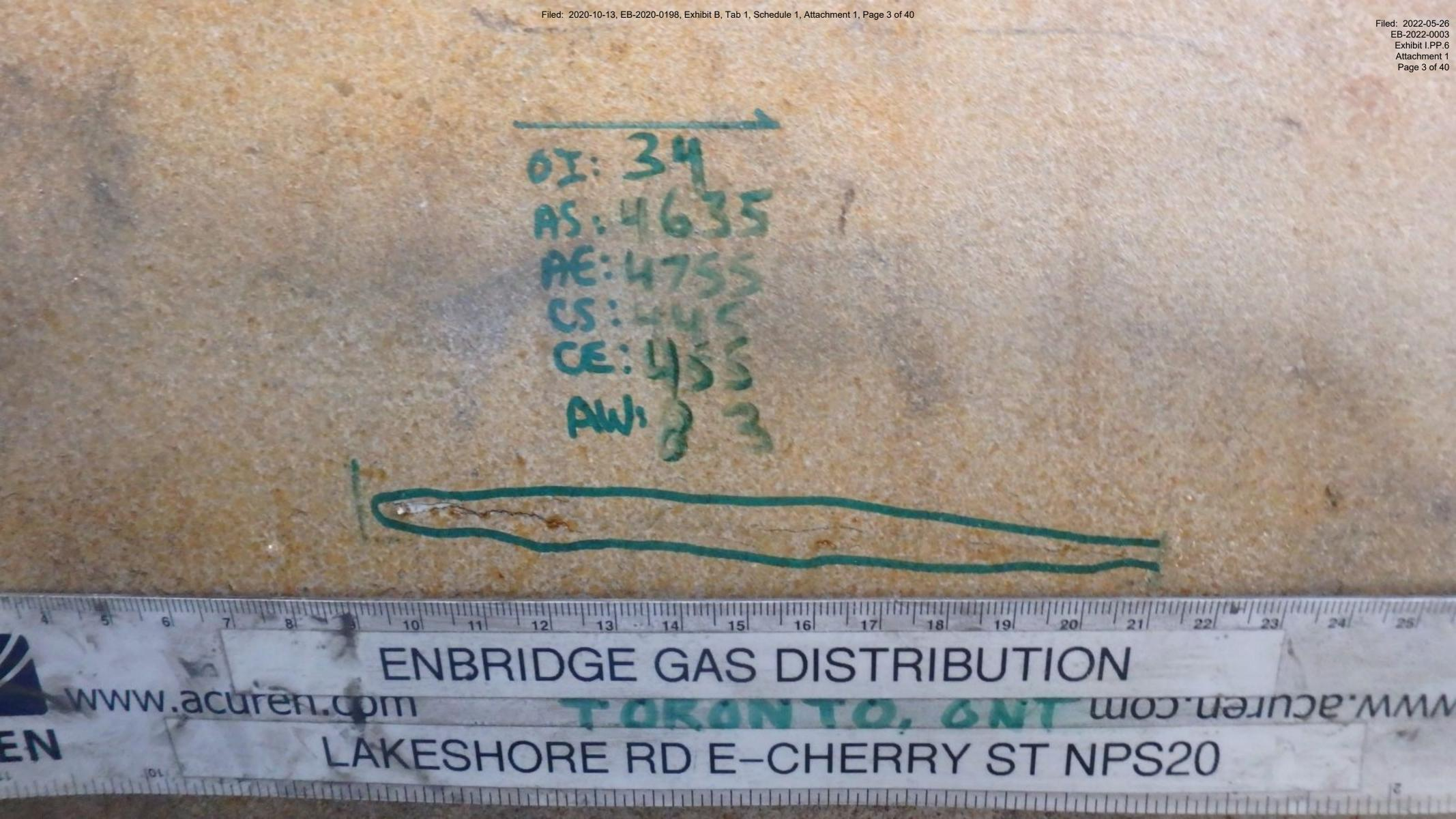
ke per your (Michael Tai) request we selected ten of the most severe mill scabs and manked them up, assessed them and removed them to gain a sample of the scabbing on the pipe, represent the different orientations of the features. Part of the assessment process is to quickly perform shear wave ultrasonic inspection of the indications to be removed to confirm the advante to be removed. Most of these features were not deep, and removed before 10% wall loss.


NDE Information

NDE Vendor:	Acuren group Inc	Technician 1:	Kurt Arnold
Assessment Start Date:	Thurs. May 24 2018	Technician 2:	Nick Weber
Assessment End Date:	Tuesday May 29 2019	Technician 3:	Sean Peltie

Filed: 2022-05-26 EB-2022-0003 Exhibit I.PP.6 Attachment 1 Page 1 of 40








Filed: 2020-10-13, EB-2020-0198, Exhibit B, Tab 1, Schedule 1, Attachment 1, Page 5 of 40₂₁ 22 23 24 25 26 27 28 29 30 ENBRIDGE GAS DISTRIBUTION www.acuren.com www.acuren.com LAKESHORE RD E-CHERRY ST NPS20 ACUREN

NEUNEN Exhibit I.PP.6 Page 5 of 40



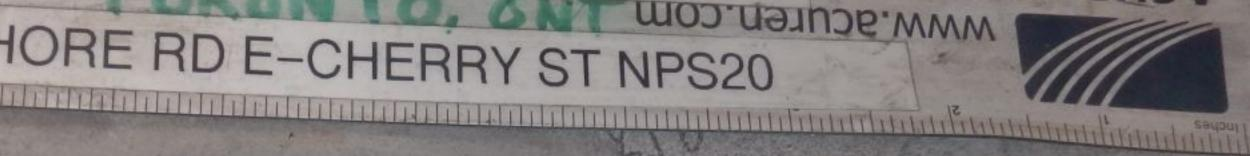




EB-2022-0003 Exhibit I.PP.6 Page 7 of 40


ENBRIDGE GAS DISTRIBUTION www.acuren.com

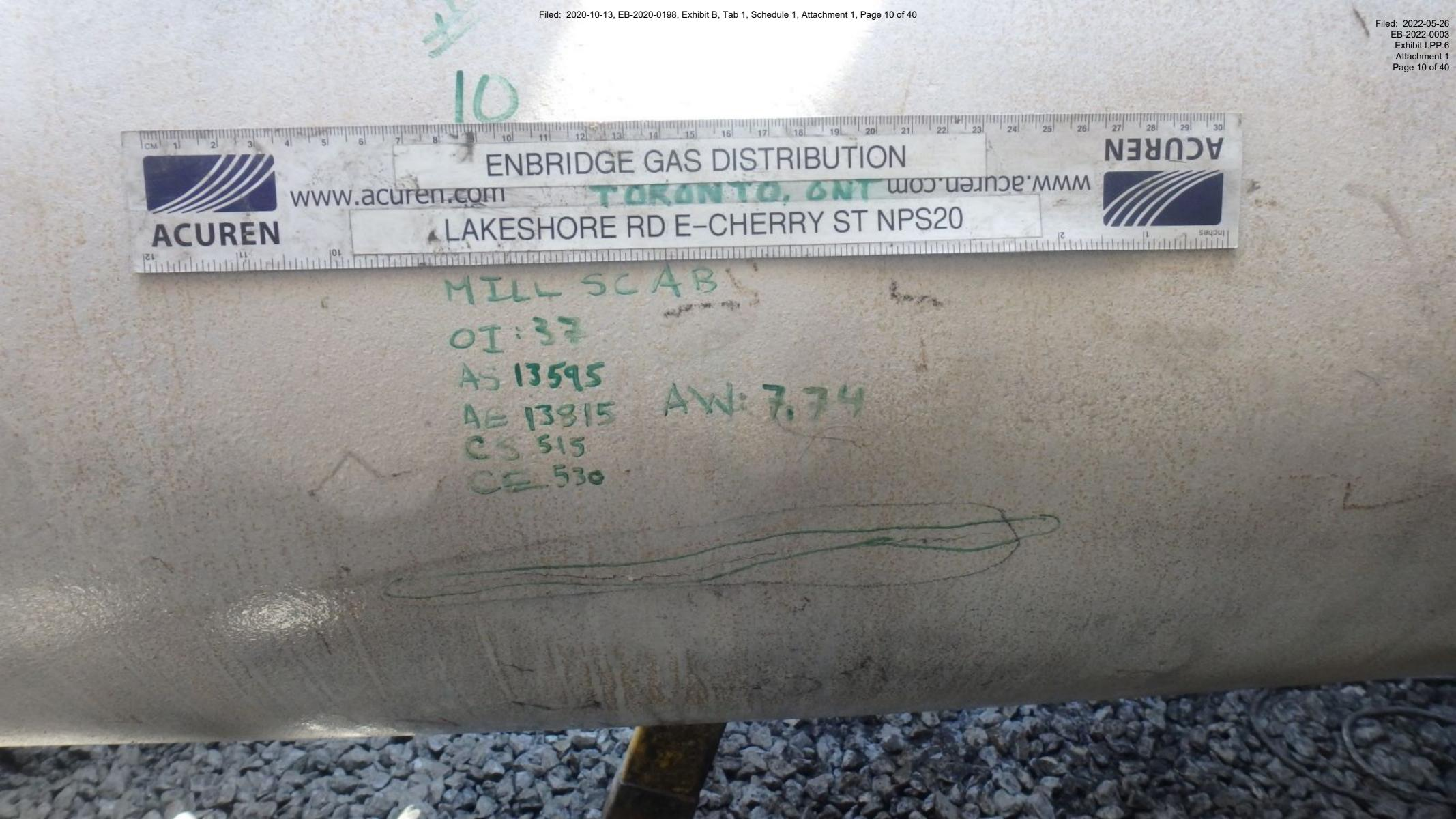
LAKESHORE RD E-CHERRY ST NPS20



OI: 36 AS: 10 126







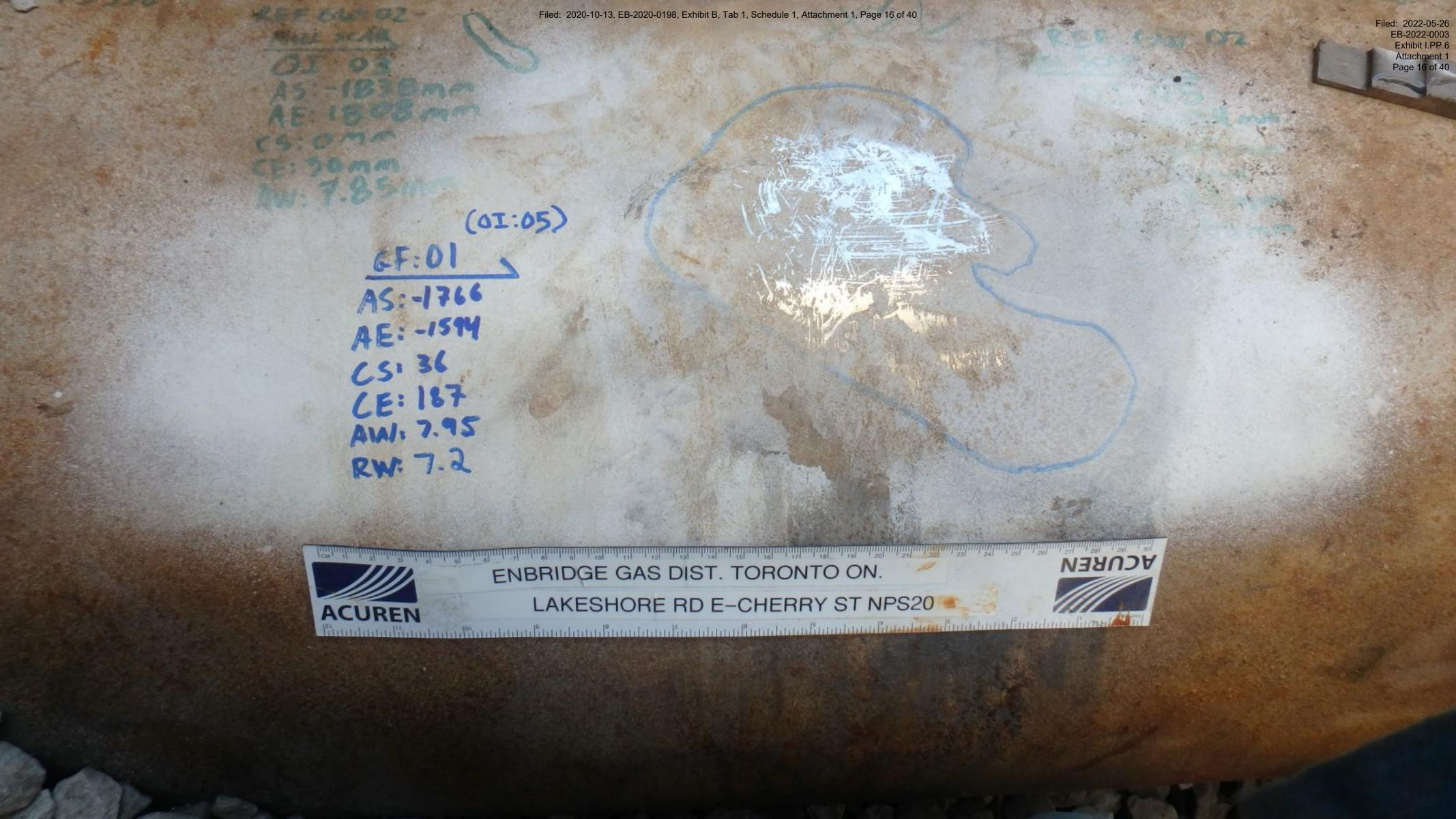





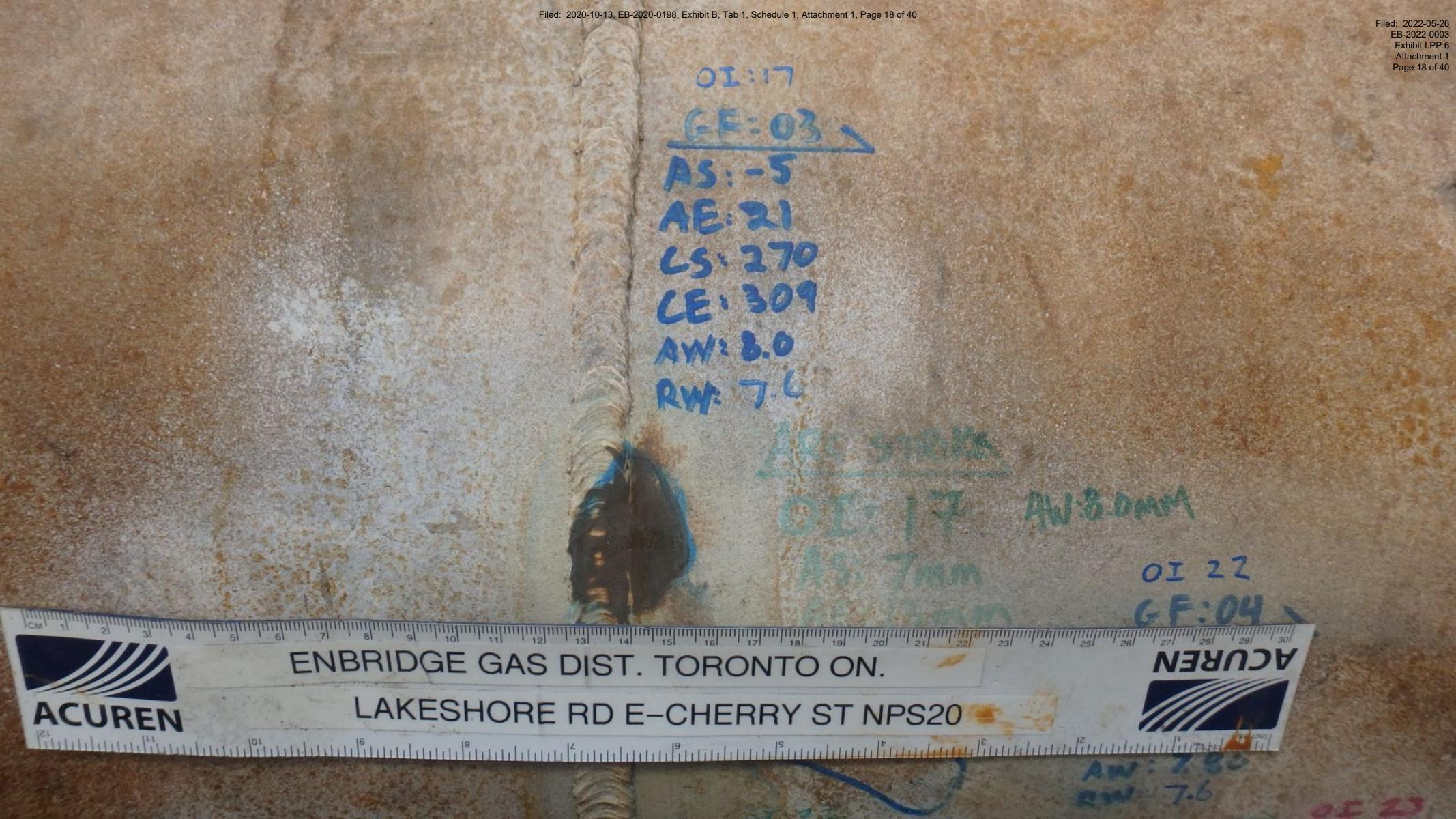


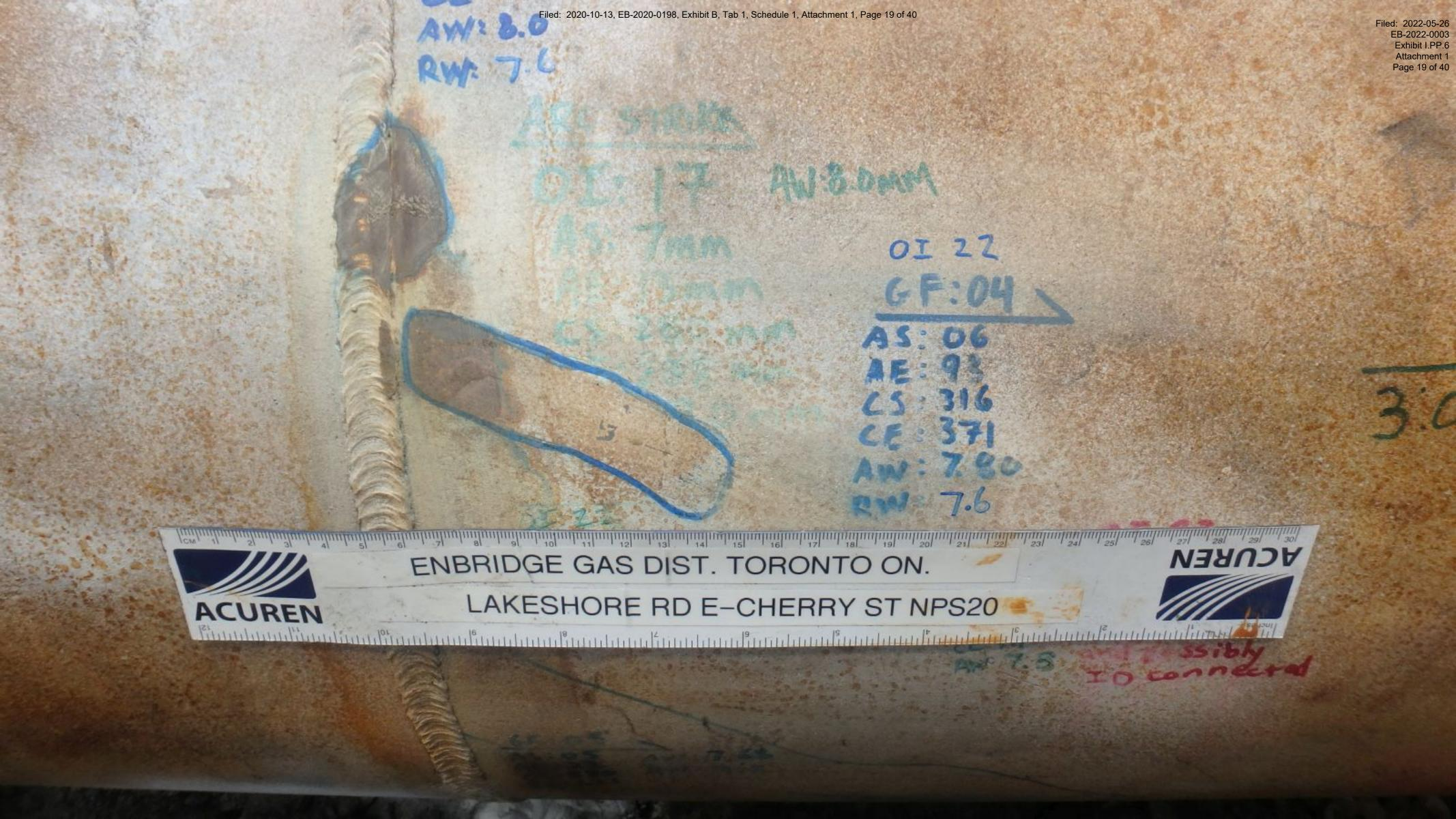


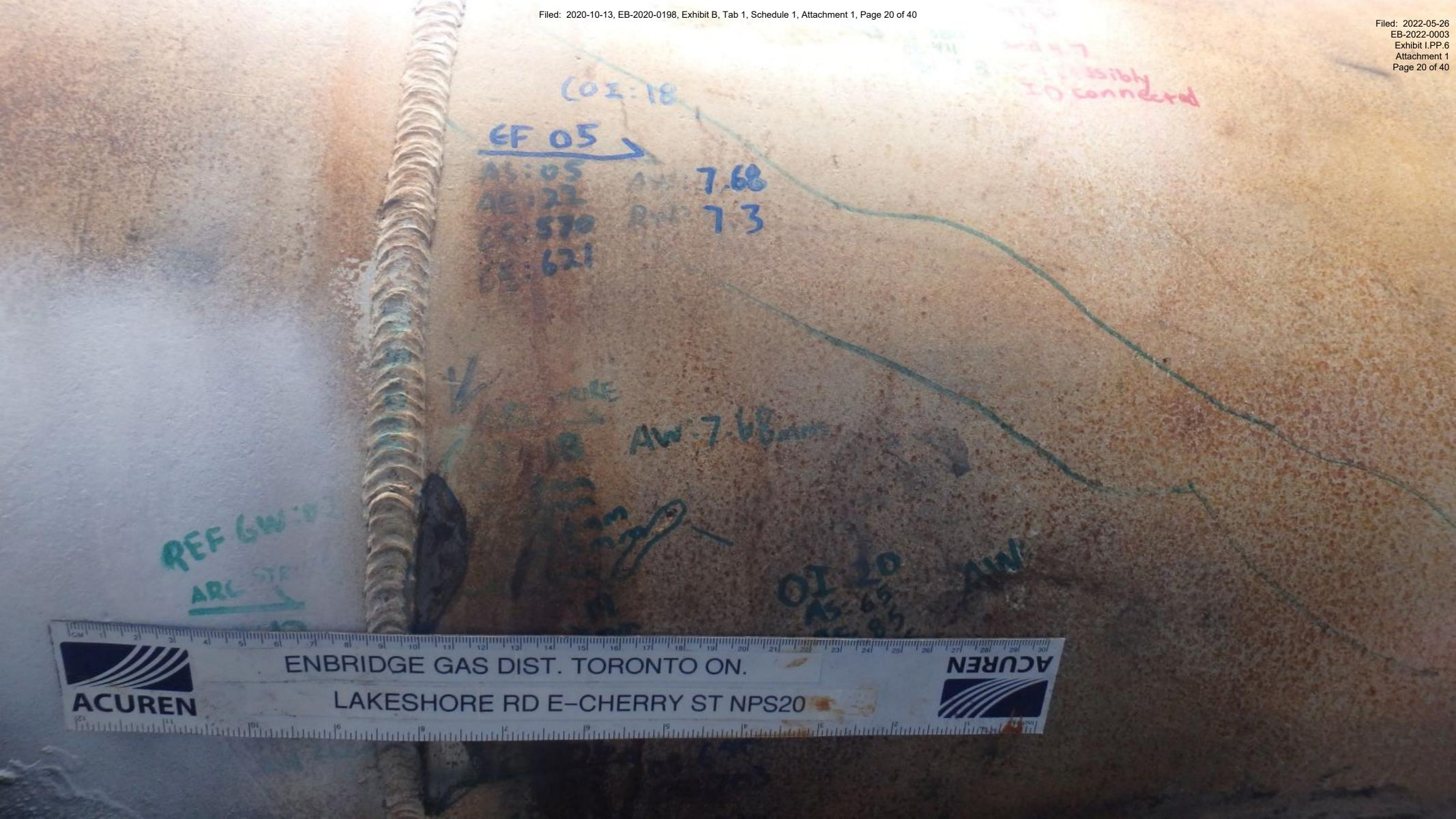




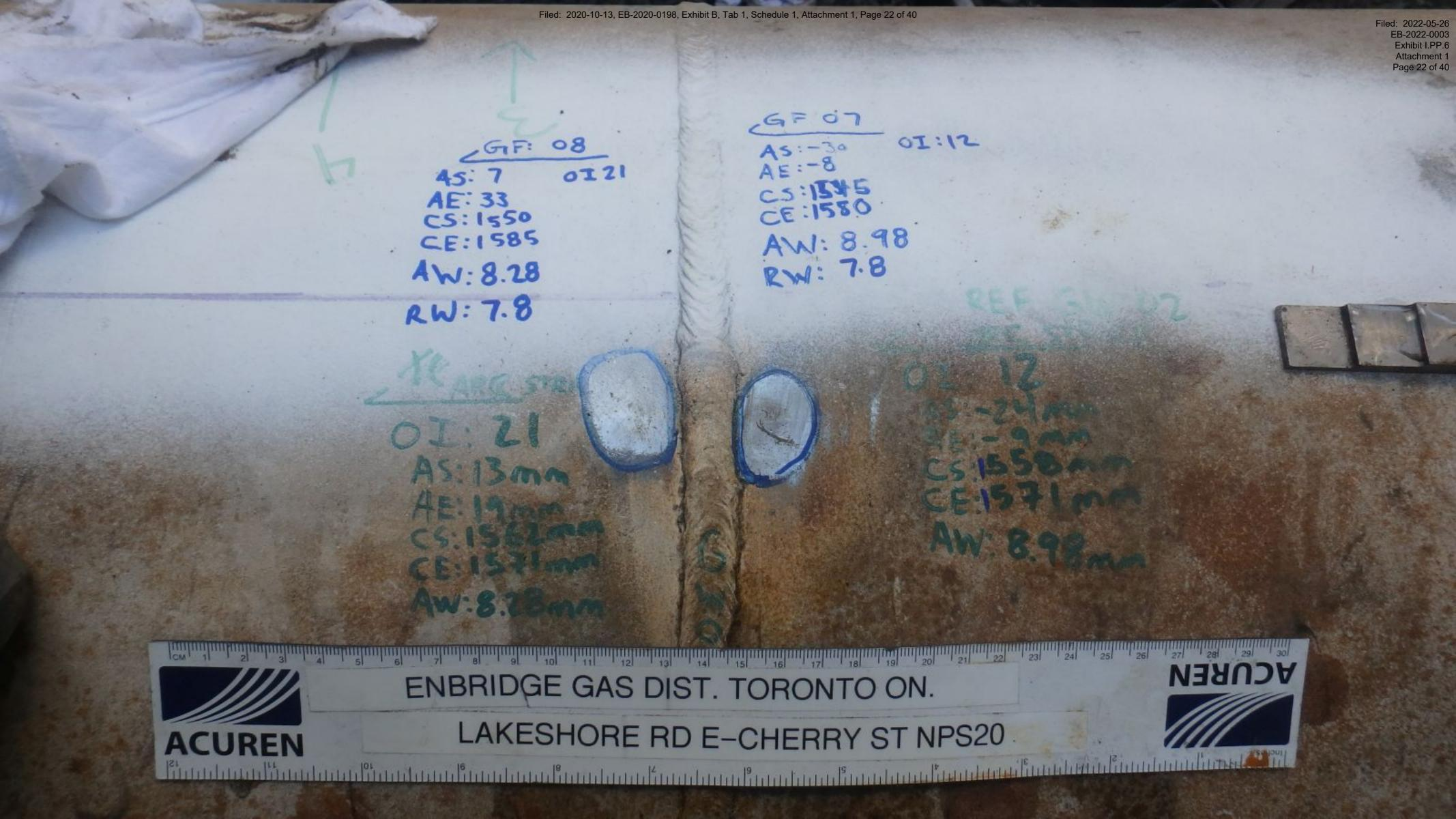












Page 23 of 40

A5 - 30 AW:8.45 AE: 04 RV:7.7 CS: 1305 CE:1370





ENBRIDGE GAS DIST. TORONTO ON.

LAKESHORE RD E-CHERRY ST NPS20



Filed: 2020-10-13, EB-2020-0198, Exhibit B, Tab 1, Schedule 1, Attachment 1, Page 24 of 40 A =: 15 CE: 1165 ENBRIDGE GAS DIST. TORONTO ON. LAKESHORE RD E-CHERRY ST NPS20

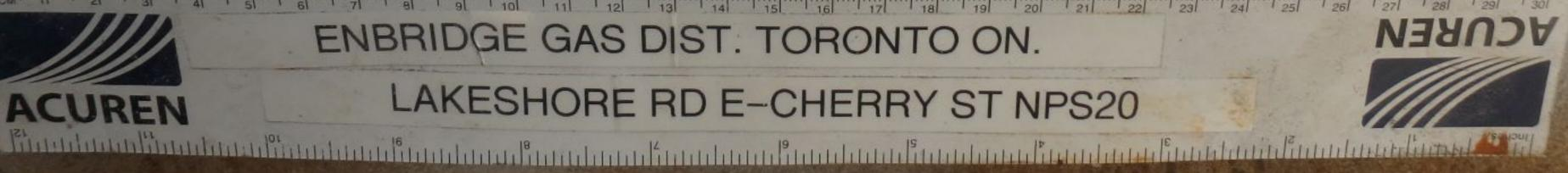


OI 32/33 AS: 2570 AE: 2665 AE: 283 CE: 388 AW: 7.70 RW: 7.5

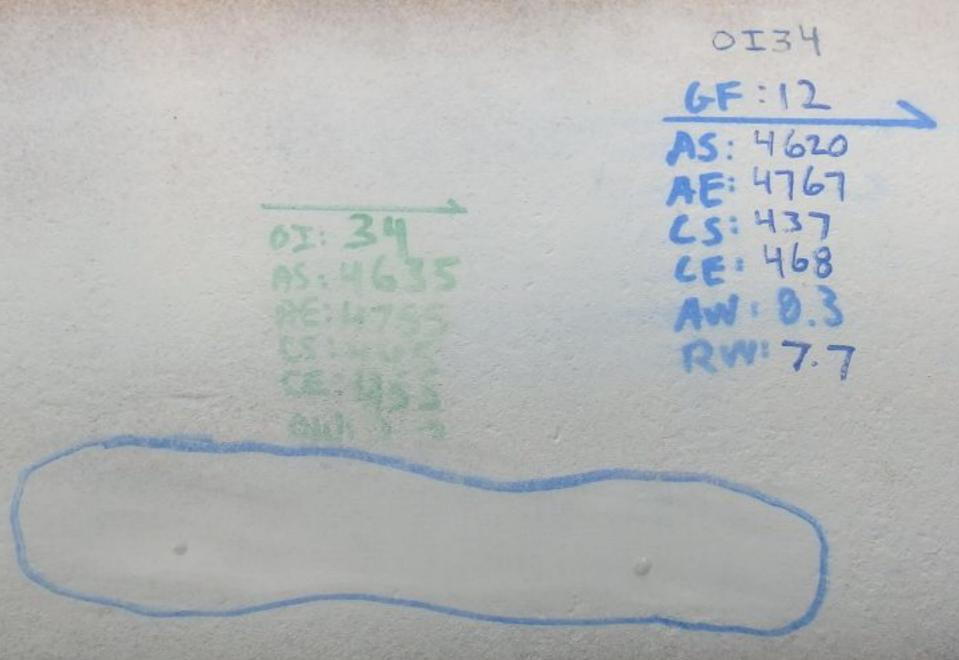


ENBRIDGE GAS DIST. TORONTO ON.

LAKESHORE RD E-CHERRY ST NPS20



Page 26 of 40





ENBRIDGE GAS DIST. TORONTO ON.

LAKESHORE RD E-CHERRY ST NPS20



Filed: 2022-05-26 EB-2022-0003 Exhibit I.PP.6 Page 27 of 40



ENBRIDGE GAS DIST. TORONTO ON. LAKESHORE RD E-CHERRY ST NPS20



CS- 1535 CE-1550 AW: 8.04

0135 GE 13 AS: 10 745 AE: 10 898 CS: 1525 CE: 1563 AW . 8.04 RW: 7.50

Filed: 2022-05-26 EB-2022-0003 Exhibit I.PP.6 Page 28 of 40



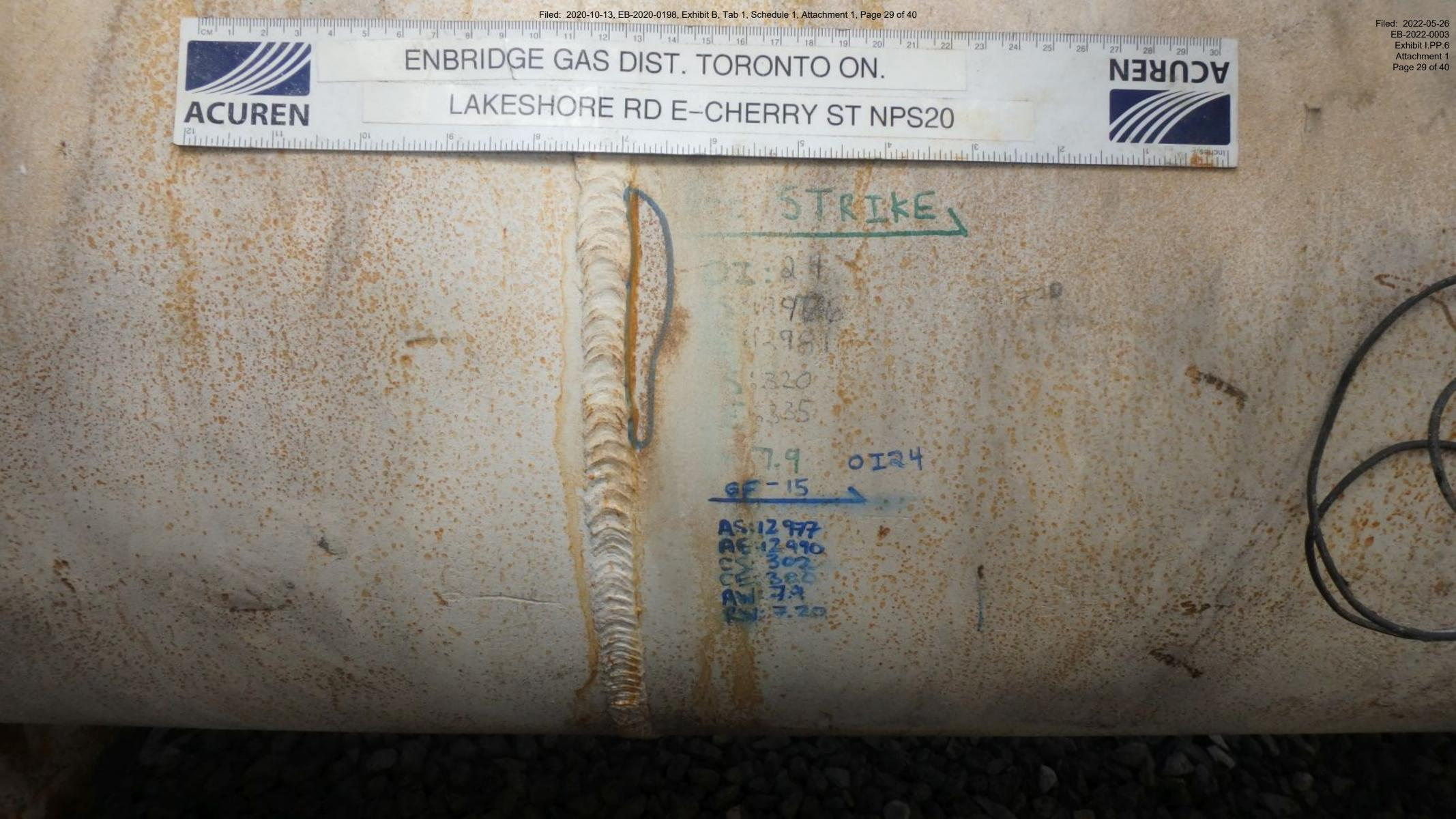
ENBRIDGE GAS DIST. TORONTO ON. LAKESHORE RD E-CHERRY ST NPS20

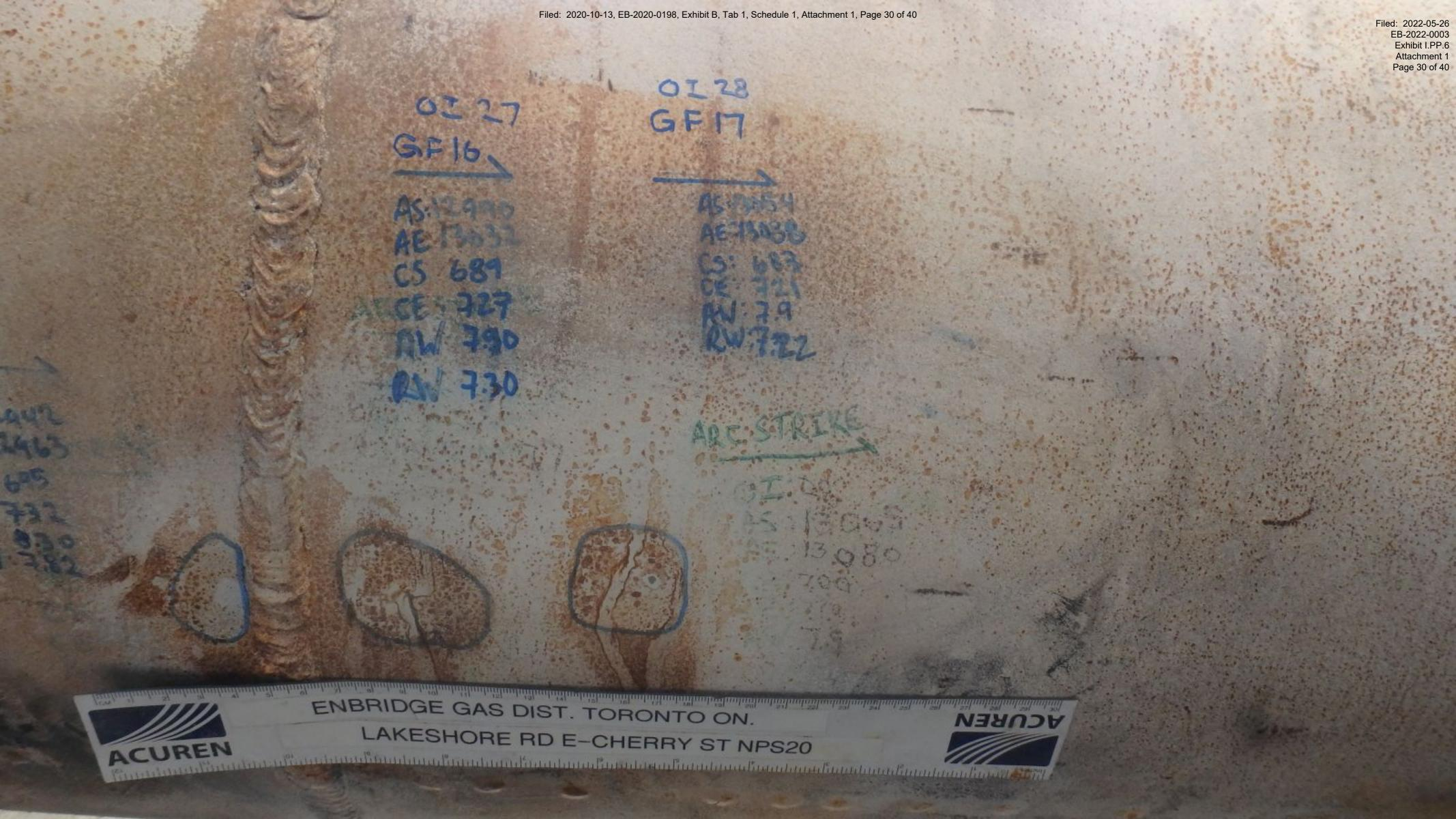


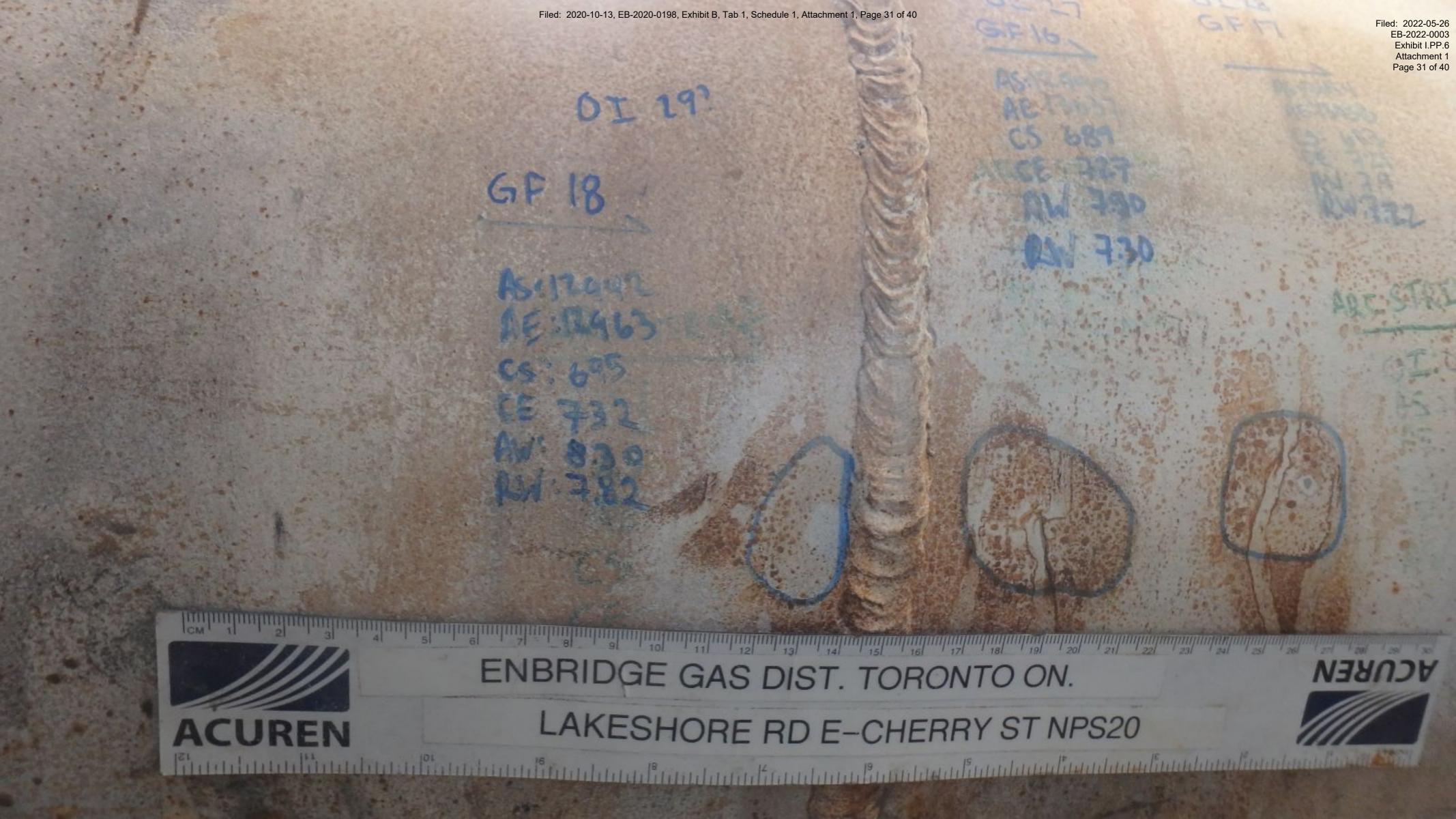
OI 36

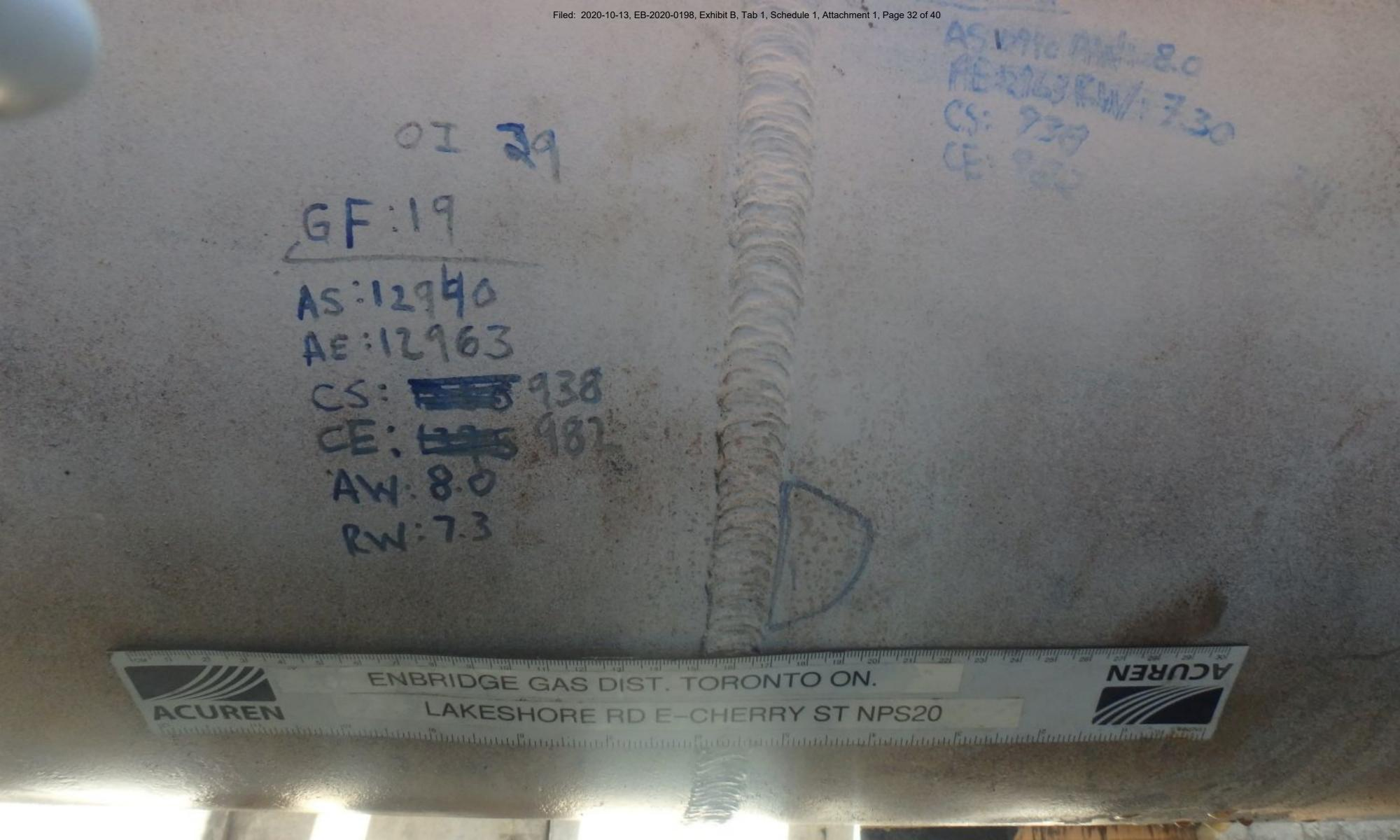
AW: 8.18

AS: 1000 AE: 10215 65:1310 CE:1345 AW: 8.18 PW 760

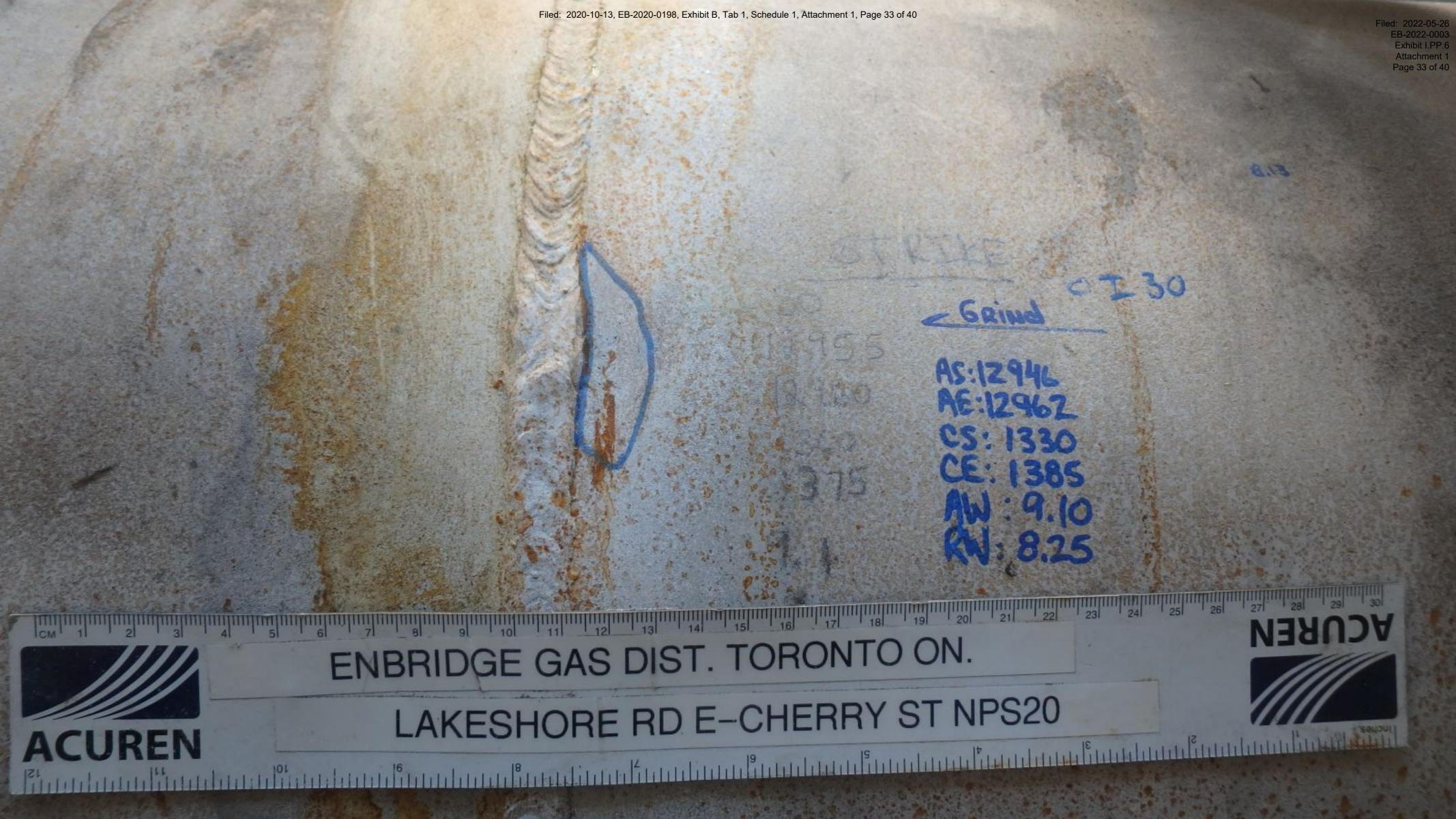




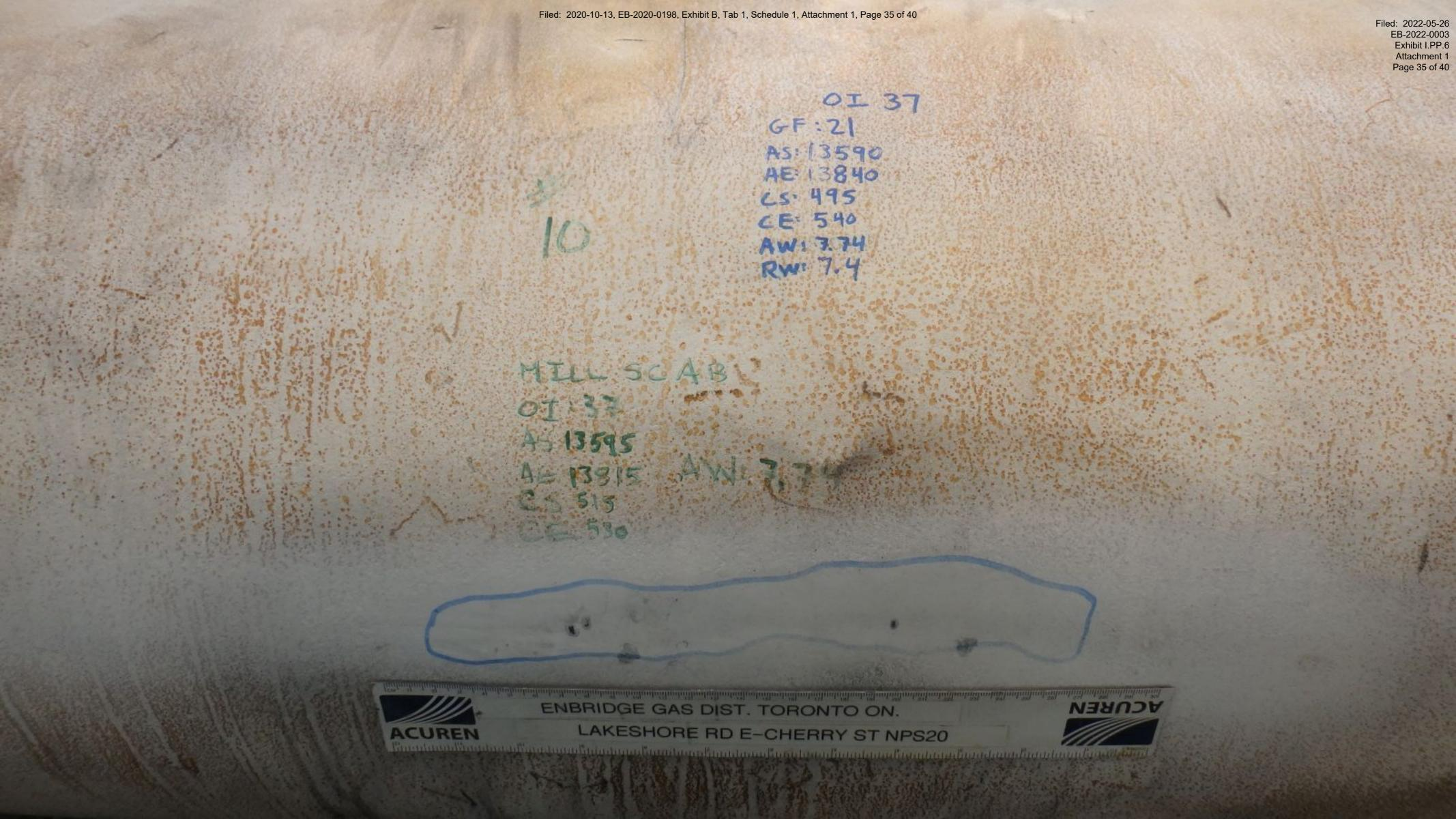


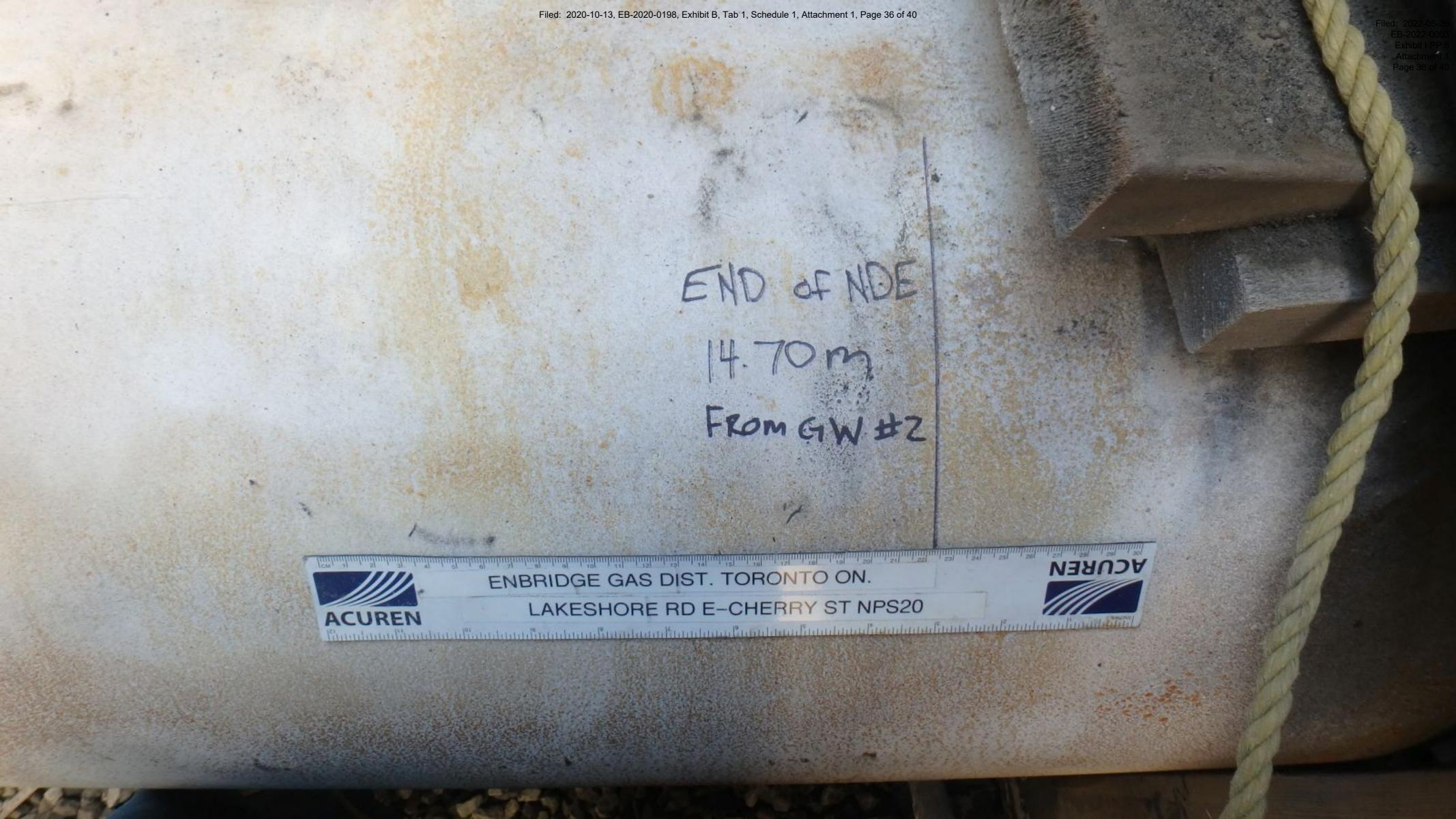


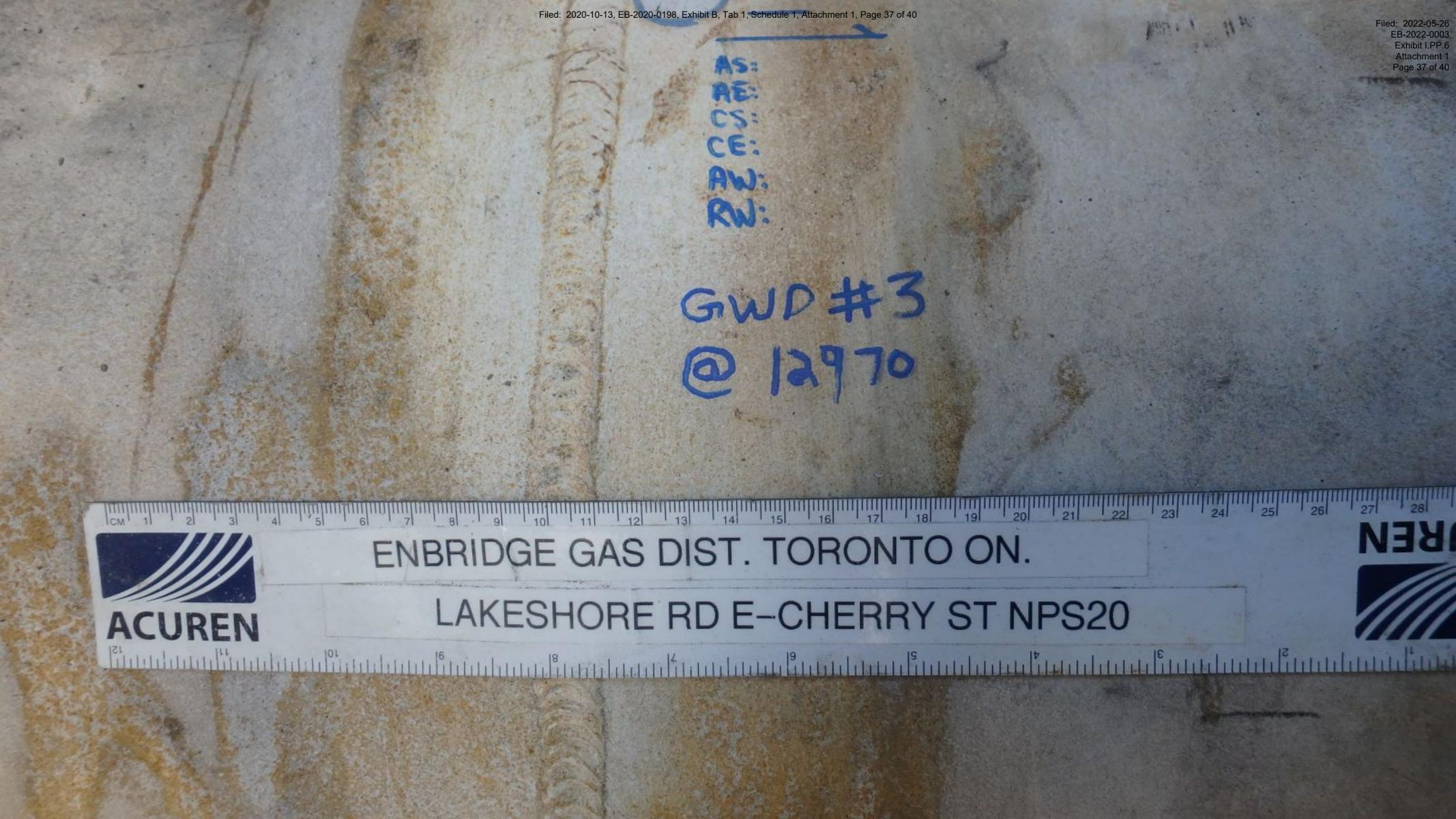
Filed: 2022-05-26 EB-2022-0003 Exhibit I.PP.6 Attachment 1 Page 32 of 40







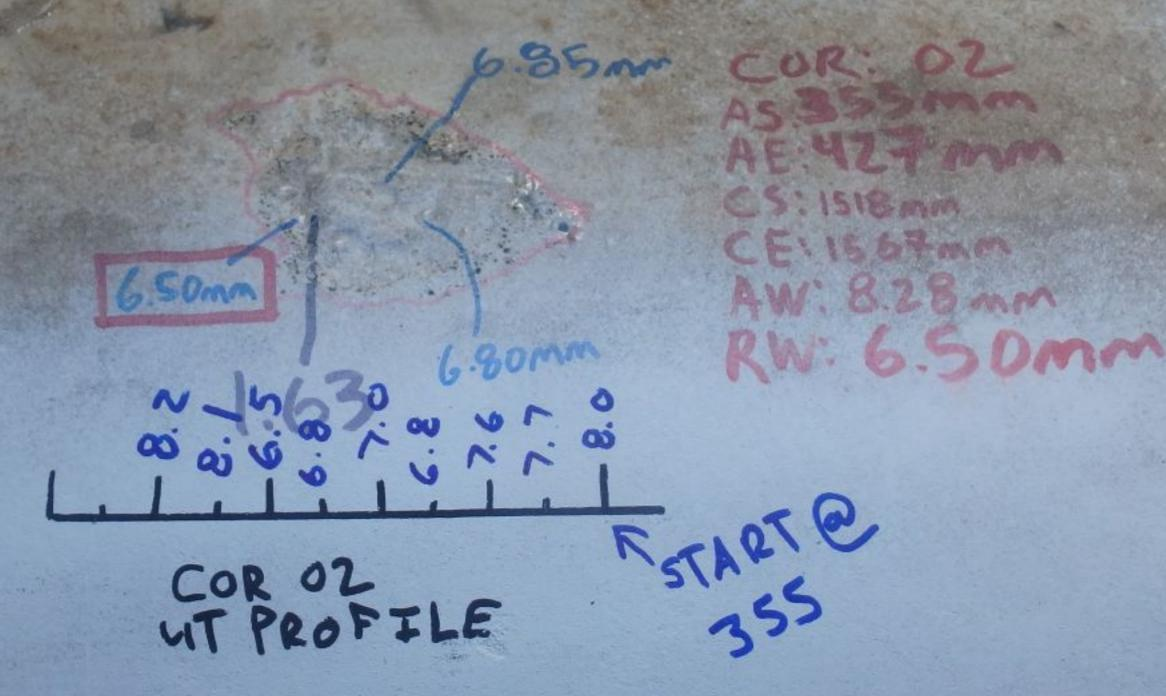




Filed: 2020-10-13, EB-2020-0198, Exhibit B, Tab 1, Schedule 1, Attachment 1, Page 38 of 40 AS:- 134 -Aw: 8-6 AE:- 123 mm K.W. C5: 1266 mm CE: 1325 mm $\frac{1}{1}$ ACUREN ENBRIDGE GAS DIST. TORONTO ON. LAKESHORE RD E-CHERRY ST NPS20 P.T:WA L.LING

Filed: 2022-05-26 EB-2022-0003 Exhibit I.PP.6 Attachment 1 Page 38 of 40

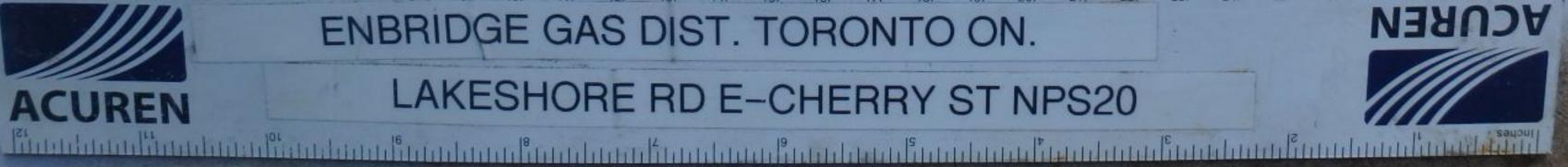
CE: 1561mm





ENBRIDGE GAS DIST. TORONTO ON.

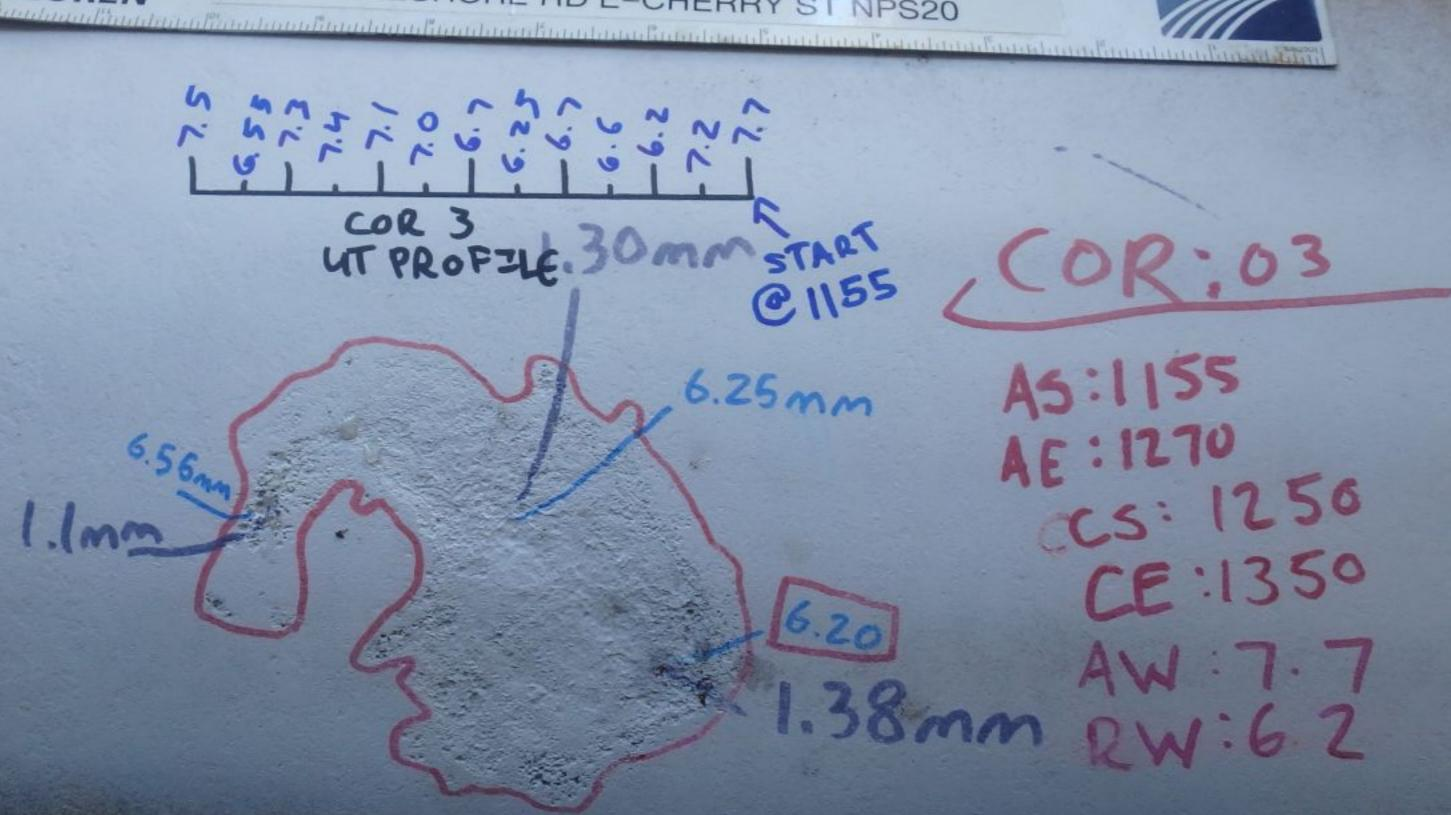
LAKESHORE RD E-CHERRY ST NPS20





aminimization mainimization milanimization milanimi ENBRIDGE GAS DIST. TORONTO ON. LAKESHORE RD E-CHERRY ST NPS20





Filed: 2020-10-13, EB-2020-0198, Exhibit B, Tab 1, Schedule 1, Attachment 2, Page 1 of 8



Filed: 2022-05-26 EB-2022-0003 Exhibit I.PP.6 Attachment 2 Page 1 of 8

ENBRIDGE GAS DISTRIBUTION PIPELINE INTEGRITY REPORT

NPS 20 IN KOL LINE
EXPLORATORY EXCAVATION

APRIL 2011

SCOPE OF SERVICES: The agreement of Acuren Group Inc. to perform services extends only to those services provided for in writing. Under no circumstances shall such services extend beyond the performance of the requested services. It is expressly understood that all descriptions comments and expressions of opinion reflect the opinions or observations of Acuren based on information and assumptions supplied by the owner/operator and are not intended nor can they be construed as representations or warranties. Acuren is not assuming any responsibilities of the owner/operator and the owner/operator retains complete responsibility for the engineering manufacture repair and use decisions as a result of the data or other information provided by Acuren. In no event shall Acuren's liability in respect of the services referred to herein exceed the amount paid for such services.

STANDARD OF CARE: In performing the services provided Acuren uses the degree of care and skill ordinarily exercised under similar circumstances by others performing such services in the same or similar locality. No other warranty expressed or implied is made or intended by Acuren.



NPS 20 in KOL - Dig #4

Date:	April 6, 2011

Exploratory Excavation

Dig ID:

This inspection took place at a site located west of the intersection of Lake Shore and Don Valley Parkway in Toronto ON.

The location for this excavation was selected by EGD, at the approximate GPS coordinates shown in the diagram. The scope of work included external manual corrosion mapping, magnetic particle inspection and ultrasonic inspection of exposed areas as per SCHULE C dated Nov 5, 2010 to the Acuren agreement.

A total of 900 mm of pipe were exposed and sandblasted, no girth weld was noted. No long seam weld was noted.

Water was constantly flowing onto the excavation. Per environmental requirements this water had to be extracted and disposed of at a separate facility which limited the amount of time available for any activity once in the excavation. The time limit being that required to fill the hydro vacuum truck.

Findings:

- Per visual observations of the Enbridge Gas crew the pipe coating showed evidence of a few small holidays, with buildup of a white powdery substance that resembled calcium carbonate.
- -The exposed pipe did not show any evidence of external corrosion. As shown in the photographs, the surface of the pipe appeared in very good condition. The pipe wall thickness was found to range from 7.7 mm to 8.3 mm. We were unable to locate the long seam weld, this coupled with the smooth variation in WT could indicate that the pipe is seamless.
- Ultrasonic inspection of all the cleaned areas did not show any evidence of laminations, inclusions or internal metal loss.
- -Magnetic particle inspection of the top half of the pipe did not show any OD connected indications. There were no indications of cracking at the surface of the pipe or SCC.
- Visual inspection did not revealed any external features.

At this point no further inspection or action is required at this site.

Filed: 2022-05-26 FB-2022-0003

Page 3 of 8



Pipeline Integrity Field Inspection Report NPS 20 in KOL - Dig #4 Exploratory Excavation

	ED-2022-0003
	Exhibit I.PP.6
Client:	Enbridge Gas Distribut Attachment 2

Ref Girth Weld: Unknown

Date: April 6, 2011

				Rei Girth Weid: On	
Work Request #		_		PO #	
Basic Information	<u>n</u>				
Reference Girth Weld		Reference Girth Weld			
#:	N/A	ODO:_	N/A	_	
Pipe Information					
Line #:		Line Diameter (mm):	508.0	Weld Seam Type:	Unknown
Nominal Pipewall Thickness (mm):	7.92	Actual Pipewall Thickness (mm):	7.80	Dig #	4
LI Dig Informatio	o <u>n</u>				
Type of ILI Tool:		ILI Inspection Date:	N/A	Tool Vendor:	N/A
Reason for Excavation:					
ocation Informa	<u>tion</u>				
Site	Feature	GPS C	oordinates	Elevation	
One	rodiaro	N	W	(Geodetic)	
	Approx site location	43.65309 °	79.34419 ⁰		
4					
Above Ground Marker:		Distance from AGM to	N/A	GW is U/S or D/S to AGM:	N/A
		GW (III)	N/A	AGM	IN/A
xcavation Infor	<u>mation</u>				
Start of NDE to		End of NDE to			
Reference Point (m):	N/A	End of NDE to Reference Point (m):	N/A	Depth of Cover (m):	1.40
	N/A	End of NDE to Reference Point (m): Excavation Width (m):		Depth of Cover (m):	1.40
Reference Point (m): Excavation Length	N/A	Reference Point (m): _		Depth of Cover (m):	1.40
Reference Point (m): Excavation Length (m):	N/A	Reference Point (m): _		Method of detecting the LS weld	1.40
Reference Point (m): Excavation Length (m):	N/A 3.50	Reference Point (m): Excavation Width (m): Type of Joint	2.50 Longseam Orientation	Method of detecting	1.40
Reference Point (m): Excavation Length (m):	N/A 3.50 Joint Length (m)	Reference Point (m): Excavation Width (m): Type of Joint Exposure	2.50 Longseam Orientation (Clock Position)	Method of detecting the LS weld	1.40
Reference Point (m): Excavation Length (m):	N/A 3.50 Joint Length (m)	Reference Point (m): Excavation Width (m): Type of Joint Exposure	2.50 Longseam Orientation (Clock Position)	Method of detecting the LS weld	1.40
Reference Point (m): Excavation Length (m):	N/A 3.50 Joint Length (m)	Reference Point (m): Excavation Width (m): Type of Joint Exposure	2.50 Longseam Orientation (Clock Position)	Method of detecting the LS weld	1.40
Reference Point (m): Excavation Length (m):	N/A 3.50 Joint Length (m)	Reference Point (m): Excavation Width (m): Type of Joint Exposure	2.50 Longseam Orientation (Clock Position)	Method of detecting the LS weld	1.40
Reference Point (m): Excavation Length (m):	Joint Length (m)	Reference Point (m): Excavation Width (m): Type of Joint Exposure	2.50 Longseam Orientation (Clock Position) Not Found	Method of detecting the LS weld	
Reference Point (m): Excavation Length (m): GW Number Exposed N/A	Joint Length (m)	Reference Point (m): Excavation Width (m): Type of Joint Exposure Partial	2.50 Longseam Orientation (Clock Position) Not Found	Method of detecting the LS weld	
Reference Point (m): Excavation Length (m): GW Number Exposed N/A	N/A 3.50 Joint Length (m) N/A Gui	Reference Point (m): Excavation Width (m): Type of Joint Exposure Partial	2.50 Longseam Orientation (Clock Position) Not Found	Method of detecting the LS weld	
Reference Point (m): Excavation Length (m): GW Number Exposed N/A Technician 1:	Joint Length (m) N/A Gui	Reference Point (m): Excavation Width (m): Type of Joint Exposure Partial Partial Iermo Solano Signature Structure to	2.50 Longseam Orientation (Clock Position) Not Found	Method of detecting the LS weld UT	
Reference Point (m): Excavation Length (m): GW Number Exposed N/A	N/A 3.50 Joint Length (m) N/A Guil	Reference Point (m): Excavation Width (m): Type of Joint Exposure Partial Partial lermo Solano Solano Signature	2.50 Longseam Orientation (Clock Position) Not Found	Method of detecting the LS weld UT	

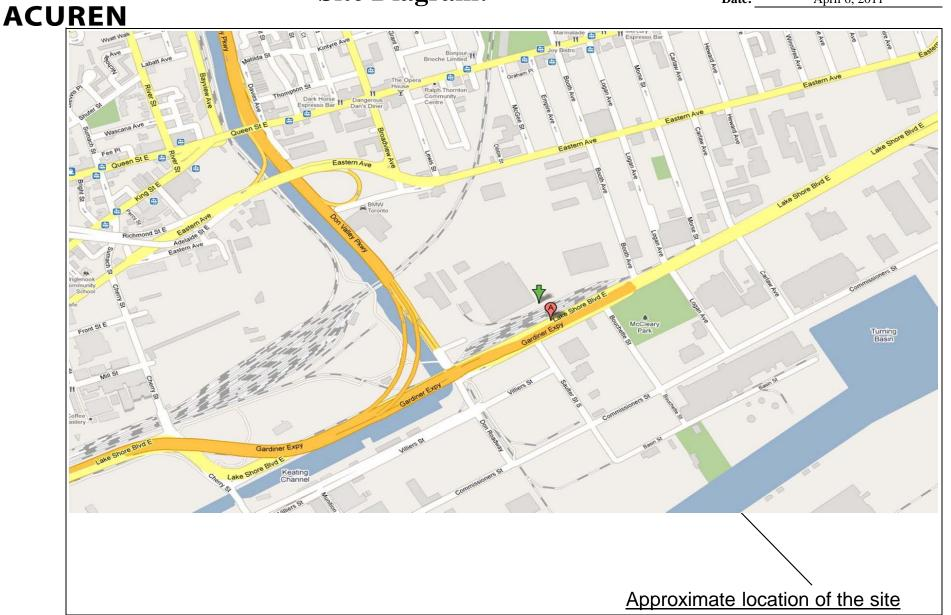
Page 4 of 8

Dig ID: NPS 20 in KOL - Dig #4

Date:

April 6, 2011

Site Diagram:



Dig ID: NPS 20 in KOL - Dig #4

Date:

20 in KOL - Dig #4 Page 5 of 8 April 6, 2011



Site Diagram:



Filed: 2020-10-13, EB-2020-0198, Exhibit B, Tab 1, Schedule 1, Attachment 2, Page 6 of 8



Pipeline Integrity Field Report NPS 20 in KOL - Dig #4 Exploratory Excavation

Client: Enbridge Gas Distribution
Date: April 6, 2011
Girth Weld: Unknown

Filed: 2022-05-26 EB-2022-0003 Exhibit I.PP.6 Attachment 2 Page 6 of 8

Equipment

ULTRASONICS							
Scan Type	✓ A 🗌 B	✓ Flaw ✓	Thickness	ттм			
	Instrument			Ty _l Single	pe Dual	Frequency (MHz)	Serial #
Manufacturer	Krautkramer 52L		0°		<i>□</i>	7.5 - FH2E	0165H5
Serial #	00R1T8		0°	7		12 - Pencil	17935
Cal. Due Date	30-Dec-11		60°				
Range	0-12.7 mm thickness		60°				
Transfer Value	0 db						
Cal Block	Step wedge S/	N 08-7966					
Cal Block	Rompas S/	N 2296					
			Other:				
Couplant	Sonoglide Grade 20		Other:				
Scan Type	A B	☐ Flaw ☐	Thickness FAST	тм			
	Instrument		Transducer	Ty Single	pe Dual	Frequency (MHz)	Serial #
Manufacturer						,	
Serial #							
Cal. Due Date							
Range							
Transfer Value							
Cal Block	S/	N					
Cal Block		N					
			Other:				
Couplant			Other:				
MAGNETIC PARTIC	<u>lle</u>						
MPI Equipment							
Manufacture	r Contour Probe	Ту	pe Yoke B100F	S/N	3085	Cal. Due Date	14-Jun-11
Manufacture	r	Ту	pe	S/N		Cal. Due Date	
Manufacture	r		ре	S/N		Cal. Due Date	
Manufacture	r	Ту	ре	S/N		Cal. Due Date	
Manufacture	r	Ту	pe	S/N		Cal. Due Date	
Manufacture	ır		ре	S/N		Cal. Due Date	
Magnetizing Method	✓ AC or	DC J Con	tinuous or 🗌 F	Residual	7	Yoke Coil	
Technician	Guillermo S	Solano	650	dano		1169	91
	Name		Sig	nature		CGSB N	umber

Signature

Technician

CGSB Number

ENBRIDGE GAS DISTRIBUTION



01 - Site location facing downstream



02 - Exposed areas NPS 20 in KOL LINE

ENBRIDGE GAS DISTRIBUTION

Filed: 2022-05-26 EB-2022-0003 Exhibit I.PP.6 Attachment 2 Page 8 of 8



03 - Pipe found in good condition

DO2297 Enbridge NPS 36 Site #2 Final Report

TEAM INDUSTRIAL SERVICES PIPELINE INC.

ENBRIDGE GAS DISTRIBUTION INC.

Final Report – NPS 20" Kipling to Oshawa Site #3

TISI DMMS #: DO2297

Pipeline: NPS 20 Kipling to Oshawa

Site: #3

ILI Feature: EML A016, A017, A018, A019 Report Date: December 10th, 2014

Prepared For:

Greg Knopinski, P.Eng
Project Manager, Gas Storage and Transmission System Integrity

Enbridge Gas Distribution Inc. 500 Consumers Road, 5th Floor, Toronto, ON M2J 1P8

greg.knopinski@enbridge.com

Prepared By:

Joel Djordjevic
Pipeline Manager – Eastern Canada

781 Westgate Road Oakville, ON L6L 6R7

Joel.Djordjevic@TeamInc.com

WO: 50742264 PO: 10931854

DO2297 Enbridge NPS 36 Site #2 Final Report

TABLE OF CONTENTS

Tak	able of Contents	2
1.	Introduction	3
2.	Summary of Results	3
2	2.1 Site Summary	3
3.	Pipeline Details	4
4.	Soil & Landscape information	4
5.	Coating Assessment	5
6.	Site Drawing and Joint details	6
7.	Remediation	7
8.	Equipment	8
9.	Site Photographs	9
Fig	gure 1: Site Location	3
Fig	gure 2: Diagram of the Excavation	6
Tak	able 1: Site Summary	3
Tak	able 2: Pipeline Information	4
Tak	able 4: Site Location	4
Tak	able 5: Pipeline Information	5
Tak	able 3: Remediation	7
API	PPENDIX A: MPI Report	13
	PPENDIX B: UT Report	
	PPENDIX C: Enbridge Forms	

DO2297 Enbridge NPS 36 Site #2 Final Report

1. INTRODUCTION

TISI (Team Industrial Services Inc.) arrived onsite on December 10th,2014 to perform Assessment of Features EML A016 to A019, Site #2 on the NPS 20" Kipling to Oshawa.

2. SUMMARY OF RESULTS

The ILI corrosion features, A016, 17, 18 and 19, have been combined into one large cluster since they were in close proximity. The cluster measured 350 mm and 254 mm wide. A river bottom grid was used as a guide to measure the remaining wall thicknesses throughout the feature with a UT instrument. The lowest reading for wall thickness was 3.15 mm remaining wall. Magnetic particle inspection was performed on the NDE area, and three manufacturing defects were discovered. The features were removed with light buffing, which did not exceed 10% wall loss. A moldable clock spring was placed on the pipe for preventative measures. The dimensions and location of the clock spring are not present in this report because the information was not provided to us, however picture of the clock spring are present.

2.1 SITE SUMMARY

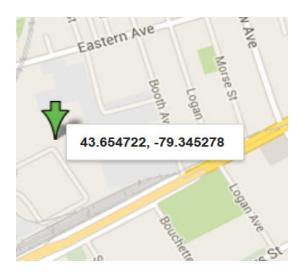


Figure 1: Site Location

Table 1: Site Summary

Type of Excavation:	Validation
Action Item(s):	EML A016, A017, A018, A019
Date of Excavation:	December 5, 2014
Date of Remediation:	December 19, 2014
Type of Remediation:	Moldable clock spring
Total Exposed Pipeline Length (m)	3.75
Depth of Excavation (m)	2.20
Depth from the Surface to T.O.P. (m)	1.2
Total Length of Coating Removed (m)	1.37
Total length of Re-Coat (m)	NP
Total Length of MPI (m)	1.37
Advanced Inspection Method for Feature	UT
Identification	
Other Inspections/Assessments	MPI
Performed	
Description of Remediation Activity	Moldable Clockspring

DO2297 Enbridge NPS 36 Site #2 Final Report

3. PIPELINE DETAILS

Table 2: Pipeline Information

Name	NPS 20 Kipling to Oshawa		
Length (km)	NP		
Diameter (mm)	508		
Nominal Wall Thickness (mm)	7.7		
Grade	NP		
SMYS %	NP		
Longitudinal Seam Type	NA		
MAOP (kPa)	NP		
MOP (kPa)	NP		
Design Factor	N/P		
Pipe Manufacturer	N/P		
Year of Installation	1962		
Date of Last Hydro Test	N/P		
Mainline Coating	Coal Tar Enamel		
Weld Coating	Pipe Manufacturer N/P Year of Installation 1962 Date of Last Hydro Test N/P Mainline Coating Coal Tar Enamel		
Current Product In the Pipeline	Natural Gas		
Past Product	Natural Gas		

4. SOIL & LANDSCAPE INFORMATION

Table 3: Site Location

Land Use	R.O.W.
Land Owner	N/P
Legal Description	R.O.W.
Site Position	Level
Topography	Level
Parent Soil	Lacustrine
Soil Texture	Sandy Loam
Soil pH	NA
Soil Temperature (Celsius)	NA
Soil Resistivity (ohms-cm)	957.5
Are Carbonates Present	NA
Field Estimate of CaCO3	NA
Average Pipe to Soil CP (V)	-1.278
Soil Redox Potential (ORP) (mV)	NA
Drainage	Imperfect
Visible Salts	N/A
Gleying	Slightly
Mottling Abundance	Common
Mottling Contrast	Faint
Mottling Size	Fine

DO2297 Enbridge NPS 36 Site #2 Final Report

5. COATING ASSESSMENT

Coating was removed and the pipe surface was prepared by blasting with a medium to remove all surface features that would have inhibited NDT inspection prior to TISI technicians arriving onsite. Therefore, pipe surface assessment of the coating condition and the pipe surface condition could not be observed.

Table 4: Pipeline Information

Mainline Coating Type	Coal Tar Enamel
Weld Coating Type	Coal Tar Enamel
Weld coating Condition	N/A
Corrosion Deposits	N/A
Dominant Deposit Color	N/A
Dominant Deposit Texture	N/A
Magnetic Reaction	N/A
Carbonate Reaction	N/A
Sample Number	N/A
Associated Feature?	N/A

DO2297 Enbridge NPS 36 Site #2 Final Report

Filed: 2022-05-26 EB-2022-0003 Exhibit I.PP.6 Attachment 3 Page 6 of 29

6. SITE DRAWING AND JOINT DETAILS

Date:	December 10, 201	4	Nominal Wall Thickness:	7.92	mm				
U/S Compressor Station:	NA		Pipe Diameter:	508	mm				
Line:	NPS 20 Kipling to	Oshawa							
RGW GPS:	43° 39'17"	North							
	79° 20'43"	West							
Flow									

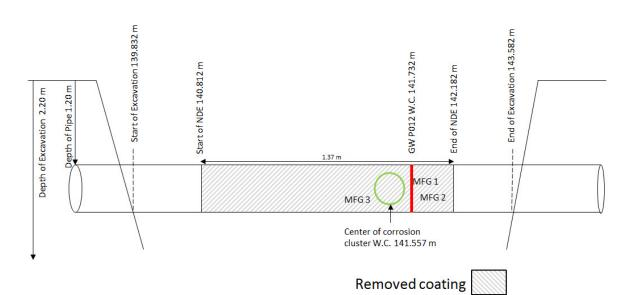


Figure 2: Diagram of the Excavation

Joint ID	ILI Joint Length (m)	ILI Longseam Orientation (0'clock)	ILI Nominal Wall Thickness (mm)	Manufacturer	Grade	Class	GW Type	Measured Wall Thickness (mm)	Exposed Joint Length (m)	Removed Coating and MT Length (m)	L/S Orientation (O'Clock)	Original Coating Type	MPI Performed	Pipe Temp. (°C)
P011	13.289	NA	7.92	NP	NP	NP	Field Weld	7.7	1.90	0.920	NA	Coal Tar	Y	2
P012	NA	NA	7.92	NP	NP	NP	Field Weld	7.7	1.85	0.450	NA	Coal Tar	Y	2

DO2297 Enbridge NPS 36 Site #2 Final Report

Filed: 2022-05-26 EB-2022-0003 Exhibit I.PP.6 Attachment 3 Page 7 of 29

7. REMEDIATION

Table 5: Remediation

	Pip	eline Data		Repair Type					Coating Information				
Action Item	ILI Weld/Joint ID	Absolute Distance (m0	Repair/ Remediation Date	Recoat	Type Reinforcing Sleeve Type A Sleeve	Composite Sleeve	Pipe Replacement	Buffed	Begin recoat ILI Abs. Distance (m)	End Recoat ILI Abs. Distance (m)	Total Recoated Length (m)	Coating Manufacturer	Coating Product Name/#
A016	P012	141.549	N/P	NO	NO	YES	NO	NO	N/A	N/A	N/A	N/A	N/A
A017	P012	141.580	N/P	NO	NO	YES	NO	NO	N/A	N/A	N/A	N/A	N/A
A018	P012	141.641	N/P	NO	NO	YES	NO	NO	N/A	N/A	N/A	N/A	N/A
A019	P012	141.671	N/P	NO	NO	YES	NO	NO	N/A	N/A	N/A	N/A	N/A

Filed: 2020-10-13, EB-2020-0198, Exhibit B, Tab 1, Schedule 1, Attachment 3, Page 8 of 29



Filed: 2022-05-26 EB-2022-0003 Exhibit I.PP.6 Attachment 3

DO2297 Enbridge NPS 36 Site #2 Final Report

Line: NPS 20 Kipling to Oshawa

8. EQUIPMENT

6)			
	NB	RI	DG	E

Pipeline Integrity Field Report

NDE Vendor: Team Industrial Services Inc. Target Feature: A017 - A019

Date: Wednesday, December 10, 2014 Girth Weld: PO12

		Equ	uipment					
ULTRASONICS								
Scan Type	✓ A		☐ Flaw ✓	Thickness ☐ FAST™				
	Instrument			Transducer	Ty _I Single	pe Dual	Frequency (MHz)	Serial #
Manufacturer	Olympus Epoch 600			0°	V		15	916373
Serial #	130593012							v
Calibration Date	5-Jan-14							
Range	12 22							
Transfer Value	×.							v
Cal Block	Step Wedge	S/N	272113					
Cal Block	33 33	S/N)4) <u>*</u>					
Cal Block	§7 <u></u>	S/N	9-					
Couplant	Sonoglide FE			Other:				
MAGNETIC PART	ICLE		-1	out.				
	ICLE		T.					
	00.000		_ т	уре Р2	S/N	387	Calibration Date	1-Oct-14
MPI Equipment Manufactu	00.000		-		35	387 481		A commence
MPI Equipment Manufactu Manufactu	rer Parker		T	уре Р2	S/N	- V	Calibration Date	4-Sep-14
MPI Equipment Manufactu Manufactu	rer Parker rer Magnaflux rer		ר _ די _	/pe P2 /pe Y1	S/N S/N	481	Calibration Date	4-Sep-14
MPI Equipment Manufactu Manufactu Manufactu	rer Parker rer Magnaflux rer			/pe P2 /pe Y1	S/N S/N S/N	481	Calibration Date Calibration Date Calibration Date	4-Sep-14
MPI Equipment Manufactu Manufactu Manufactu Manufactu	rer Parker rer Magnaflux rer rer		T1 T2 T2 T2 T2 T2 T2 T2	/pe <u>P2</u> /pe <u>Y1</u> /pe	S/N S/N S/N S/N	481	Calibration Date Calibration Date Calibration Date Calibration Date	4-Sep-14
MPI Equipment Manufactu Manufactu Manufactu Manufactu Manufactu Manufactu	rer Parker rer Magnaflux rer rer	27	_ T3 _ T3 _ T3 _ T3	/pe P2 /pe Y1 /pe /pe	S/N S/N S/N S/N	481	Calibration Date Calibration Date Calibration Date Calibration Date Calibration Date	4-Sep-14
Manufactu Manufactu Manufactu Manufactu	rer Parker rer Magnaflux rer rer rer rer	27	_ T3 _ T3 _ T3 _ T3	rpe P2 rpe Y1 rpe rpe rpe	S/N S/N S/N S/N	481	Calibration Date Calibration Date Calibration Date Calibration Date Calibration Date	4-Sep-14
MPI Equipment Manufactu Manufactu Manufactu Manufactu Manufactu Manufactu Manufactu	rer Parker rer Magnaflux rer rer rer rer	AC or	_ T3 _ T3 _ T3 _ T3	/pe P2 /pe Y1 /pe //pe //pe //pe //pe //pe	S/N S/N S/N S/N	481	Calibration Date Calibration Date Calibration Date Calibration Date Calibration Date Calibration Date	4-Sep-14

DO2297 Enbridge NPS 36 Site #2 Final Report

9. SITE PHOTOGRAPHS

Site 3 - Kipling to Oshawa pipeline



Downstream View

Start of NDE



EB-2022-0003 Exhibit I.PP.6 Attachment 3 Page 10 of 29 DO2297 Enbridge NPS 36 Site #2 Final Report

Filed: 2022-05-26

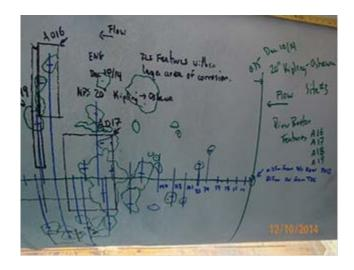
End of NDE



ILI feature cluster



River bottom information – Feature A016-17-18-19




Industrial Services

TISI Canada, Inc.

EB-2022-0003 Exhibit I.PP.6 Attachment 3 Page 11 of 29 DO2297 Enbridge NPS 36 Site #2 Final Report

Filed: 2022-05-26

GW P012



MFG feature 1



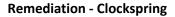
MFG feature 2



Page 12 of 29 DO2297 Enbridge NPS 36 Site #2 Final Report



MFG feature 3









Industrial Services TISI Canada, Inc.

DO2297 Enbridge NPS 36 Site #2 Final Report

Filed: 2022-05-26 EB-2022-0003 Exhibit I.PP.6 Attachment 3 Page 13 of 29

APPENDIX A: MPI Report

TEAM Industrial Services	<u>M.A</u>	GNETIC	PARTIC	CLEE	XAMII	NATIO	ON R	EPO	RT-PC	ORTAB	LE.	ı	Date of	Examination: 2014 /12	/10	
781 Westgate Road	Purchase Order No.: n/a Job No.: 5				:: 50742264 Client Job No.: 71596							110				
Oakville, Ontario L6L 6R7 Tel: (905) 845-9542 Fax: (905) 845-9551	Client Name: Enbridge Gas Distribution Inc.					Client Pr				nt Projec	roject: NPS 20-Kipling to Oshawa Line					
Work Location / Address: 21 Don Roadw	ay-Dig #3															
Code / Specification / CED: Z662-11		Acce	ptance / CE	D: Z662-	11					Procedu	e: CSA	MT-1 Rev.	3	Technique	: AC Con	ntinuous
PART DESCRIPTION:						(Quantity	Inspect	ed: 1	Quan	tity Acce	pted: 1		Quantity Rej	ected: 0	
Part / Assy No.: Item A016,,A017,A018,A019 External Metal Loss	DWG No.: n/a		Material: n/a			Heat No.		n/a		Material Ti	nickne	s: 7.92 mm				
Type of Fabrication:	☐ Vessel	☐ Tank	☐ Weld		Casting	ng Groging			Plate	☐ Other		Surface Acceptable For			Inspection	
INSPECTION N	Magnetizing Equipme	ent: Parker-Mod	el P2-Yoke	s	/N: 387		(Calibrat	ion Date: (Oct.01/14	⊠ AC	□ DC	×	Continuous	☐ Resi	idual
	Spacing Amps:		Darmana	nt Magnet	t Leg Spac	ina	_			Amps:			Ļ			
Testing Medium: Magnaflux WCP-2	Fluores	cent Dry		olour W	-	illy.	X Col	our Co	ntrast	Batch No.:	13KO1K			Expiry Date:	Oct. 20	18
Testing Medium: Magnaflux 7C	The state of the s			olour Bl			X Col	our Co	r Contrast Batch No.: 13G					Expiry Date: n/a		
			Non-fluc	Non-fluorescent ml / 100ml				Aerosol			Part Temperature: 2		□°F	⊠°c		
Demagnetization: n/a	□N	No	o. of Oersted	ls: n/a												
LIGHTING EQUIPMENT:																
BLACK LIGHT EQUIPMENT USED: n/a					WHI	TE LIGHT	EQUIPME	NT USE	D: Spectro	line XDS-100	0					
Black Light Meter S/N: Black Light intensity at time of Inspection:	Cal. Date:		Due Date:		_	-	eter S/N:				Ca	I. Date: Aug	.18/14	Due D	ate: Feb.	18/15
Min. Black Light Intensity to be >1000 µw/cm	2 🗆	at examination s	•			White Light intensity at time of inspection: 350 fc Min. White Light intensity to be ≥100 fc 図 at examination surface										
min. Disen Eight Intellacty to se 21000 pmen.		" from examinat			Min.	White Lig	ht intensi	ty to be	≥100 fc ⊠	er oru	mination " #		otlan a			
		II OIII CXUIIIII UC	ion surres		— <u> </u>	mhiant W	hite Light	In Dark	anad Araa	at 2 fc At Inspe		rom examin	ation s	вигтасе		
INSPECTION RESULTS: Black on wi	nito Magnotio Porti	iala inanastian	was node	emad an	_								40 40	MA Frederical I	Madall a	
												Contract to the second	A 10 10 10 10 10 10 10 10 10 10 10 10 10			
Area inspected was 0.920 meters D/S		.450 meters U/S	S of GW PU	12. The	pipe diam	ieter wa	s inspe	cted ci	rcumtere	ntially (360	degree	s) for SCC	and th	ne exposed g	irth weld	was
inspected both circumferentially and		67 970 99		-												-0
No relevant SCC indications were for	und. (See next pa	ge for further	inspection	results)												-
SIGNATURE AND CERTIFICATION: At data are format																
SIGNATURE AND CERTIFICATION; AT CASE AND TO THE	эа то: уууу лот лаа															
echnician: Jim Francis 9-4		2008/12/21		014/12/31		Assista										
Print Name Signat Certification: Magnetic Particle Level 2	MIN .	Cert Date		Exp. Date Reg. #	11717	Certific	Print:	eman		Signatu	ire		Cert Date Reg	g. #	Exp. Date	
authorized inspector:						Client	Final Ac	ceptano	ie:							
Print Name		Signature		Date						t Name		Signature				Date
11 MT-Port R0 CSA Supervisors Review														Page 1 of 2		



Industrial Services TISI Canada, Inc.

DO2297 Enbridge NPS 36 Site #2 Final Report

Filed: 2022-05-26 EB-2022-0003 Exhibit I.PP.6 Attachment 3 Page 14 of 29

TEAM Industrial Services	MAGNETIC PAR	TICLE EXAMINATION REP	ORT-PORTABLE Date	of Examination: 2014 /12 /10
781 Westgate Road	Purchase Order No.: n/a	Job No.: <u>50742264</u>	Client Job No.: 71596	
Oakville, Ontario L6L 6R7 Tel: (905) 845-9542 Fax: (905) 845-9551	Client Name: Enbridge Gas Distribution I	nc.	Client Project: NPS 20-Kiplin	g to Oshawa Line
Work Location / Address: 21 Don Roadwa	ay-Dig #3			
Code / Specification / CED: Z662-11	Acceptance	/ CED: Z662-11	Procedure: CSA MT-1 Rev.3	Technique: AC Continuous
INSPECTION RESULTS: Damag	e features 1 & 2 (crack-like indicat	ions) were found by Magnetic Particle	Inspection (see Photograph #1 below)	on top section of pipe (U/S of
GW P012). These two areas were	buffed out (see Photograph #2 be	low) with less than 10 % wall loss.		
Damage feature #3 was found D/S	S of GW P012. It was also buffed o	out with less than 10 % wall loss.		

PHOTOGRAPHS:



12/10/2014

SIGNATURE AND CERTIFICATION: All data are formatted to: yyyy /mm /dd

Technician: Jim Francis	1.4-	2008/12/21	2014/12/31	Assistant:			
Print Name Certification: Magnetic Part	Signature ticle Level 2	Cert Date	Exp. Date Reg. # 11717	Print Name Certification:	Signature	Cert Date Reg. #	Exp. Date
Authorized Inspector:				Client Final Acceptance:			Page 14 of 2 9
	Print Name	Signature	Date		Print Name	Signature	Date

#2



Filed: 2022-05-26 EB-2022-0003 Exhibit I.PP.6 Attachment 3 Page 15 of 29

DO2297 Enbridge NPS 36 Site #2 Final Report

APPENDIX B: UT Report

TEAN	Industi	rial Services			ULTE	RASON	IC II	NSP	ECT	TION	REPOR	<u>RT</u>		Date of Examinati 2014 /12	ion: /10
781 West	gate Road		Purcha	Purchase Order No.: n/a Job No.						:: 50742264 Client Job No.: 71596))))y mm	dd
Oakville,	Ontario L6L 6F	R7 ::(905) 845-9551	Client	Name: Enb	ridge Gas Distr	ribution Inc						Client Proje	ect: NPS 20 Kiplin	g to Oshawa Line	<u> </u>
Work Loca	tion / Address	: Dig #3-21 Don I	Roadway	1.0		33							100		
Code / Spe	cification / CE	D: Z662-11			Acc	ceptance / CED): Z662-1	1			Pr	ocedure: CSA	UT-1 Rev.2		
PART D	ESCRIPTIO	ON:	Quantity	/ Inspected:	1			Quant	tity Acce	epted: 1			Quantity Rejec	ted: 0	
	No: Joint P00		Material	: Carbon St	eel Mater	ial Thickness:7	7.92mm	Heat N	No.:	n/a			DWG No.:	n/a	
INSPEC	TION PARA	AMETERS:			l										
Type of F	abrication:	▼ Piping	☐ Ves	ssel	■ Tank	☐ Weld	☐ Ca	sting	☐ Fo	orging	☐ Plate	Other	Surface	Acceptable For Ir	nspection
Ultrasonic E	quipment:							Trans	ducer: P	anametri	cs-V-260-Penci	l Probe			
Make	•	Model	:	S/N		Cal. Date 01/05/14		An	gle	Size	Freq.	S/N	Reference Level dB	Transfer Level dB	Scanning Sensitivity dB
Olympus		Epoch 600		130593012		Due Date 01/05/15		0)	0.125	15 MHz	916373	40 dB		60 dB
Cable Type	⊠ BN	IC 🗵 Micro	dot 🔲	Limo	Other Cab	le Length: 6 ft.	•8								
Presentatio	n: 🔀 A-S	can 🔲 B-Sca	n 🔲	C-Scan											
Reject:	☐ Yes	⊠ No	Dar	nping 🔲	Yes 🔀 N	0	38								
Calibration	Block: Step W	'edge	3	S/N: 272113			Refe	rence R	eflectors	s: Backwa	all	Couplant: S	Sonotech FE	Batch No.: 13K	.067
Inspection I	Method: X	Contact		× Pulse E	cho	☐ Imme	ersion			Reso	onance		Through Trans	mission	
Post Clean:	Method:	n/a				Material: n/a	3				E	Batch No.: n/a			
INSPECTION	N RESULTS	:													
Ultrasoni	thickness	inspection wa	s perfor	med on N	IPS 20-Kipli	ng to Oshav	wa Line	-Dia#	3. Rea	adinas v	were taken o	n each dua	drant of the pi	pe at 0.100 me	eters D/S of from
RGW P0	12 and 0.10	0 meters U/S	of RGW	/ P012.											
Ultrasoni	Remaining	g Wall Readin	as were	taken on	Grind Feat	ures 1, 2 & 3	3.								
GNATURE AN		ON: All date are formatted	to: yyyy imm idd		2001/06/14	201	16/12/31	ì	Assista	nt.					
ertification:	Print Name CGSB UT II	Sign	ature		Cert Date	9.33	p. Date		Certific	P	rint Name	Signat	ure	Cert Date Reg. #	Exp. Date
uthorized In	11.				,,,,,				NAME OF STREET	Final Acc	eptance:			J. 100	
		Print Name			Signature		Date	•				nt Name	Signatur	e	Date
7 UT R2	CSA Superv	risors Review												Page 1 of 2)



Industrial Services

TISI Canada, Inc.

DO2297 Enbridge NPS 36 Site #2 Final Report

Filed: 2022-05-26 EB-2022-0003 Exhibit I.PP.6 Attachment 3 Page 16 of 29

TEAM	Industrial Services TISI Canada Inc.
------	--------------------------------------

ULTRASONIC INSPECTION REPORT

Date of Examination:

781 Westgate Road Oakville, Ontario L6L 6R7 Tel:(905) 845-9542 Fax:(905) 845-9551 Purchase Order No.: n/a

Job No.: 50742264

Client Job No.: 71596

Client Project: NPS 20 Kipling to Oshawa Line

Client Name: Enbridge Gas Distribution Inc Work Location / Address : Dig #3-21 Don Roadway

Code / Specification / CED: Z662-11

Acceptance / CED: Z662-11

Procedure: CSA UT-1 Rev.2

Refer below for further details

INSPECTION RESULTS:

Ultrasonic Thickness Readings(mm)									
Location	Pipe Clock Position								
Location	12	3	6	9					
0.100 m U/S of RGW P012	8.36	8.47	8.42	7.98					
0.100 m D/S of RGW P012	7.50	7.57	8.36	8.18					

Ultrasonic Thickness Readings(mm)	
Grind Feature #1-Remaining Wall	7.30
Grind Feature #2-Remaining Wall	7.35
Grind Feature #3-Remaining Wall	8.39

SKETCH:

SIGNATURE AND CERTIFICATION: All date are formatted to: yyyy imm /dd

Technician: James Pennie 2001/06/14 2016/12/31 Assistant: Print Name Cert Date Exp. Date Print Name Signature Cert Date Exp. Date Signature CGSB UT II Certification: Reg. # 9565 Certification Reg. # Authorized Inspector: Client Final Acceptance: Page **46** of **29** Print Name Signature Date Print Name Signature

007 UT R2 **CSA Supervisors Review** Page 2 of 2

Filed: 2022-05-26 EB-2022-0003 Exhibit I.PP.6 Attachment 3

DO2297 Enbridge NPS 36 Site #2 Final Report

APPENDIX C: Enbridge Forms

Filed: 2020-10-13, EB-2020-0198, Exhibit B, Tab 1, Schedule 1, Attachment 3, Page 18 of 29

ENBRIDGE

Pipeline Integrity Preliminary Field Report

NDE Vendor: Team Industrial Services Inc.
Date: Dec 10th, 2014

Line: NPS 20 Kipling to Oshawa
Target Feature: AO17
Girth Weld: PO12

EB-2022-0003 Exhibit I.PP.6 Attachment 3 Page 18 of 29

Filed: 2022-05-26

Pipe Information

-	PO12	Reference Girth Weld:	NPS 20 Kipling-Oshawa	Line Name:
Lor	NP	Pipe Grade:	1962	Pipe Installation Year:
		<u>_</u> .	NP	Pipe Standard:
	80	High node:	189	Network:
Line	7.700	Actual Pipewall Thickness (mm):	7.920	Nominal Pipewall Thickness (mm):

Target Feature:	AO16, 17, 18, 19
Long Seam Type:	NP
-	
Low node:	77
Line Diameter (mm):	508
-	

Excavation Information

Upstream GW	Exposed Length (m)	Type of Joint Exposure	Longseam Orient.	GPS Latitude (°)	GPS Longitude (°)	GPS Elevation at TDC (m)
P011	1.90	Partial	NA	Not Exposed	Not Exposed	Not Exposed
P012	1.85	Partial	NA	43° 39'17"	79° 20'43"	4

Feature Information

Feature Number	Type of Feature	ILI Feature Number	Reference GW	Feature Start (mm) Relative to GW	Feature End (mm) Relative to GW	Length (mm)	Feature Start (mm) Relative to Circ	Feature End (mm) Relative to Circ	Width (mm)	Max Depth (mm)	Max Depth (%) (of wt for corrosion of diam for dent)	Is Feature On or Near GW or SW	Repair (if grind, state depth)
AO16	EML	AO16	PO12	-183	-157.6	25.4	847	913	66.04	0.95	12	Υ	
AO17	EML	AO17	PO12	-152	-85.96	66.04	721.74	818.26	96.52	2.62	33	Y	
AO18	EML	AO18	PO12	-91	-45.28	45.72	659	705	46	2.14	27	Υ	
AO19	EML	AO19	PO12	-61	-50.84	10.16	777.6	894.4	116.8	0.79	10	Υ	
7.0.0		7.0.0		Ų.	00.0			00 11 1		0.7.0		•	
EML-01	EML	16,17,18 &19	PO12	-350	0	350	659	913	254	Р	Please see river bottom examination sheet		
MFG-01	Cracking	NA	PO12	20	114	94	278	368	90	NA	NA	NO	5.20%
MFG-02	Cracking	NA	PO12	226	390	164	144.5	249.5	105	NA	NA	NO	5.20%
MFG-03	Cracking	NA	PO12	-499	-571	72	538.5 ccw	575.5 ccw	37	NA	NA	NO	2.30%
As	Found Fea	atures are	highligh	ted in Re	ed								
										_		_	

င၀	m	me	nts

UT River Bottom Examination done in areas of metal loss involving Feature AO16,AO17,AO18 and AO19. Information on the distance and remaing wall thickness are attached seperately
Mag particle inspection were performed and three linear indications were found. Measurements are shown above.
CRK-01 and CRK-02 were found on joint PO12 while CRK-03 was on joint PO11. All Features were buffed out with less than 10% wall loss. All Grind features measurement after buffing are shown above.

NDE Information

NDE Vendor:	Team Industrial Services Inc,	Technician 1:	James Pennie
Assessment Start Date:	Dec 10th. 2014	Technician 2:	Jim Francis
Assessment End Date:	Dec 10th. 2014	Technician 3:	

Filed: 2020-10-13, EB-2020-0198, Exhibit B, Tab 1, Schedule 1, Attachment 3, Page 19 of 29

Filed: 2022-05-26 EB-2022-0003

Exhibit I.PP.6 Attachment 3

Line: NPS 20 Kipling to Osh age 19 of 29 **Pipeline Integrity Field Report** 019

Pipe Information

NDE Vendor: Team Industrial Services Inc. Date: December 10th, 2014

Target Feature:	A017-0
Girth Weld:	P012

	Line Name:	NPS 20 Kipling to Osnawa	Reference Girth Weld:	PO12	_ larç	get Feature: AC	<u>)17 </u>
Pipe Insta	allation Year:	1962	Pipe Grade:	NP	Long S	Seam Type: N	IA
Pip	pe Standard:	NP					
	Network:	189	High node:	80	_	Low node: 7	7
	ninal Pipewall ckness (mm):		Actual Pipewall Thickness (mm):	77.000	Line Dia	meter (mm): 508	3.00
ILI Dig Info	<u>ormation</u>						
Тур	e of ILI Tool:	MFL	ILI Inspection Date:	3-Jul-05	_ 1	Tool Vendor: N	P
Reason for	r Excavation:	Validation	•				
Excavation	n Informat	<u>ion</u>					
Upstream	Exposed		Longseam Orient. (°) (at	GPS	GPS	GPS Elevation	1
GW*	Length (m)	Type of Joint Exposure	GW if spiral)	Latitude (°)	Longitude (°)	at TDC (m)	
P011	1.90	Partial	NA NA	Not Exposed	Not Exposed	Not Exposed	
P011	1.85	Partial	NA NA	43° 39'17"	79° 20'43"	4	
1 012	1.00	i alliai	IVA	40 00 11	13 2043	7	
*Must be filler	d in for all nar	l rtial and fully exposed joi	nts				ı
	a ioi un pai	and rully expeded joi					
NDE Infori	mation						
	au.on						
NDE Performe	ed.						
	cu.	Yes	No		Yes	No	
Vieual	I Inspection o	f Pine Rody:	<u> </u>	Other	. 103	<u> </u>	
	nspection of	· · · —	H	Other	: H	Н	
	spection of L		 	Other	: H	Н	
	etic Particle o	· —	Ĥ	Other		H	
_	ic Particle of		H	Other		H	
•			1	Other			
_	c Particle of L eneral photogr	· [7]	Ĥ	Please document addition	onal NDE performed inclu	udina: coatina	
	ures measure				soil sampling, additional		
	ll features ph				n equivalency, shear wav		
A	iii ieatures pri	otograpneu.			ray scanning, automated	ultrasonic scanning,	
				laser scanning, radiogra	арпу.		
,	NDE Vendor:		Team Industrial Service	res Inc		Technician 1:	Jim Franccis
				ues mu.			
	nt Start Date:		12/8/2014 12/10/2014				
Assessme	ent End Date:		12/10/2014			Technician 3:	_
Other Info	rmation						
Other into	mation						
						A1/A	
Me	ethod of MPI:	Color Contrast - Water	er Based		at U/S 90° (DC mV, CSE):	N/A	AC Potential (VAC): NA
					U/S 270° (DC mV, CSE):		oil Resistivity (ohm-cm): 957.5
Pipe Tempe		2	•		at D/S 90° (DC mV, CSE):	-1360	
GPS I	Make/Model:	Garmin Etrex 20		Cathodic Potential at	D/S 270° (DC mV, CSE):	-1290	

Filed: 2022-05-26 EB-2022-0003 Exhibit I.PP.6 Attachment 3 Page 20 of 29

	n thicknesses e 3
	Remaining
Distance mm	Wall mm
0	8.91
10	8.97
25	9.00
38	8.97
54	8.98
70	8.55
83	7.70
101	8.52
118	8.35
128	7.76
140	6.36
155	6.83
165	4.23
173	6.00
180	4.65
190	4.63
200	4.80
205	3.15
210	5.67
224	5.97
240	5.00
250	7.05
260	7.04
270	6.42
280	6.36
292	5.45
300	7.70
320	7.85
335	7.88
345	7.93

Note: Features A016 through 19 have been measured as a cluster.

Filed: 2022-05-26 EB-2022-0003 Exhibit I.PP.6 Attachment 3 Page 21 of 29



Pipeline Integrity Field Report

NDE Vendor: Team Industrial Services Inc.

Date: Wednesday, December 10, 2014

Line: NPS 20 Kipling to Oshawa

Target Feature: A017-019 Girth Weld: P012

Remarks

	Sandblasted pipe surface inspected by MPI: Y All exposed welds inspected by UT: N
General Site Comments	NA NA
Soil and Environmental Comments (ie. odor, staining, contamination)	The investigation site was contaminated from the coal tar coating - an odor was associated with the contamination.
Sampling & Analysis Comments	A soil sample was not collected.
Coating Comments	Coating is in good condition - no disbondment. The pipe was sandblasted prior to our arrival, hence a corrosion assessment could not be performed.
Corrosion Deposits Comments	NA NA
Corrosion Comments	The lowest wall thickness recorded was 3.15mm NOTE*** Features 16, 17, 18, and 19 were measured as a cluster - See "River Bottom Thickness" page for grind measurements.
Linear Indication Comments	NA NA
Circumferential Linear Comments	NA NA
Other Defects Comments	depth of indications not available before grind -
Stress Corrosion Cracking Comments	NA NA
Dent Comments	NA NA
Grind Feature Comments	NA NA
Sleeve Information Comments	NA NA
Other Comments	A moldable clockspring was used for remediation.

Filed: 2020-10-13, EB-2020-0198, Exhibit B, Tab 1, Schedule 1, Attachment 3, Page 22 of 29

Filed: 2022-05-26 EB-2022-0003 Exhibit I.PP.6

ULTRASONICS

Pipeline Integrity Field Report

NDE Vendor: Team Industrial Services Inc.

Date: Wednesday, December 10, 2014

Line: NPS 20 Kipling to Osha Attachment 3

Page 22 of 29

Target Feature: A017 - A019

Girth Weld: PO12

$\mathbf{E}\mathbf{q}$	uip	m	<u>ent</u>

Scan Type	✓ A	В	Flaw	✓ Thickness ☐ FAST™	A			
	Instrument	t		Transducer	Single	/pe Dual	Frequency (MHz)	Serial #
Manufacturer	Olympus Epoch 600			0°	✓		15	916373
Serial #	130593012							
Calibration Date	5-Jan-14							
Range								
Transfer Value								
Cal Block	Step Wedge	S/N	272113					
Cal Block		S/N						
Cal Block		S/N						
Couplant	Sonoglide FE	_	_	Other:				
MPI Equipment Manufactu	rer Parker		-	Type P2	S/N	I 387	Calibration Date	1-Oct-14
	rer Magnaflux					1 <u>367</u> I 481		
	rer			Туре <u>Ү1</u> Туре		l		
	rer			Туре		· I		
	rer			Туре		· I		
	rer			Туре		 		
Magnetizing Metho		✓ AC or			esidual	✓	Yoke Coil	
Technician		Jim Francis		Cia	un atura		117	
		Name		Sig	nature	ı	ASNT N	
Technician	J	ames Pennie Name	1	Sig	ınature		956 ASNT N	

Filed: 2022-05-26 EB-2022-0003 Exhibit I.PP.6 Attachment 3 Page 23 of 29

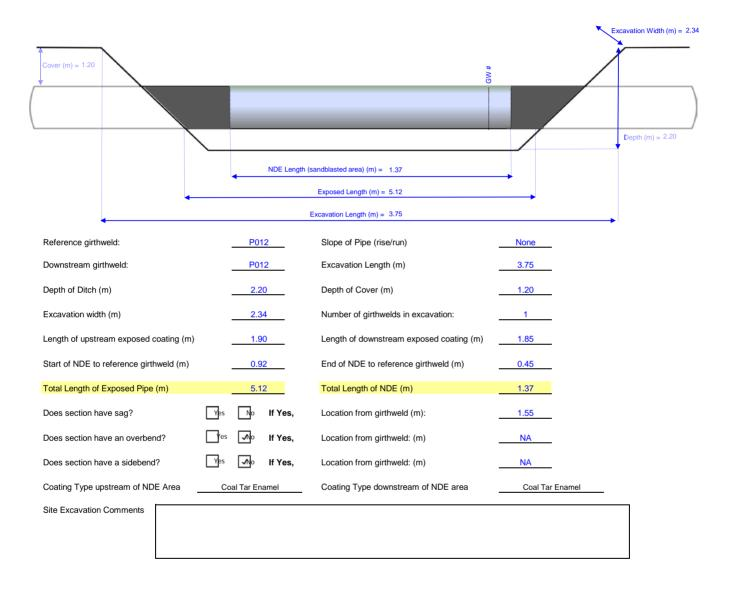
Pipeline Integrity Field Report

NDE Vendor: Team Industrial Services Inc.

Date: December 10, 2014

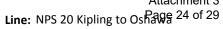
Site Information

Direction of Flow



Filed: 2022-05-26 EB-2022-0003 Exhibit I.PP.6

Attachment 3



Target Feature: A017-019

Girth Weld: P012



Pipeline Integrity Field Report

NDE Vendor: Team Industrial Services Inc.

Date: December 10th, 2014

Soil and Landscape Information

and Use	Other	
Slope Position	Level	
Гороgraphy	Level	
/egetation	Grasses	
Soil Resistivity	957.5	
Parent Material	Lacustrine	
Soil Texture	Sandy Loam	
Coarse Fragments	Estimated % By Volume:	None
	Boulders (> 600mm)	Small Stones (25mm<= X<100mm)
	Large Stones (100mm<= X<600r	nm) Gravel (<25mm)
Drainage	Imperfect	
Gleying	Slightly Gleyed (Patches of	Light Greyish Brown)
Mottling	Abundance	Common
	Size	Fine
	Contrast	Faint
isible Salts/	Surface Salt Crusts (White and Po	wdery)
Check All That Apply)	White/Grey Salts at Pipe Depth TI	nat Don't React With Acid
	Gypsum (Clear to Brown) Salt Cry	stals At Pipe Depth-Don't React With Acid
	Other (Explain in Comments)	
Soil and Environment	al	
Comments (ie. odor, staining, contaminatio)n)	
nanning, containmatic	,,,,,,,,,,,,,,,,,,,,,,,,,,,,,,,,,,,,,,	

EB-2022-0003 Exhibit I.PP.6 Attachment 3 Page 25 of 29

Filed: 2022-05-26



Pipeline Integrity Field Report

 $\label{eq:NDEVendor: Team Industrial Services Inc.} \textbf{NDE Vendor: } \textbf{Team Industrial Services Inc.}$

Date: December 10th, 2014

Line: NPS 20 Kipling to Oshawa Pa

Target Feature: A017-019
Girth Weld: P012

Pipe Coating Type:	Coal Tar Enamel	Coating Conditi	ion Girth Weld Coating Type: Coal Tar Ena	mel	Repair Coating Type:
Coating Comments (description)	Coating is in good cond	ition - no disbondment. The pip	e was sandblasted prior to our arrival,	hence a corrosio	n assessment could not be performed.
Corrosion Present	✓ Yes	Corrosion Depos		Samples Collected	
Colour	Texture	Carbonate Reaction (10% HCI Reaction)		Sample Number	Associated Feature / Location
Brown Black Green Olive/ Beige	Pasty Scaly Powdery	Bubbles Strongly Bubbles Weakly Does not Bubble Rotten Egg Smell Turns Yellowish Turns Clear			
Corrosion Product Comments					



Pipeline Integrity Field Report

NDE Vendor: Team Industrial Services Inc.

Date: December 10th, 2014

Filed: 2022-05-26 EB-2022-0003 Exhibit I.PP.6 Attachment 3

Page 26 of 29 Line: NPS 20 Kipling to 0sh Target Feature: A017-019

Girth Weld: P012

Sampling and Analysis

<u>SOIL</u> WATER

Sample No.	Location	рН	Salinity	Conductivity	ORP (mV, Platinum Electrode)	10% HCI Reaction

Sample No.	Location	рН	Salinity	Conductivity
1				
2				
3				
4				
5				
6				
7				
8				
9				
10				

Sampling and Analysis Comments

A soil sample wa	as not collected	l.		

EB-2022-0003 Exhibit I.PP.6



Pipeline Integrity Field Report

NDE Vendor: Team Industrial Services Inc.

Date: December 10th, 2014

Attachment 3 Page 27 of 29

Filed: 2022-05-26

Line: NPS 20 Kipling to Oshawa Target Feature: A016-19

Girth Weld: P012

Corrosion Assessment

RSTREM	IG Complete	ed by			Assessment Method																	
Corrosion Feature Number	ILI Feature Number	Reference GW	Type of Corrosion ID/OD	Relative to Girth Weld Start of Cluster (m)	Relative to Girth Weld End of Cluster (m)	Total Length of Cluster (mm)	Circ Start of Cluster (mm)	Circ End of Cluster (mm)	Circ Width of Cluster (mm)	Degrees From	Degrees To	Wall thickness (mm)	Max Depth based on AWT (mm)	Max Depth (%)	Actual Wall Thickness next to Ind (mm)	KAPA Required	RSTRENG Results (RPR) (Case 1: Effective Area)	RSTRENG Results (RPR) (Case 2 0.85 DL)	On or Near SW/GW*	Reason for Repair	Type of repair	Outlier** (Y/N)
COR1	A016-19	P012	External	-0.350	0	350.00	659.00	913.00	254.00	149	206	3.150	4.550	59%	7.700	NA	NA	NA	AGW	Clients Request	Clock spring	N
COR2																						
COR3																						
COR4																						
COR5																						
COR6																						
COR7																						
COR8																						
COR9																						
COR10																						
COR11																						
COR12																						
COR13																						
COR14																						
COR15																						
COR16																						
COR17																						
COR18																						
COR19																						
COR20																						
COR21																						
COR22																						
COR23																						
COR24																						
COR25																						

^{*} BW - In or at both Seamweld and Girthweld, IGW - In Girthweld, AGW - At Girthweld, ISW - In Seamweld, ASW - At Seamweld (From toe of weld to 10 mm, BM - Base Metal (From 10 mm past toe of weld)

Corrosion Comments

The lowest wall thickness recorded was 3.15mm NOTE*** Features 16, 17, 18, and 19 were measured as a cluster - See "River Bottom Thickness" page for grind measurements.



Pipeline Integrity Field Report

NDE Vendor: Team Industrial Services Inc.

Date: December 10th, 2014

Filed: 2022-05-26 EB-2022-0003 Exhibit I.PP.6

Attachment 3
Line: NPS 20 K Page 28 auf 29

Target Feature: A017-019
Girth Weld: P012

Other Features Assessment

NDT Inspe	ector	J	im Francis / James Pennie		_															
Other Indication Feature Number	ILI Feature Number	Reference GW	Type of Indication	Indication Relative Positon*	Indication Radial Position		Axial End of Indication (m)	Axial Length of Indication (mm)	Circ Start of Linear Indication (mm)	Circ End of Linear Indication (mm)	Circ Start Degree Position	Circ End Degree Position	Associated Corrosion Feature # (if any)	Measured Wall Thickness Adjacent to Indication (mm)	Indication Depth (mm)	Indication Depth (%)	Reason for Repair	Type of Repair	NDT Analysis Method Used to Size Feature	Outlier** (Y/N)
OI1	NA	P012	Manufacturing Defect	BM	External	0.02	0.11	94.00	278.00	368.00	63	83	NA	7.700	NA	NA	Clients Request	Removed and Sleeved	UT	N
Ol2	NA	P012	Manufacturing Defect	BM	External	0.23	0.39	164.00	145.00	250.00	33	56	NA	7.700	NA	NA	Clients Request	Removed and Sleeved	UT	N
Ol3	NA	P012	Manufacturing Defect	BM	External	-0.50	-0.57	-72.00	1019.62	1056.62	230	238	NA	7.700	NA	NA	Clients Request	Removed and Sleeved	UT	N
OI4																				
OI5																				
Ol6																				
OI7																				
OI8																				
OI9																				
OI10																				
OI11																				
Ol12																				
OI13																				
OI14																				
OI15																				
OI16																				
OI17																				
OI18																				
OI19																				
Ol20																				
Ol21																				
Ol22																				
Ol23																				
Ol24																				
OI25																				

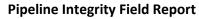
^{*} BW - In or at both Girthweld and Seamweld, IGW - In Girthweld, AGW - At Girthweld, ISW - In Seamweld, ASW - At Seamweld (From toe of weld to 0.5 in, BM - Base Metal (From 10 mm past toe of weld)

Other Defects Comments depth of indications not available before grind -

^{**} If indication is an Outlier, client must be contacted

Filed: 2022-05-26 EB-2022-0003 Exhibit I.PP.6

Attachment 3
Line: NPS 20 Kipling to 0394.29 of 29



NDE Vendor: Team Industrial Services Inc.

Date: Wednesday, December 10, 2014

Target Feature: A017-019
Girth Weld: P012

Grind Assessment

Grind Feature Number	Corresponding Features Within Grind Area	Measured Wall Thickness Before Grinding (mm)	Measured Wall Thickness After Grinding (mm)	Calculated Grind Depth as Compared to NWT (mm)	Percent Wall Loss (%)	Relative to Girth Weld Start of Grind Repair (m)	Relative to Girth Weld End of Grind Repair (m)	Circ Start of Grind Repair (mm)	Circ End of Grind Repair (mm)	Circ Start of Grind Repair (°)	Circ End of Grind Repair (°)	Grind Length (mm)	Grind Width (mm)	KAPA Required (Y/N)	RSTRENG Results (RPR) (Case 2: 0.85 DL)	RSTRENG Results (RPR) (Case 1: Effective Area)	Type of Repair
GR1	MFG-01	7.70	7.300	0.400	5.2%	0.015	0.150	273.00	388.00	61.58	87.52	135.00	115.00	NA	NA	NA	Removed and Recoated
GR2	MFG-02	7.70	7.300	0.400	5.2%	0.225	0.394	150.00	260.00	33.84	58.65	169.00	110.00	NA	NA	NA	Removed and Recoated
GR3	MFG-03	8.59	8.39	>NWT	2.3%	-0.494	-0.575	1017.12	1062.12	229.44	239.59	-81.00	45.00	NA	NA	NA	Removed and Recoated
GR4																	
GR5																	
GR6																	
GR7																	
GR8																	
GR9																	
GR10																	
GR11																	
GR12																	
GR13																	
GR14																	
GR15																	
GR16																	
GR17																	
GR18																	
GR19																	
GR20																	
GR21																	
GR22																	
GR23																	
GR24																	
GR25																	

Grind Area Comments	nents	

Filed: 2022-05-26

EB-2022-0003

TISI Canada, Inc.

TEAM INDUSTRIAL SERVICES PIPELINE INC.

ENBRIDGE GAS DISTRIBUTION INC.

Final Report

Pipeline: NPS 20 Kipling to Oshawa

Site: #1 ILI Feature: A003

Report Date: Dec 15th, 2014

Prepared For:

Greg Knopinski, P.Eng Project Manager, Gas Storage and Transmission System Integrity

> Enbridge Gas Distribution Inc. 500 Consumers Road, 5th Floor, Toronto, ON M2J 1P8

> Greg.knopinski@enbridge.com

Prepared By:

Joel Djordjevic Pipeline Manager – Eastern Canada

> 781 Westgate Road Oakville, ON L6L 6R7

joel.djordjevic@TeamInc.com

WO: 50742262 PO: 10931208

Attachment 4 NPS 20 Kipling to Oshawa Site #1 Final Report

Filed: 2022-05-26

EB-2022-0003 Exhibit I.PP.6

TABLE OF CONTENTS

Tak	ble of Contents	2
1.	Introduction	3
2.	Summary of Results	3
2	2.1 Site Summary	3
3.	Pipeline Details	4
4.	Soil & Landscape information	4
5.	Coating Assessment	5
6.	Site Drawing and Joint details	6
7.	Remediation	7
8.	Equipment	8
9.	Site Photograp	9
Fig	ure 1: Site Location	3
Fig	ure 2: Diagram of the Excavation	6
Tak	ble 1: Site Summary	3
Tak	ble 2: Pipeline Information	4
Tak	ble 3: Site Location	4
Tak	ble 4: Pipeline Information	5
Tak	ble 5: Remediation	7
API	PENDIX A: MPI Report	13
API	PENDIX B: UT Report	15
API	PENDIX C: Soil Report	17
API	PENDIX D: Enbridge Forms	18

Filed: 2022-05-26 EB-2022-0003 Exhibit I.PP.6 Attachment 4 Page 3 of 28

1. **INTRODUCTION**

TISI (Team Industrial Services Inc.) arrived onsite on December 8th, 2014 to perform Assessment of Feature # A003 Site # 1 on the NPS 20 Kipling to Oshawa Pipeline.

2. **SUMMARY OF RESULTS**

Two External Corrosion features, one linear indication and three arc strike were located on the exposed and blasted section of pipe. Feature EML-001 corresponded to ILI feature A003 with a length of 268 mm, width of 353 mm and a maximum depth of 5.1 mm (65%) while as found feature EML-002 is 60 mm long, 227 mm wide and 0.93 mm deep (11.8%). 100% magnetic particle inspection was performed on the entire section of exposed pipe. The MPI detected a small linear indication that had a maximum depth of 0.2 mm. Three arc strike indications were found beside Girth weld P008. A composite sleeve (clock spring) was installed over top of the anomalies that were detected for remediation purposes.

2.1 SITE SUMMARY

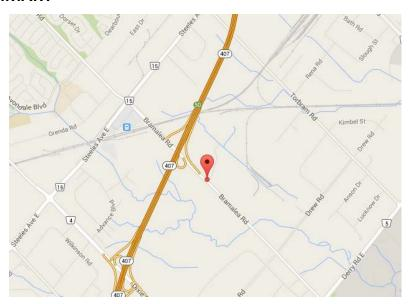


Figure 1: Site Location

Table 1: Site Summary

Type of Excavation:	Validation
Action Item(s):	A003
Date of Excavation:	December 5, 2014
Date of Remediation:	December 17, 2014
Type of Remediation:	Clock Spring
Total Exposed Pipeline Length (m)	3.36
Depth of Excavation (m)	2.1
Depth from the Surface to T.O.P. (m)	1.2
Total Length of Coating Removed (m)	1.92
Total length of Re-Coat (m)	1.92
Total Length of MPI (m)	1.92
Other Inspections/Assessments Performed	Coating/Soil (Resistivity, Redox, pH) /MT, UT
Description of Remediation Activity	Clock Spring and Recoat

Filed: 2022-05-26

EB-2022-0003

TISI Canada, Inc.

3. PIPELINE DETAILS

Table 2: Pipeline Information

Name	NPS 20 Kipling to Oshawa
Length (km)	NP
Diameter (mm)	305
Nominal Wall Thickness (mm)	6.35
Grade	290
SMYS %	NP
Longitudinal Seam Type	NP
MAOP (kPa)	NP
MOP (kPa)	NP
Design Factor	NP
Pipe Manufacturer	NP
Year of Installation	NP
Date of Last Hydro Test	NP
Mainline Coating	Coal Tar
Weld Coating	Shrink Sleeves
Current Product In the Pipeline	Natural Gas
Past Product	Natural Gas

4. SOIL & LANDSCAPE INFORMATION

The ability to perform any detailed soils analysis was limited as the dig was encased with trench boxes. Technicians performed assessment the best they could with limited access to the natural soil.

Table 3: Site Location

Land Use	ROW
Land Owner	NP
Legal Description	NP
Site Position	Level
Topography	Level
Parent Soil	Lacustrine
Soil Texture	Sandy Loam
Soil pH	6.2
Soil Temperature (Celsius)	1
Soil Resistivity (ohms-cm)	957.5
Are Carbonates Present	NA
Field Estimate of CaCO3	NA
Average Pipe to Soil CP (mV)	1930
Soil Redox Potential (ORP) (mV)	240
Drainage	Imperfect
Visible Salts	NA
Gleying	Slightly Gleyed
Mottling Abundance	Common
Mottling Contrast	Faint
Mottling Size	Fine

NPS 20 Kipling to Oshawa Site #1 Final Report Page 5 of 28

Filed: 2022-05-26

EB-2022-0003

Exhibit I.PP.6 Attachment 4

5. COATING ASSESSMENT

Coating was removed and the pipe surface was prepared by blasting with a medium to remove all surface features that would have inhibited NDT inspection prior to TISI technicians arriving onsite. Therefore no coating or pipe surface assessment or observations of the coating condition or the pipe surface condition prior to these actions was possible.

Table 4: Pipeline Information

Mainline Coating Type	Coal Tar
Weld Coating Type	NP
Weld coating Condition	NP
Corrosion Deposits	NP
Dominant Deposit Color	NP
Dominant Deposit Texture	NP
Magnetic Reaction	NP
Carbonate Reaction	NP
Sample Number	NP
Associated Feature?	NP

NPS 20 Kipling to Oshawa Site #1 Final Report

6. SITE DRAWING AND JOINT DETAILS

Date: Dec 8^{th} , 2014

U/S Compressor Station: NA :

Line: NPS 20 Kipling to Oshawa

RGW GPS: 43.65555° North West

Nominal Wall Thickness: 7.9 mm
Pipe Diameter: 508 mm

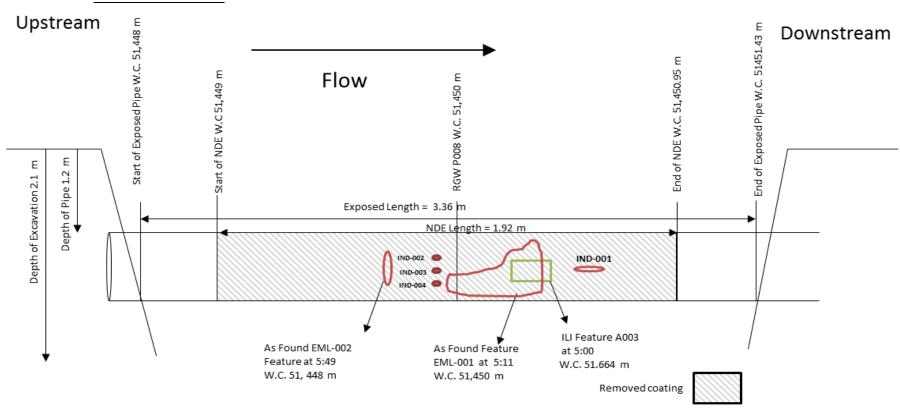


Figure 2: Diagram of the Excavation

Joint ID	ILI Joint Length (m)	ILI Longseam Orientation (0'clock)	ILI Nominal Wall Thickness (mm)	Manufacturer	Grade	Class	GW Type	Measured Wall Thickness (mm)	Exposed Joint Length (m)	Removed Coating and MT Length (m)	L/S Orientation (O'Clock)	Original Coating Type	MPI Performed	Pipe Temp. (°C)
P007	11.857	NP	7.92	NP	NP	NP	FIELD	7.9	1.93	0.97	NA	Coal Tar	YES	1
P008	12.649	NP	7.92	NP	NP	NP	FIELD	7.9	1.43	0.95	NA	Coal Tar	YES	1

NPS 20 Kipling to Oshawa Site #1 Final Report

7. REMEDIATION

At dig site #1 on Enbridge NPS 20" Kipling to Oshawa Pipeline, a composite sleeve was installed on A003 as identified with the ILI tool.

Table 5: Remediation

Pipeline Data Repair Type							Coating		Sleeve Repair Information							
Action Item	ILI Weld/Joint ID	Absolute Distance (m0	Repair/ Remediation Date	Recoat	Type Reinforcing Sleeve) Type A Sleeve	Composite Sleeve	Pipe Replacement	Buffed	Begin recoat ILI Abs. Distance (m)	End Recoat ILI Abs. Distance (m)	Total Recoated Length (m)	Coating Manufacturer	Coating Product Name/#	Begin Sleeve ILI Abs. Distance (m)	End sleeve ILI Abs. Distance (m)	Sleeve Length (m)
A003	P008	51,450	Dec 17, 2014	NA	NO	YES	NO	NP	NP	NP	NP	NP	NP	NP	NP	NP





Photograph 1: Composite Sleeve

TISI Canada, Inc.

NPS 20 Kipling to Oshawa Site #1 Final Report

Filed: 2022-05-26

EB-2022-0003 Exhibit I.PP.6 Attachment 4

EQUIPMENT 8.

É	NB	RI	DG	E
		•••		-

Pipeline Integrity Field Report

NDE Vendor: TEAM Industrial Services Inc. Date: Monday, December 8, 2014

Line: NPS 20 Kipling-Oshawa

Target Feature: A003 Girth Weld: P008

			Εqι	ıipmen	ı <u>t</u>							
<u>ULTRASONICS</u>												
Scan Type	✓ A	В		Flaw	✓ Thic	dkness	FAST™					
	Insti	rument				Trans	sducer	Single	ype Dua	al	Frequency (MHz)	Serial #
Manufacturer	Olympus-Ep	och 600				()°	V	[15 mHz	916376
Serial #	130593112					4	5°		[
Calibration Date	1212412014	ļ				6	0°		[
Range						7	0°		[
Transfer Value									[
Cal Block	1018 Steel-	Thickness	S/N	A11953					[
Cal Block			S/N						[
Cal Block			S/N			FAST M	odel 1		[
Couplant				_		Other:			[<u> </u>		
MAGNETIC PAR	TICLE											
MPI Equipment												_
Manufacture	Parker			_	Туре	Model P	-2	S/I	N <u>387</u>	Cali	bration Dat	te March 26/15
Manufacture	r <u>MagnaFlux</u>			_	Туре	Model Y-	-1	S/I	N <u>481</u>	Cali	bration Dat	te Apr.4/15
Manufacture	r			_	Туре	<u> </u>		S/I	N	Cali	bration Dat	te
Manufacture	r			_	Туре	<u> </u>		S/I	N	Cali	bration Dat	te
Manufacture	r			_	Туре	<u> </u>		S/I	N	Cali	bration Dat	te
Manufacture	r			_	Туре)		S/I	N	Cali	bration Dat	te
Magnetizing Meth	od	✓ AC	or [□DC ☑	Continu	ous (or □ Residua	al		✓ Yoke	☐ Coil	
Technician		Jim Fr					Signa	iture				1717 3 Number
Technician		Nar					Signa					Number

Exhibit I.PP.6 Attachment 4 Page 9 of 28

Filed: 2022-05-26

EB-2022-0003

9. SITE PHOTOGRAP

U/S View



Site Overview







Filed: 2022-05-26 EB-2022-0003 Exhibit I.PP.6 Attachment 4

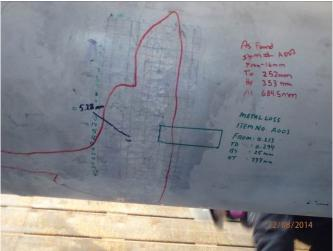
NPS 20 Kipling to Oshawa Site #1 Final Report

ILI A003

ILI & As Found

ILI & As Found









Filed: 2022-05-26 EB-2022-0003 Exhibit I.PP.6 Attachment 4

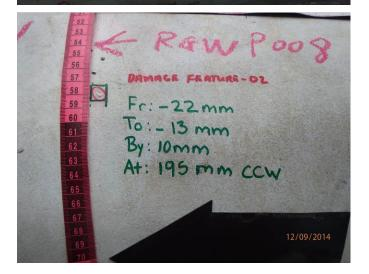




Damage Grind Feature-01

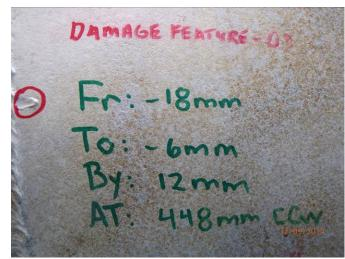


Damage Feature-02



Filed: 2022-05-26 EB-2022-0003 Exhibit I.PP.6

Damage Feature -03



Upstream Coating Conditions



Clock Spring- Remediation





Filed: 2020-10-13, EB-2020-0198, Exhibit B, Tab 1, Schedule 1, Attachment 4, Page 13 of 28 Industrial Services

TISI Canada, Inc.

NPS 20 Kipling to Oshawa Site #1 Final Report

Filed: 2022-05-26 EB-2022-0003 Exhibit I.PP.6 Attachment 4 Page 13 of 28

APPENDIX A: MPI Report

TEAM Indu	ustrial Services		MA	GNET	IC PART	ICL	Ε.	EXAMI	ITAN	ON R	<u>EF</u>	ORT-PO	ORT	ABI	LE.	ı	Date of	f Examination: 2014 /12	/08	
781 Westgate Road		Purch	ase Order No.	: 1092120	8			Job No.: 5	0742262					Clier	nt Job No	o.: 71594				
Oakville, Ontario L6L Tel: (905) 845-9542 Fa		Client	Name: Enbri	dge Gas I	Distribution In	c.								Clier	nt Projec	t: NPS 20-K	ipling	to Oshawa Lin	e	
Work Location / Addre	ess: 21 Don Roadw	ay-Dig #	#1																	
Code / Specification / (CED: Z662-11				Acceptance /	CED:	Z66	62-11					Pro	cedure	: CSA	MT-1 Rev.	3	Technique	: AC Con	tinuous
PART DESCRIP	TION:									Quantity	Insp	pected: 1	T	Quanti	ity Accep	ted: 1		Quantity Rej	ected: 0	
Part / Assy No.: Item A	1003-External Metal L	oss	DWG No.:	n/a		M	ate	erial: n/a				Heat No.:	n/a			Material Ti	nickne	ss: 7.92 mm		
Type of Fabrication:		□ ve	essel	☐ Tank	: □ We	ld	Ī	Casting	- F	orging		☐ Plate		Other		⊠ Surfa	ce Acc	ceptable For In	spection	
INSPECTION PARAMETERS:	N	lagnetiz	ing Equipmen	t: Parker	-Model P2-Yo	ke		S/N: 387			Calil	bration Date:	Oct.01	/14	X AC	□ DC	X] Continuous	Resi	dual
Yoke Leg Spacing: 6	inch Prod	Spacing	g Amps:		Perm	anent I	Mag	gnet Leg Spac	ing:				Am	ps:						
Testing Medium: Mag	naflux WCP-2		Fluoresco	ent 🗆	Dry Powder	Colo	ur	White		⊠Co	lour	Contrast	Batc	h No.:	13KO1K			Expiry Date;	Oct. 20	18
Testing Medium: Magnaflux 7C									Expiry Date:	ate: <u>n/a</u>										
Bath Concentration:	2.0	Fluc	orescent mi/	100ml		× N	on-	fluorescent n	I / 100m	ıl		☐ Aerosol				Part Temp	erature	e: 1 C	□°F	⊠°C
Demagnetization: n/a	ΠY		□N		No. of Oers	teds:	n	la												
LIGHTING EQUI	PMENT:																			
BLACK LIGHT EQUIPME	ENT USED: n/a							WHI	TE LIGHT	EQUIPM	ENT	USED: Spectro	line XD	S-1000						
Black Light Meter S/N:			Cal. Date:		Due Dat			Whi	te Light #	leter S/N:	188	2858			Ca	. Date: Aug	18/14	Due D	ate: Feb.	18/15
Black Light intensity at Min. Black Light intensit	·				µw /	:m²	-					of Inspection:	_						fc	
min Didok Eight Interior	, to be <u>></u> 1000 pm/cm	□ at			nination surfa	CB	_	Min.	White LI	ght intens	sity to	be ≥100 fc ⊠			nination	surface om examin	otion			
					initiation out to	-		<u> </u>	mbient V	White Ligh	nt In D	Darkened Area		at t inspe			auon	suriace		
INSPECTION RESU	LTS: Black on wi	nite Ma	gnetic Partic	le inspe	ction was pe	rforme	ed										etal L	oss. Area ins	spected	
was 0.972 meters D													77.0							both
circumferentially a	nd axially.																			
No relevant SCC in	dications were fo	und.																		
SIGNATURE AND CERTIFIC	NATION:																			
SIGNATURE AND CERTIFIC	ATION: All dates are to make	ad to: yyyy m	nm ICG																	
Technician: Jim Francis	1.4.	-		2008/12/2	1	2014/			Assist											
Print Name Certification: Magnetic P	article Level 2	ure		Cert Date		Exp. I		. # 11717	Certif	Prin leation:	t Name	8		Signatur	6	ĺ	Cert Date Re	g. #	Exp. Date	
Authorized Inspector:									Client	Final Ac	cept	lance:								
	Print Name			Signature			D	ate					t Name			Signature				Date



Filed: 2020-10-13, EB-2020-0198, Exhibit B, Tab 1, Schedule 1, Attachment 4, Page 14 of 28 Industrial Services

Filed: 2022-05-26 EB-2022-0003 Exhibit I.PP.6 Attachment 4 Page 14 of 28

NPS 20 Kipling to Oshawa Site #1 Final Report

TEAM Industrial Services	MAGNETIC PAR	RTICLE EXAMINATION REPO	DRT-PORTABLE Date	of Examination: 2014 /12 /08
781 Westgate Road	Purchase Order No.: 10921208	Job No.: <u>50742262</u>	Client Job No.: 71594	2011 772 700
Oakville, Ontario L6L 6R7 Tel: (905) 845-9542 Fax: (905) 845-9551	Client Name: Enbridge Gas Distribution	Inc.	Client Project: NPS 20-Kiplin	ng to Oshawa Line
Work Location / Address: 21 Don Roadw	ay-Dig #1			
Code / Specification / CED: Z662-11	Acceptance	e / CED: Z662-11	Procedure: CSA MT-1 Rev.3	Technique: AC Continuous
INSPECTION RESULTS:				
PHOTOGRAPHS:				
MATA HELDE				



TISI Canada, Inc.



SIGNATURE AND CERTIFICATION: All data are formatived to: yyyy /mm /dd

Technician: Jim Francis	2008/12/21	2014/12/31	Assistant:			
Print Name Signature	Cert Date	Exp. Date	Print Name	Signature	Cert Date	Exp. Date
Certification: Magnetic Particle Level 2		Reg. # 11717	Certification:	-ATV 1 1	Reg. #	
Authorized inspector:			Client Final Acceptance:			
Brint Name	Clanatura	Data		Out Manage	@1t	



Filed: 2020-10-13, EB-2020-0198, Exhibit B, Tab 1, Schedule 1, Attachment 4, Page 15 of 28 Industrial Services

TISI Canada, Inc.

NPS 20 Kipling to Oshawa Site #1 Final Report

Filed: 2022-05-26 EB-2022-0003 Exhibit I.PP.6 Attachment 4 Page 15 of 28

APPENDIX B: UT Report

TEAI	Industr TISI Canada	rial Services			ULT	RASON	IIC I	NSPE	CTION	REPO	DRT		Date of Examina 2014 /12	tion: _/08
	tgate Road		Purcha	ase Order N	o.: 10921203			lob No.: <u>50</u>	742262	VIA	Client Job	No.: 71596	уууу тт	dd
	Ontario L6L 6F 845-9542 Fax	R7 :(905) 845-9551	Client I	Name: Enb	ridge Gas Dis	stribution Inc					Client Proj	ect: NPS 20 Kiplir	ng to Oshawa Line	<u> </u>
Work Loca	ation / Address	: Dig #1-21 Don	Roadway								•			
Code / Spe	ecification / CE	D: Z662-11			A	cceptance / CEI	D: Z662-	11			Procedure: CSA	UT-1 Rev.2		
PART D	ESCRIPTIO	N:	Quantity	Inspected:	1			Quantity	Accepted: 1			Quantity Reject	cted: 0	
Part / Assy	No: Target Fea	ture: A003	Material:	Carbon Sto	eel Mate	erial Thickness:	7.92mm	Heat No.:	n/a			DWG No.:	n/a	
INSPEC	TION PARA	METERS:							-					
Type of F	abrication:		☐ Ves	sel	☐ Tank	☐ Weld	☐ Ca	sting [Forging	☐ Plate	☐ Other		e Acceptable For I	nspection
Ultrasonic I	Equipment:							Transduc	er: Panametri	cs.V.260.Pen	ncil Probe	•	**************************************	
Make		Model	s	S/N		Cal. Date 12/24/13		Angle	Size	Freq.	S/N	Reference Level dB	Transfer Level dB	Scanning Sensitivity dB
Olympus		Epoch 600	1	30593112		Due Date 12/24/14		0	0.125	15 MHz	916373	40 dB		60 dB
Cable Type	X BN	C 🗵 Micro	dot 🔲	Limo 🔲	Other Ca	ble Length: 6 ft.								
Presentatio	n: X A-S	can 🔲 B-Sca	1 🗆	C-Scan										
Reject:	☐ Yes	⊠ No	Dam	iping 🔲	Yes ⊠ I	No								
Calibration	Block: Step We	edge	S	/N: 272113			Refe	rence Reflec	ctors: Backwa	ıll	Couplant: S	ionotech FE	Batch No.: 13k	(067
Inspection I	Method: 🗵	Contact	×	Pulse Ec	ho	☐ Imme	rsion		Reso	nance		Through Trans	mission	
Post Clean:	Method: n	ı/a				Material: n/a					Batch No.: n/a			
INSPECTIO	ON RESULTS:													
Ultrasonio	c wall thinnin	ng assessmer	nt was pe	erformed	on NPS 20)-Kiplina to O	shawa	Line-Dia	#1-item # /	A003. Rea	adinas were ta	aken in each b	ox(1cm x 1cm) of a grid drawn
over Item	# A003.												*	
Refer bel	ow for furthe	er details.												
GNATURE AN		N; All date are formatted t	o: yyyy /mm /dd		2012/05/30	2043	7/12/31		istant:					
rtification:	Print Name	Signa	ture		Cert Date	Ехр	. Date		Pr	int Name	Signatu	ıre	Cert Date	Exp. Date
thorized Ins				***	Ke	g. # 12518	****		tification				Reg.#	
MINITEGE IIIS		int Name		Si	gnature	[Date	Clie	nt Final Acce		rint Name	Signature)	Date
UT R2	CSA Supervis	sors Review										interming appearable A Orthodolog Sh	Page 1 of 2	



Filed: 2020-10-13, EB-2020-0198, Exhibit B, Tab 1, Schedule 1, Attachment 4, Page 16 of 28 **Industrial Services**

TISI Canada, Inc.

NPS 20 Kipling to Oshawa Site #1 Final Report

Filed: 2022-05-26 EB-2022-0003 Exhibit I.PP.6 Attachment 4 Page 16 of 28

ULTRASONIC INSPECTION REPORT

Date of Examination: 2014 /12 /10

781 Westgate Road Oakville, Ontario L6L 6R7 Tel:(905) 845-9542 Fax:(905) 845-9551 Purchase Order No.: n/a

Job No.: 50742264

Client Job No.: 71596

Client Name: Enbridge Gas Distribution Inc

Client Project: NPS 20 Kipling to Oshawa Line

Work Location / Addr

Industrial Services_{ess} : Dig #3-21 Don Roadway

Code / Specification / CED: Z662-11

Acceptance / CED: Z662-11

Procedure: CSA UT-1 Rev.2

INSPECTION RESULTS: Wall Thinning Assessment Lowest grid value D-16(in red)

	A	В	C	D	E	F	G	Н	I	I	K	L
1	8.29	8.23	8.23	8.26	8.20	8.29	8.52	7.38	8.26	8.23	8.23	8.30
2	8.32	8.26	8.26	8.29	8.20	8.26	7.30	7.78	7.68	8.20	8.38	8.05
3	8.29	8.32	8.29	8.32	8.35	6.10	5.77	6.00	8.26	8.26	8.38	8.38
4	8.32	8.26	8.29	7.32	7.67	4.80	4.90	4.87	5.00	8.26	8.38	8.30
5	8.29	8.29	8.29	8.32	8.32	6.10	4.12	4.94	6.25	8.38	8.30	8.30
6	8.26	8.32	8.29	8.29	8.29	5.80	4.57	5.69	6.30	8.35	8.38	8.38
7	8.26	8.39	8.32	8.32	8.35	6.11	3.65	4.20	8.32	8.38	8.38	8.29
8	8.23	8.35	8.38	8.32	8.35	4.45	4.60	7.80	8.38	8.38	8.58	8.38
9	8.32	8.38	8.35	8.38	8.38	4.54	3.79	5.75	7.00	8.38	8.38	8.38
10	8.32	8.38	8.32	7.75	5.55	5.23	4.40	4.49	6.10	8.38	8.41	8.38
11	8.35	8.41	7.90	7.90	7.11	6.40	5.10	5.95	7.35	8.45	8.40	8.40
12	8.32	8.11	6.86	6.32	6.73	5.50	6.35	6.13	7.88	8.45	8.48	8.48
13	8.35	8.30	6.74	7.20	6.05	4.10	5.50	7.41	7.41	8.48	8.48	8.48
14	8.37	8.40	6.69	6.90	7.10	5.05	4.65	5.27	6.40	8.49	8.49	8.49
15	8.43	8.04	7.00	4.66	4.64	3.30	4.54	3.81	5.48	8.52	8.52	8.49
16	8.46	6.10	4.49	2.81	4.20	3.50	3.48	3.94	5.20	8.49	8.49	8.51
17	8.40	8.49	5.70	3.60	4.11	4.13	3.84	4.18	5.70	8.55	8.61	8.61
18	8.34	8.43	8.34	4.97	4.10	4.30	4.23	3.94	5.55	8.55	8.50	8.52
19	8.30	8.45	8.49	4.40	4.25	3.84	3.87	4.29	4.80	8.55	8.53	8.53
20	8.40	8.49	8.62	8.58	5.12	5.05	5.93	3.70	6.28	8.52	8.55	8.55
21	8.55	8.64	8.64	8.49	8.52	5.85	6.28	4.54	4.61	8.28	8.31	8.57
22	8.46	8.49	8.52	8.28	8.45	5.23	5.17	4.74	6.28	8.40	8.45	8.52
23	8.64	8.49	8.64	8.31	8.10	5.43	4.85	5.18	6.62	8.67	8.67	8.67
24	8.34	8.42	8.48	8.49	8.51	5.75	5.32	6.25	6.56	8.49	8.31	8.55

NPS 20 Kipling to Oshawa Site #1 Final Report

Filed: 2022-05-26 EB-2022-0003 Attachment 4 Page 17 of 28

APPENDIX C: Soil Report

31-DEC-14 06:38 (MT) ALS ENVIRONMENTAL ANALYTICAL REPORT Version

	ALS ENVIRONME	INTAL AN	ALYTICA	L REPUR	C I Versi	ion:	FINAL
	Sample ID Description Sampled Date Sampled Time Client ID	08-DEC-14 15:10	L1559821-2 SOIL 08-DEC-14 11:55 ENBRIDGE NPS 20 KIPLING TO OSHAWA SITE 2				
Grouping	Analyte						
SOIL							
Physical Tests	pH (1:2 soil:water) (pH)	7.82	6.96				
Saturated Paste Extractables	Bicarbonate (as CaCO3) (mg/kg)	25.6	6.5				
	Carbonate (as CaCO3) (mg/kg)	<3.0	<3.0				
	SAR (SAR)	1.38	5.99				
	Calcium (Ca) (mg/kg)	32.8	70.4				
	Chloride (CI) (mg/kg)	20.6	51				
	Conductivity (dS/m)	0.601	1.96				
	Magnesium (Mg) (mg/kg)	5.62	4.86				
	Nitrate (as N) (mg/kg)	<0.50	<9.0				
	Potassium (K) (mg/kg)	<10 DUV	<9.0				
	% Saturation (%)	51.3	47.2				
	Sodium (Na) (mg/kg)	23.3	132				
	Sulfate (SO4) (mg/kg)	89.1	415				
	TGR(sodic) (t/ha)	<0.10	<0.10				
	TGR(brine) (t/ha)	<0.10	<0.10				

TISI Canada, Inc.

NPS 20 Kipling to Oshawa Site #1 Final Report

Filed: 2022-05-26 EB-2022-0003 Exhibit I.PP.6 Attachment 4 Page 18 of 28

APPENDIX D: Enbridge Forms

Filed: 2020-10-13, EB-2020-0198, Exhibit B, Tab 1, Schedule 1, Attachment 4, Page 19 of 28

Filed: 2022-05-26 EB-2022-0003 Exhibit I.PP.6 Attachment 4 Page 19 of 28



Pipeline Integrity Preliminary Field Report

NDE Vendor: TEAM Industrial Services Inc.
Date: Monday, December 8, 2014

Line: NPS 20 Kipling- Oshawa Line
Target Feature: EML - A003
Girth Weld: P008

Line Name:	NPS 20 Kippling-Oshawa	Reference Girth Weld:	P008
Pipe Installation Year:	1962	Pipe Grade:	N/P
Pipe Standard:	N/P	_	
Network:	189	High node:	80
Nominal Pipewall Thickness (mm):	7.920	Actual Pipewall Thickness (mm):	7.900

Target Feature:	A003
Long Seam Type:	N/A
Low node:	77
Line Diameter (mm):	508

Excavation Information

Upstream GW	Exposed Length (m)	Type of Joint Exposure	Longseam Orient.	GPS Latitude (°)	GPS Longitude (°)	GPS Elevation at TDC (m)
P007	1.93	Partial	N/A	Not Exposed	Not Exposed	Not Exposed
P008	1.43	Partial	N/A	43.65555	-79.34581	3

Feature Information

Feature Number	Type of Feature	ILI Feature Number	Reference GW	Feature Start (mm) Relative to GW	Feature End (mm) Relative to GW	Length (mm)	Feature Start (mm) Relative to Circ	Feature End (mm) Relative to Circ	Width (mm)	Max Depth (mm)	Max Depth (%) (of wt for corrosion of diam for dent)	Is Feature On or Near GW or SW	Repair (if grind, state depth)
A003	EML	A003	P008	213	238	25.4	623.99	705.27	81.28	4.04	51	No	
EML-001	EML	A003	P008	-16	252	268	508	861	353	5.1	65	Yes	Clock Spring
EML-002	EML	N/A	P008	-212	-272	60	655ccw	882ccw	227	0.93	11.8	No	Clock Spring
IND-001	Linear Indication	N/A	P008	388	414	26	312	335	23	0.2	2.5	No	Clock Spring
IND-002	Damage - Arc Strike	N/A	P008	-22	-13	9	190ccw	220ccw	10	N/A	N/A	Yes	Clock Spring
IND-003	Damage - Arc Strike	N/A	P008	-18	-6	12	442ccw	454ccw	12	N/A	N/A	Yes	Clock Spring
IND-004	Damage - Arc Strike	N/A	P008	-25	-6	19	543ccw	560ccw	17	N/A	N/A	Yes	Clock Spring
Note: ILI ii	n Yellow, Re	d As Found											
					_	_			_	_		_	

Comments

Magnetic Particle Inspection was performed 360 degrees around all exposed pipe. MPI detected a linear indication that's 26 mm long, 23 mm wide and 0.2 mm deep. The indication was buffed out and UT readings were						
magnote i distribution indicatori mac ponomina del deglico di deno di copoco di pipo. Ili i delicordo di medi strabation di del De Ilini straji. El Ilini mac di la della Ilini deligi. Tra indicatori mac di la della di la della di la della d						
taken in the area, remaining wall thickness is 7.7 mm. UT thickness readings were performed on EML-001 and EML-002, the lowest remaining wall reading is 2.81 mm (Depth 5.1 mm).						
There were three arc strike indications detected next to girthweld P008.						

NDE Information

NDE Vendor:	TEAM Industrial Services Inc.	Technician 1:	Jim Francis
Assessment Start Date:	Monday, December 8, 2014	Technician 2:	James Pennie
Assessment End Date:	Tuesday, December 9, 2014	Technician 3:	Roxanne P. and Kelly K.

Filed: 2020-10-13, EB-2020-0198, Exhibit B, Tab 1, Schedule 1, Attachment 4, Page 20 of 28

EB-2022-0003 Exhibit I.PP.6 Attachment 4 Page 20 of 28

Filed: 2022-05-26



GPS Make/Model: Garmin etrex 20

Pipeline Integrity Field Report

Line: NPS 20 Kipling- Oshawa Line
Target Feature: EML - A003

Girth Weld: P008

TEAM Industrial Services Inc. **Date:** Monday, December 8, 2014

Pipe Intor	<u>mation</u>						
	Line Name:	NPS 20 Kippling-Oshawa	Reference Girth Weld:	P008	Target Feature: A0		003
Pipe Inst	allation Year:	1962	Pipe Grade:	N/P	_ Long S	Seam Type: N	/A
Pi	pe Standard:	N/P	•				
	Network:	189	High node:	80	=	Low node: 7	7
	ninal Pipewall ckness (mm):		Actual Pipewall Thickness (mm):	7.900	Line Dia	meter (mm): 508	3.00
ILI Dig Inf							_
Type of ILI Tool: Other		ILI Inspection Date: N/P		Tool Vendor:		<u>/P</u>	
Reason to	r Excavation:	Corrosion	•				
Excavatio	n Informat	ion					
Upstream GW*	Exposed Length (m)	Type of Joint Exposure	Longseam Orient. (°) (at GW if spiral)	GPS Latitude (°)	GPS Longitude (°)	GPS Elevation at TDC (m)	
P007	1.93	Partial	N/A	Not Exposed	Not Exposed	Not Exposed	
P008	1.43	Partial	N/A	43.65555	-79.34581	3	
NDE Infor NDE Perform Visual Visual II Magneti Magneti Ge All feat	<u>mation</u>	Girth Welds: Jong Seams: If Pipe Body: Girth Welds: Jong Seams: raphs taken: d/inspected:	No.	inspection, pipe-to-soil, hardness testing, carbo	ional NDE performed incl soil sampling, additiona on equivalency, shear wa ray scanning, automated	l sampling/testing, ve ultrasonic (specify	
Assessme	ent End Date:		TEAM Industrial Servi Monday, December 8 Tuesday, December 9	3, 2014		Technician 1: Technician 2: Technician 3:	James Pennie
М	lethod of MPI:	Color Contrast - Wate	er Based	Cathodic Potential at	at U/S 90° (DC mV, CSE): t U/S 270° (DC mV, CSE): at D/S 90° (DC mV, CSE):		AC Potential (VAC): 0.762 V oil Resistivity (ohm-cm): 957.5

Cathodic Potential at D/S 270° (DC mV, CSE): ____1980

Filed: 2022-05-26 EB-2022-0003 Exhibit I.PP.6 Attachment 4 Page 21 of 28



Pipeline Integrity Field Report

NDE Vendor: TEAM Industrial Services Inc.
Date: Monday, December 8, 2014

Line: NPS 20 Kipling- Oshawa Line

Target Feature: EML - A003 Girth Weld: P008

Remarks

!	Sandblasted pipe surface inspected by MPI: Y All exposed welds inspected by UT: Y
General Site Comments	Site is in an old abandoned factory without all back filled soil
Soil and Environmental Comments (ie. odor, staining, contamination)	Soil contamination from the coal tar coating. Masks and protective cloths were worn on site
Sampling & Analysis Comments	One sample was taken at pipe depth
Coating Comments	Coal Tar
Corrosion Deposits Comments	None
Corrosion Comments	None
Linear Indication Comments	One minor linear indication was found and removed.
Circumferential Linear Comments	None
Other Defects Comments	Three Arc Strike indications were found near the girth weld
Stress Corrosion Cracking Comments	None
Dent Comments	None
Grind Feature Comments	None
Sleeve Information Comments	None
Other Comments	

Filed: 2020-10-13, EB-2020-0198, Exhibit B, Tab 1, Schedule 1, Attachment 4, Page 22 of 28

Filed: 2022-05-26 EB-2022-0003 Exhibit I.PP.6 Attachment 4 Page 22 of 28

Line: NPS 20 Kipplin

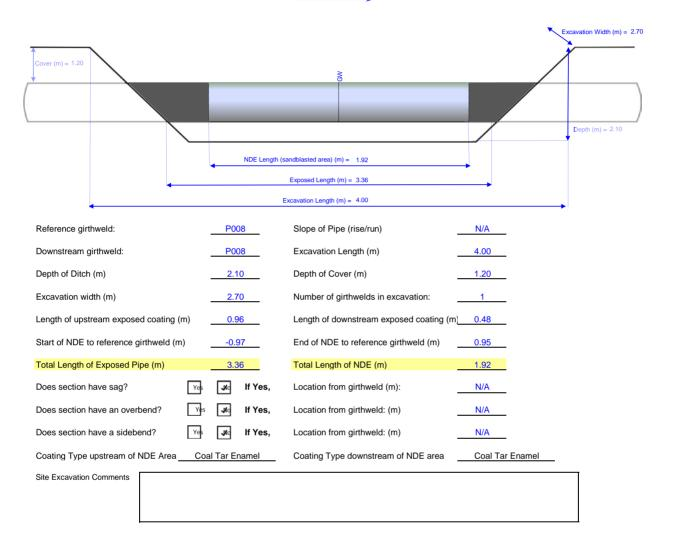
Target Feature: A003 Girth Weld: P008

Pipeline Integrity Field Report

NDE Vendor: TEAM Industrial Services Inc.
Date: Monday, December 8, 2014

Site Information

Direction of Flow



Filed: 2020-10-13, EB-2020-0198, Exhibit B, Tab 1, Schedule 1, Attachment 4, Page 23 of 28

Filed: 2022-05-26 EB-2022-0003 Exhibit I.PP.6 Attachment 4 Page 23 of 28



Pipeline Integrity Field Report

NDE Vendor: TEAM Industrial Services Inc. Target Feature: A003 Date: Monday, December 8, 2014

Girth Weld: P008

Line: NPS 20 Kipling-Oshawa

Equipment

ULTRASONICS Scan Type	✓ Æ [В	Flaw Thic	kness ∏ FAST™				
	Instrum	nent		Transducer	Single	/pe Dual	Frequency	Serial #
Manufacturer	Olympus-Epoc	h 600		0°	Single	Duai	(MHz) 15 mHz	916376
Serial #	130593112	000		45°				0.00.0
Calibration Date	1212412014			60°				
Range				70°				
Transfer Value								
Cal Block	1018 Steel-Thi	ckness S/N A119	953					
Cal Block		S/N						
Cal Block		0.41	F	AST Model 1				
Couplant			(Other:				
MPI Equipment								
Manufacture	r Parker		Type N	/lodel P-2	S/N	387	alibration Date	March 26/15
	r MagnaFlux			/lodel Y-1			alibration Date	
Manufacture	r		-				Calibration Date	
	r		· ·			C	Calibration Date)
	r						Calibration Date	
Manufacture	r		Type_		S/N		Calibration Date	e
Magnetizing Metl	nod	✓ AC or □ DC	✓ Continuo	us Or Res	sidual	√	Yoke Coil	
Technician		Jim Francis Name		Sign	nature			717 Number
Technician	-			_				
		Name		Siar	nature		ASNT	Number

Filed: 2020-10-13, EB-2020-0198, Exhibit B, Tab 1, Schedule 1, Attachment 4, Page 24 of 28

Filed: 2022-05-26 EB-2022-0003 Exhibit I.PP.6 Attachment 4

Line: NPS 20 Kipling- Oshawa Linepage 24 of 28



Pipeline Integrity Field Report

NDE Vendor: TEAM Industrial Services Inc.

Date: Monday, December 8, 2014

Target Feature: EML - A003

Girth Weld: P008

Soil and Landscape Information

Land Use	Other
Slope Position	Level
Topography	Level
Vegetation	Grasses
Soil Resistivity	957.5 ohms.cm
Parent Material	Lacustrine
Soil Texture	Sandy Lome
Coarse Fragments	Estimated % By Volume: None
oodi oo i ragiiionto	Boulders (> 600mm) Small Stones (25mm<= X<100mm)
	Large Stones (100mm<= X<600mm) Gravel (<25mm)
Drainage	Imperfect
Gleying	Slightly Gleyed (Patches of Light Greyish Brown)
Mottling	Abundance Common
	Size Fine
	Contrast Faint
Visible Salts	Surface Salt Crusts (White and Powdery)
(Check All That Apply)	White/Grey Salts at Pipe Depth That Don't React With Acid
	Gypsum (Clear to Brown) Salt Crystals At Pipe Depth-Don't React With Acid
	Other (Explain in Comments)
Soil and Environmenta Comments (ie. odor, staining, contamination	

Filed: 2020-10-13, EB-2020-0198, Exhibit B, Tab 1, Schedule 1, Attachment 4, Page 25 of 28

Filed: 2022-05-26 EB-2022-0003 Exhibit I.PP.6 Attachment 4 Page 25 of 28



Pipeline Integrity Field Report

NDE Vendor: TEAM Industrial Services Inc.

Date: Monday, December 8, 2014

Line: NPS 20 Kip

Target Feature: EML - A00

Girth Weld: P008

Sampling and Analysis

<u>SOIL</u> <u>WATER</u>

Sample No.	Location	pH	Salinity	Conductivity	ORP (mV, Platinum Electrode)	10% HCI Reaction
1	DS wall underneath pipe	6.2	NA	NA	240.0	Moderate

Sample No.	Location	рН	Salinity	Conductivity
1				
2				
3				
4				
5				
6				
7				
8				
9				
10				

Sampling and Analysis Comme	<u>nts</u>		

Filed: 2020-10-13, EB-2020-0198, Exhibit B, Tab 1, Schedule 1, Attachment 4, Page 26 of 28

Filed: 2022-05-26 EB-2022-0003 Exhibit I.PP.6 Attachment 4 Page 26 of 28



Pipeline Integrity Field Report

NDE Vendor: TEAM Industrial Services Inc.

Date: Monday, December 8, 2014

Target Feature: EML - A003

Girth Weld: P008

Line: NPS 20 Kipling- Oshawa Line

Corrosion Assessment

Assessment Method UT **RSTRENG Completed by** On or Near SW/GW* RSTRENG Results (RPR) (Case 2 0.85 RSTRENG Results (RPR) (Case 1: Effective Area) Actual Wall
Thickness next to
Ind (mm)
Max
Depth (%) Wall thickness (mm) Ξ Max KAPA Required Degrees Feature Number Type of repair Outlier** (Y/N) Degrees Relative to Relative to Total Depth Circ Width Type of Circ Start Circ End Girth Weld Girth Weld Length of based Corrosion of Cluster of Cluster of Cluster Reason for Repair Start of End of Cluster on From ID/OD (mm) (mm) (mm) Cluster (m) Cluster (m) (mm) 7 AWT GW (mm) COR1 A003 P008 External -0.016 0.252 268.00 508.00 861.00 353.00 30 50 7.900 5.100 65% 7.900 #N/A #N/A Clock Sprin #N/A Clock Spring COR2 NA P008 External -0.21 0.27 484.00 713.00 940.00 227.00 42 55 7.900 0.930 12% 7.900 #N/A COR3 COR4 COR5 COR6 COR7 COR8 COR9 COR₁₀ COR11 COR12 COR13 COR14 COR15 COR16 COR17 COR18 COR19 COR₂₀ COR21 COR22 COR23 COR24 COR25 BW - In or at both Seamweld and Girthweld, IGW - In Girthweld, AGW - At Girthweld, ISW - In Seamweld, ASW - At Seamweld (From toe of weld to 10 mm, BM - Base Metal (From 10 mm past toe of weld)

Corrosion Comments	
Corresion Comments	

Filed: 2020-10-13, EB-2020-0198, Exhibit B, Tab 1, Schedule 1, Attachment 4, Page 27 of 28

Filed: 2022-05-26 EB-2022-0003 Exhibit I.PP.6 Attachment 4 Page 27 of 28



Pipeline Integrity Field Report

NDE Vendor: TEAM Industrial Services Inc.

Date: Monday, December 8, 2014

Line: NPS 20 Kipling- Oshawa Line

Target Feature: EML - A003 Girth Weld: P008

Linear Indication Assessment

NDT Insp	ector				-																
Linear Indication Feature Number	ILI Feature Number	Reference GW	Type of Indication	Indication Relative Positon*	Indication Radial Position	Axial Start of Indication (m)	Axial End of Indication (m)	Axial Length of Indication (mm)	Circ Start of Linear Indication (mm)	Measured Width of Indication (mm)	Circ Start Degree Position	Associated Corrosion Feature # (if any)	Measured Wall Thickness Adjacent to Indication (mm)	Indication Depth (mm)	Total Depth (Crack + Corr) (mm)	Indication Depth (%)	Total Depth (Crack + Corr) (%)	Reason for Repair	Type of Repair	NDT Analysis Method Used to Size Feature	Outlier** (Y/N)
LI1	NA	P008	Crack	BM	External	0.39	0.41	26.00	312.00	335.0	18	N/A	7.9	0.200	0.200	3%	3%	Client Request	Removed and Sleeved	UT	Υ
LI2																					
LI3																					
LI4																					
LI5																					
LI6																					
LI7																					
LI8																					
LI9																					
LI10																					
LI11																					+
LI12																					+
LI13																					
LI14																					+
LI15 LI16																					+
LI16				-																 	+
LI17				1																	+
LI19				1					-												+
LI20				1					-												+
LI21				1																	+
LI22				1																	+
LI23																					+
LI24																					+
LI25				1																	+

^{*} BW - In or at both Girthweld and Seamweld, IGW - In Girthweld, AGW - At Girthweld, ISW - In Seamweld, ASW - At Seamweld (From toe of weld to 10 mm, BM - Base Metal (From 10 mm past toe of weld)

Linear Indication Comments	
Comments	

^{**} If indication is an Outlier, client must be contacted

Filed: 2020-10-13, EB-2020-0198, Exhibit B, Tab 1, Schedule 1, Attachment 4, Page 28 of 28



Pipeline Integrity Field Report

NDE Vendor: TEAM Industrial Services Inc.

Date: Monday, December 8, 2014

Filed: 2022-05-26 EB-2022-0003 Exhibit I.PP.6

Attachment 4
Line: NPS 20 Kipling- Oshawa | Page 28 of 28

Target Feature: EML - A003 Girth Weld: P008

Other Features Assessment

NDT Inspect	or				-															
Other Indication Feature Number	ILI Feature Number	Reference GW	Type of Indication	Indication Relative Positon*	Indication Radial Position	Axial Start of Indication (m)	Axial End of Indication (m)	Axial Length of Indication (mm)	Circ Start of Linear Indication (mm)	Circ End of Linear Indication (mm)	Circ Start Degree Position		Associated Corrosion Feature # (if any)	Measured Wall Thickness Adjacent to Indication (mm)	Indication Depth (mm)	Indication Depth (%)	Reason for Repair	Type of Repair	NDT Analysis Method Used to Size Feature	Outlier** (Y/N)
OI1		P008	Arc Burn		External	-0.022	-0.013	9.00	1375.00	1405.00	80	82		7.9	na	#VALUE!		Not Removed, But Sleeved		
Ol2		P008	Arc Burn		External	-0.018	-0.006	12.00	1141.00	1153.00	67	67		7.900	na	#VALUE!		Not Removed, But Sleeved		
Ol3		P008	Arc Burn		External	-0.025	-0.006	19.00	1035.00	1052.00	60	61		7.900	na	#VALUE!		Not Removed, But Sleeved		
Ol4																				
OI5																				
Ol6																				
OI7																				
OI8																				
OI9																				
Ol10																				
Ol11																				
Ol12																				<u>L</u>
Ol13																				<u>L</u>
Ol14																				
Ol15																				
Ol16																		,		└
Ol17																		ļ		└
Ol18																		ļ		└
Ol19																				╙
Ol20																				Ļ
Ol21																				<u> </u>
Ol22																				<u> </u>
Ol23																				<u> </u>
Ol24																				<u> </u>
OI25	1	I	1	1	1		1		I	1				l	l		I	1		1

* BW - In or at both Girthweld and Seamweld, IGW	- In Girthweld, AGW - At Girthweld, ISW - In	n Seamweld, ASW - At Seamweld (From toe of weld to 0.5 in, I	M - Base Metal (From 10 mm past toe of weld)

Other Defects Comments			
Comments	i		
	i		

^{**} If indication is an Outlier, client must be contacted

Filed: 2022-05-26 EB-2022-0003 Exhibit I.PP.6 Attachment 5 Page 1 of 34

DO2296 Enbridge NPS 20 Kipling to Oshawa Site #2 Final Report

TEAM INDUSTRIAL SERVICES PIPELINE INC.

ENBRIDGE GAS DISTRIBUTION INC.

Final Report - NPS 20" Kipling to Oshawa Site #2

TISI DMMS #: DO2296

Pipeline: NPS 20 Kipling to Oshawa

Site: #2

ILI Feature: EML A012, A013 Report Date: December 17th, 2014

Prepared For:

Greg Knopinski, P.Eng
Project Manager, Gas Storage and Transmission System Integrity

Enbridge Gas Distribution Inc. 500 Consumers Road, 5th Floor, Toronto, ON M2J 1P8

greg.knopinski@enbridge.com

Prepared By:

Joel Djordjevic
Pipeline Manager – Eastern Canada

781 Westgate Road Oakville, ON L6L 6R7

Joel.djordjevic@TeamInc.com

WO: 50742263 PO: 10921844



Filed: 2022-05-26 EB-2022-0003 Exhibit I.PP.6 Attachment 5 Page 2 of 34

DO2296 Enbridge NPS 20 Kipling to Oshawa Site #2 Final Report

TABLE OF CONTENTS

Tal	ble of Contents		2
1.	Introduction		3
2.	Summary of R	Results	3
	2.1 Site Sumn	nary	3
3.	Pipeline Detai	ils	4
4.	Soil & Landsca	ape information	4
5.	Coating Asses	sment	5
6.	Site Drawing a	and Joint details	6
7.	Remediation		7
8.	Equipment		8
9.	Site Photogra	phs	10
Fig	gure 1: Site Locat	tion	3
_		of the Excavation	
Tal	ble 1: Site Summ	nary	3
		rformation	
Tal	ble 3: Site Locati	ion	4
		nformation	
Tal	ble 5: Remediati	ion	7
ΑP	PPENDIX A: MT R	Report	15
		eport	
ΑP	PENDIX C: Soil A	Analysis	19
AΡ	PPFNDIX D: Fnhri	idge Forms	20

Filed: 2022-05-26 EB-2022-0003 Exhibit I.PP.6 Attachment 5 Page 3 of 34

DO2296 Enbridge NPS 20 Kipling to Oshawa Site #2 Final Report

1. INTRODUCTION

TISI (Team Industrial Services Inc.) arrived onsite on December 8th, 16th and 17th 2014 to perform Assessment of Feature EML A012 and A013, as well as the Manufacturing defects of Site #2 on the NPS 20" Kipling to Oshawa pipeline.

2. SUMMARY OF RESULTS

The predicted measurements for the ILI features differ from the as found features. For feature EML-01, the ILI values were 2 mm longer and 26 mm wider than the as found feature. However the depth of the as found feature is 1.31 mm deeper than the ILI value. The as found feature for EML-02 is 9 mm longer and 13 mm wider than the ILI values, and the ILI is 0.8 mm deeper than the as found feature. Crack-like manufacturing defects were located on the original pipe exposure; due to our findings, more of the pipe was exposed for a total length of 13.704 m. A total of 40 crack-like manufacturing defects were found with magnetic particle inspection. These indications were buffed out and removed completely. After the removal of the indications the areas were inspected with ultrasonic inspection for remaining wall thickness. None of the areas that were buffed exceeded 10% wall loss.

2.1 SITE SUMMARY



Figure 1: Site Location

Table 1: Site Summary

Type of Excavation:	Validation
Action Item(s):	EML A012, A013
Date of Excavation:	December 5, 2014
Date of Remediation:	December 18, 2014
Type of Remediation:	Blast and recoat
Total Exposed Pipeline Length (m)	14.654
Depth of Excavation (m)	2.40
Depth from the Surface to T.O.P. (m)	1.30
Total Length of Coating Removed (m)	13.704
Total length of Re-Coat (m)	NP
Total Length of MPI (m)	13.704
Advanced Inspection Method for Feature	UT

Industrial Services

TISI Canada, Inc.

Filed: 2022-05-26 EB-2022-0003 Exhibit I.PP.6 Attachment 5 Page 4 of 34

DO2296 Enbridge NPS 20 Kipling to Oshawa Site #2 Final Report

Identification	
Other Inspections/Assessments	MPI
Performed	
Description of Remediation Activity	NP

3. PIPELINE DETAILS

Table 2: Pipeline Information

Name	NPS 20 Kipling to Oshawa
Length (km)	NP
Diameter (mm)	508
Nominal Wall Thickness (mm)	7.92
Grade	NP
SMYS %	NP
Longitudinal Seam Type	NA
MAOP (kPa)	NP
MOP (kPa)	NP
Design Factor	NP
Pipe Manufacturer	NP
Year of Installation	1962
Date of Last Hydro Test	NP
Mainline Coating	Coal Tar Enamel
Weld Coating	Coal Tar Enamel
Current Product In the Pipeline	Natural Gas
Past Product	Natural Gas

4. SOIL & LANDSCAPE INFORMATION

Table 3: Site Location

_	_
Land Use	R.O.W.
Land Owner	NP
Legal Description	R.O.W.
Site Position	Level
Topography	Level
Parent Soil	Lacustrine
Soil Texture	Sandy Loam
Soil pH	5.9
Soil Temperature (Celsius)	-0.2
Soil Resistivity (ohms-cm)	957.5
Are Carbonates Present	NA
Field Estimate of CaCO3	NA
Average Pipe to Soil CP (mV)	-1560
Soil Redox Potential (ORP) (mV)	NA
Drainage	Imperfect
Visible Salts	N/A
Gleying	Slightly gleyed
Mottling Abundance	Common
Mottling Contrast	Faint
Mottling Size	Fine

Filed: 2022-05-26 EB-2022-0003 Exhibit I.PP.6 Attachment 5 Page 5 of 34

DO2296 Enbridge NPS 20 Kipling to Oshawa Site #2 Final Report

5. COATING ASSESSMENT

Coating was removed and the pipe surface was prepared by blasting with a medium to remove all surface features that would have inhibited NDT inspection prior to TISI technicians arriving onsite. Therefore, pipe surface assessment of the coating condition or the pipe surface condition could not be observed.

Table 4: Pipeline Information

Mainline Coating Type	Coal Tar Enamel
Weld Coating Type	Coal Tar Enamel
Weld coating Condition	N/A
Corrosion Deposits	N/A
Dominant Deposit Color	N/A
Dominant Deposit Texture	N/A
Magnetic Reaction	N/A
Carbonate Reaction	N/A
Sample Number	N/A
Associated Feature?	N/A

Filed: 2022-05-26 EB-2022-0003 Exhibit I.PP.6 Attachment 5 Page 6 of 34

DO2296 Enbridge NPS 20 Kipling to Oshawa Site #2 Final Report

6. SITE DRAWING AND JOINT DETAILS

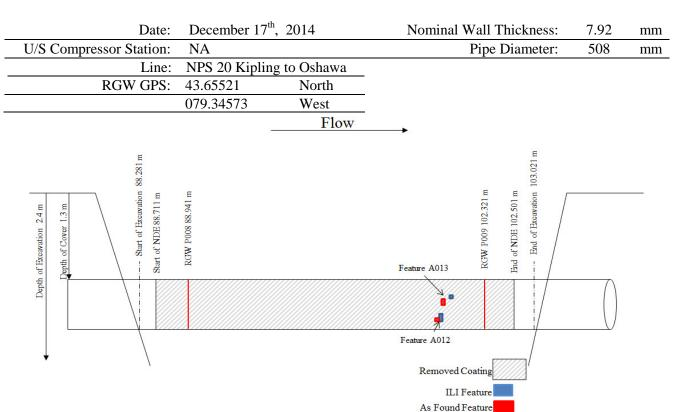


Figure 2: Diagram of the Excavation

Joint ID	ILI Joint Length (m)	ILI Longseam Orientation (0'clock)	ILI Nominal Wall Thickness (mm)	Manufacturer	Grade	Class	GW Type	Measured Wall Thickness (mm)	Exposed Joint Length (m)	Removed Coating and MT Length (m)	L/S Orientation (O'Clock)	Original Coating Type	MPI Performed	Pipe Temp. (°C)
P007	NA	NA	7.92	NP	NP	NA	Field Weld	8.19	0.66	0.23	NA	Coal Tar	Yes	-1.0
P008	NA	NA	7.92	NP	NP	NA	Field Weld	7.90	13.294	13.294	NA	Coal Tar	Yes	-1.0
P009	NA	NA	7.92	NP	NP	NA	Field Weld	7.79	0.7	0.18	NA	Coal Tar	Yes	-1.0

Filed: 2022-05-26 EB-2022-0003 Exhibit I.PP.6 Attachment 5 Page 7 of 34

DO2296 Enbridge NPS 20 Kipling to Oshawa Site #2 Final Report

7. REMEDIATION

Table 5: Remediation

	Pip	eline Data			Rep	air Type			Coating Information						
Action Item	ILI Weld/Joint ID	Absolute Distance (m0	Lance (m tance (m mediatio Date Type inforcing Sleeve e A Sleev		Composite Sleeve	Pipe Replacement	Buffed	Begin recoat ILI Abs. Distance (m)	End Recoat ILI Abs. Distance (m)	Total Recoated Length (m)	Coating Manufacturer	Coating Product Name/#			
EML A012	P008	101.133	N/P	N/P	YES	N/P	N/P	N/P	N/P	N/P	N/P	N/P	N/P		
EML A013	P008	101.133	N/P	N/P	YES`	N/P	N/P	N/P	N/P	N/P	N/P	N/P	N/P		

Filed: 2020-10-13, EB-2020-0198, Exhibit B, Tab 1, Schedule 1, Attachment 5, Page 8 of 34



Industrial Services

TISI Canada, Inc.

Filed: 2022-05-26 EB-2022-0003 Exhibit I.PP.6 Attachment 5 Page 8 of 34

DO2296 Enbridge NPS 20 Kipling to Oshawa Site #2 Final Report

Line: NPS 20 Kipling-Oshawa

8. **EQUIPMENT**

6				
2	NB	RI	DG	Ε

Pipeline Integrity Field Report

NDE Vendor: TEAM Industrial Services Inc.

Target Feature: A003 Date: Monday, December 8, 2014 Girth Weld: P008

			Equ	iipme	nt									
ULTRASONICS														
Scan Type	✓ ▲	В		FI	aw 🔲 TI	nickness	FAST**							
	Inst	rument		7777	1,00	Tra	nsducer	Ty Single	pe Dual	Frequency (MHz)	Serial#			
Manufacturer	Olympus- E	poch 600					0°	~		15	916373			
Serial #	130593012													
Calibration Date	5-Jan-15													
Range	172													
Transfer Value														
Cal Block	Step wedge		S/N	A1195	3									
Cal Block			S/N											
Cal Block	(1) (1)		S/N											
Couplant	Sonoglide F	E		_		Other:	12							
MPI Equipment														
Manufacture	Parker				Туре	P2		S/N	387	alibration Date	26-Mar-15			
Manufacture								S/N	С	alibration Date				
Manufacture				51 <u></u>				S/N	С	alibration Date				
Manufacture								S/N	С	alibration Date				
Manufacture				64 <u>-</u> 2				S/N	S/N Calibration Date					
Manufacture				-				S/N	C	alibration Date				
Magnetizing Meth	nod	✓ AC	or	□ bc	✓ Continu	uous	or Residu	al	V	Yoke Coil				
Technician		Jim Fr	ancis			l			I	117	717			
PERSONAL PROPERTY.		Na				•	Signat	ure			Number			
Technician	y R	Bill An		3										
		Nai	me				Signatu	ire		ASNT	Number			

Filed: 2020-10-13, EB-2020-0198, Exhibit B, Tab 1, Schedule 1, Attachment 5, Page 9 of 34



Industrial Services

Name

TISI Canada, Inc.

Filed: 2022-05-26 EB-2022-0003 Exhibit I.PP.6 Attachment 5 Page 9 of 34

DO2296 Enbridge NPS 20 Kipling to Oshawa Site #2 Final Report



Pipeline Integrity Field Report

NDE Vendor: TEAM Industrial Services Inc.

Date: Monday, December 15, 2014

Line: NPS 20 Kipling-Oshawa

Target Feature: A003 Girth Weld: P008

		<u>Equ</u>	<u>iipme</u>	ent							
ULTRASONICS											
Scan Type	✓ 🛦	В	F	law / Thickn	ess FAST™						
	Inst	rument			Transducer	Single	ype Dual		quency MHz)	Serial#	
Manufacturer	Olympus - E	poch 600			0°	V			10	912305	
Serial #	130593012										
Calibration Date	5-Jan-15										
Range	124										
Transfer Value	_										
Cal Block	Step Wedge	s/N	A1195	3							
Cal Block		S/N									
Cal Block	<u> </u>	S/N									
Couplant	Sonoglide F	E	_	Ot	her:						
MAGNETIC PAR	HICLE										
Manufacture	Parker		_	Type P2	2	_ S/I	N 387	alibrat	ion Date	1-Oct-14	
Manufacture	r		_	Туре		S/I	V	Calibrat	ion Date		_
Manufacture	r		_	Type		S/I	V	Calibrat	ion Date		
Manufacture	r		_	Туре		S/I	V	Calibrat	ion Date		_
Manufacture	r		_	Type		S/I	V	Calibrat	ion Date		
Manufacture			-	Туре		S/I	N	Calibrat	ion Date		_
Magnetizing Meth	nod	✓ AC or	DC	✓ Continuous	or Res	idual	[✓ Yoke	Coil		
Technician	_	James Penn	ie					Ĩ	95		
		Name			Sign	nature			ASNT N	lumber	
Technician								T			

Signature

ASNT Number

Filed: 2022-05-26 EB-2022-0003 Exhibit I.PP.6 Attachment 5 Page 10 of 34

DO2296 Enbridge NPS 20 Kipling to Oshawa Site #2 Final Report

9. SITE PHOTOGRAPHS

Upstream View



Downstream View



RGW P008



Industrial Services TISI Canada, Inc.

Attachment 5 Page 11 of 34

Filed: 2022-05-26


EB-2022-0003 Exhibit I.PP.6

DO2296 Enbridge NPS 20 Kipling to Oshawa Site #2 Final Report

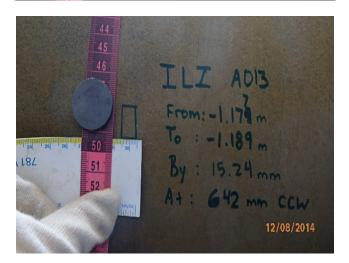




ILI Feature - A012



ILI Feature - A013



Industrial Services

TISI Canada, Inc.

Filed: 2022-05-26 EB-2022-0003 Exhibit I.PP.6 Attachment 5 Page 12 of 34

DO2296 Enbridge NPS 20 Kipling to Oshawa Site #2 Final Report

As Found Feature A012



A013 Deepest point – 2.12mm



As Found Feature A013



Filed: 2022-05-26 EB-2022-0003 Exhibit I.PP.6 Attachment 5 Page 13 of 34

DO2296 Enbridge NPS 20 Kipling to Oshawa Site #2 Final Report



A013 Deepest point - 3.28mm



Start of NDE



End of NDE



Industrial Services TISI Canada, Inc.

Page 14 of 34

DO2296 Enbridge NPS 20 Kipling to Oshawa Site #2 Final Report

Filed: 2022-05-26

EB-2022-0003 Exhibit I.PP.6

Attachment 5





Remediation







Filed: 2022-05-26 EB-2022-0003 Exhibit I.PP.6 Attachment 5 Page 15 of 34

DO2296 Enbridge NPS 20 Kipling to Oshawa Site #2 Final Report

APPENDIX A: MT Report

81 Westgate Road		Purch	nase Order No	.: 109	21844		Job N	o.: <u>50742</u> 2	263			Cli	ent Job No	o.: 71595		2014 /12	/08	
kville, Ontario L6L 6 I: (905) 845-9542 Fax		Client	Name: Enbr	idge G	as Distribution Inc	<u>.</u>						Cli	ent Projec	t: NPS 20-K	ipling t	to Oshawa Lir	10	
ork Location / Addres	s: 21 Don Roadw	ay-Dig	#2															
ode / Specification / Cl	ED: Z662-11				Acceptance /	CED: Z	662-11					Procedu	re: CSA	MT-1 Rev.3	3	Technique	· AC Cor	atinuo
PART DESCRIPT	ION:								Quantit	v Inspe	ected: 1		tity Accer			Quantity Re		
art / Assy No.: Item A0	12,A013-External M	etal	DWG No.:	n/a		Mat	erial: n/a		1	y opo	Heat No.:		IIII) AGGG		icknes	s: 7.92 mm	jootou. u	
ype of Fabrication:		D V			ank We	_	☐ Casti		Forging		Plate	T Othe	r			eptable For In	spection	
NSPECTION		lagnetis	ring Equipme	_	rker-Model P2-Yol		S/N: 31				ation Date:	1-		T	T		I	
PARAMETERS:		agnetia	ing Equipmen	п. га	INCI-INCIGET 2-1 OF		J 5/14. 31			Callbi	auon Date.	OCE.01714	X AC	□ DC	×	Continuous	Res	idual
oke Leg Spacing: 6 i	nch Prod	Spacine	g Amps:		Perma	nent Ma	gnet Leg	Spacing:				Amps:		1				
Testing Medium: Magn	A STATE OF THE STA		Fluoresc	ent	☐ Dry Powder		White	- pacing	XC	olour C	ontrast	Batch No.	: 13KO1K			Expiry Date:	Oct. 20	18
Testing Medium: Magn	aflux 7C		Fluoresc	ent	☐Dry Powder	Colour	Black		XC	olour C	ontrast	ntrast Batch No.: 13GO		0		Expiry Date: n/a		
Bath Concentration: 2.	0	□Flu	orescent ml/	100m		X Non	-fluoresc	ent ml / 10	0ml		☐ Aerosol			Part Tempe	rature	: 1 C	□°F	⊠•0
Demagnetization: n/a	□ Y		□ N		No. of Oers	eds: r	n/a										•	
LIGHTING EQUIP BLACK LIGHT EQUIPMEN Black Light Meter S/N:											SED: Spectro	oline XDS-100	00					
lack Light Intensity at tir	ne of inspection:		Cal. Date:		Due Date				nt Meter S/N nt intensity		858 of Inspection:	340 fc	Ca	. Date: Aug	.18/14	Due I	Date: Feb.	18/15
lin. Black Light Intensity	to be <u>≥</u> 1000 μw/cm				ination surface						oe ≥100 fc 区	at exa	mination				fc	
		□ a′		trom (examination surface	e		IXI Ambier	nt White I in	ht in Da	rkened Area	☐ at		om examin	ation s	urface		
NSPECTION RESUL	TS: Black on w	nite Ma	gnetic Partic	cle ins	spection was per	formed	on Enbr								nal Me	etal Loss. A	rea inspe	ected
vas 1.800 meters D/																		
ircumferentially and	d axially.																	
No relevant SCC ind	ications were fo	und. (See next pag	ge for	further inspection	n resul	lts)											-
ATURE AND CERTIFICA	TION: All date are format	led to: yyyy /i	mm /dd															
	19			2008	/12/21	2014/12	/31	I Ass	istant:									
miclan: Jlm Francis	Signa	ure			Date	Exp. Date				nt Name		Signat	ure	C	ert Date Rec		Exp. Date	
Print Name	rticle Level 2																	
nnician: Jim Francis Print Name Uffication: Magnetic Pa	rticle Level 2					Reg	g. # 11717		ent Final A	coont-	maa:				1408	j. #		



Filed: 2022-05-26 EB-2022-0003 Exhibit I.PP.6 Attachment 5 Page 16 of 34

DO2296 Enbridge NPS 20 Kipling to Oshawa Site #2 Final Report

TISI Canada Inc.	MAGNETIC PA				2014 /12 /08	
781 Westgate Road Oakville, Ontario L6L 6R7	Purchase Order No.: 10921844	Job No.: 5	50742263	Client Job No.: 71595		
Tel: (905) 845-9542 Fax: (905) 845-9551	Client Name: Enbridge Gas Distributi	on Inc.		Client Project: NPS 20-	Kipling to Oshawa Line	
Work Location / Address: 21 Don Roadw	ay-Dig #2					
Code / Specification / CED: Z662-11	Accepta	nce / CED: Z662-11		Procedure: CSA MT-1 Rev.	.3 Technique: AC Conti	nuous
NSPECTION RESULTS: Damag	ge features (crack-like indication	s) were found by Mag	netic Particle Inspection	(see Photograph #1 below) o	on top section of pipe (U/S	of
GW 009). On December 09,2014	indications were buffed out on t	wo test areas (see Ph	otograph #2 below) with	less than 10 % wall loss.		
IOTO OD A DUIG						
HOTOGRAPHS:						
#1			#2	refue of a second	State of the state	
	led to: yyyy /mm /dd		#2	State of the state	Being APS 20 Eping to distance Step in the September 19 To Tallian	
#1 SNATURE AND CERTIFICATION: All data are format chnician: Jim Francis	2008/12/21	2014/12/31	#2	aller of the state	Being APS 20 Eping to distance Step in the September 19 To Tallian	
NATURE AND CERTIFICATION: All data are formation. Print Name Signat	2008/12/21	Exp. Date	Assistant:	Signature	Elising AFS 20 Property of the State	
#1 NATURE AND CERTIFICATION: All data are format chnician: Jim Francis	2008/12/21		Assistant:	Signature	Eliago ASS a Epilogo ASS a Epilogo Fo d'all sa Cycle of No. 76 y 12/09/2014	

011 MT-Port R0



Filed: 2022-05-26 EB-2022-0003 Exhibit I.PP.6 Attachment 5 Page 17 of 34

DO2296 Enbridge NPS 20 Kipling to Oshawa Site #2 Final Report

APPENDIX B: UT Report

C A M	trial Services		2000			unica de desentación			<u> </u>		Date of Examinati	on:
TISI Cana	da Inc.		UL	<u>TRASO</u>	NIC I	NSPEC	TION	REPO	<u> </u>	39	2014 /12	/16
781 Westgate Road Oakville,Ontario L6L 6	2D7	Purchase Order	No.: 109218	44		Job No.: <u>5074</u>	2263		Client Job I	No.: 71595		
Tel:(905) 845-9542 Fa		Client Name: E	nbridge Gas I	Distribution Inc					Client Proje	ect: NPS 36 Parkw	ay North	
Vork Location / Addres	s : Dig #2-21 Don	Roadway-NPS 20-K	ipling to Osh	awa: Assessme	nt #2							
ode / Specification / C	ED: Z662-11			Acceptance / C	ED: Z662-	11		Pr	ocedure: CSA	UT-1 Rev.2		
ART DESCRIPTION	ON:	Quantity Inspect	ed: 1			Quantity A	ccepted: 1			Quantity Reject	ted: 0	
art / Assy No: Joint Po	07/P008/P009	Material: Carbon	Steel Ma	aterial Thicknes	s:7.92mm	Heat No.:	n/a			DWG No.:	n/a	
NSPECTION PAR	AMETERS:		•							•		
Type of Fabrication:	⋉ Piping	■ Vessel	☐ Tank	☐ Weld	☐ Ca	sting	Forging	☐ Plate	Other		Acceptable For Ir	spection
trasonic Equipment:						Transducer	: Panametri	cs-A111S				
ake	Model	S/N		Cal. Date 01/05/14		Angle	Size	Freq.	S/N	Reference Level dB	Transfer Level dB	Scanning Sensitivity dB
ympus	Epoch 600	13059301	2	Due Date 01/05/15		0	0.5	10 MHz	912305	25 dB		45 dB
able Type 🗵 B	NC 🗵 Micro	dot 🔲 Limo	Other	Cable Length: 6	6 ft.							
esentation: X A-	Scan B-Sca	n C-Scan										
ject: Ye	es 🗵 No	Damping	☐ Yes 区	No								
libration Block: Step V	Wedge	S/N: A11	953		Ref	erence Reflect	ors: Backwa	all	Couplant: S	Sonotech FE	Batch No.: 13K	067
spection Method:		∠ Pulse	Echo	☐ Im	mersion		Reso	nance		Through Transi	mission	
st Clean: Method:	n/a			Material:	n/a			E	Batch No.: n/a			
SPECTION RESULT	S:											
trasonic thickness	s inspection wa	s performed be	fore and at	fter arindina	on all Ma	nufacturing	indicatio	ns found.				
Refer below for furt	ther details.											
•												
ATURE AND CERTIFICAT	TION: All date are formatted	to: yyyy /mm /dd										
nician: James Pennie			2001/0	100	2016/12/31	Assi	stant:		100			100
Print Name CGSB UT II	Sign	ature	Cert Da	nte Reg. # 9565	Exp. Date	Certi	fication	rint Name	Signat	ture	Cert Date Reg. #	Exp. Date
orized Inspector:	Print Name		Signature		Date	Clier	nt Final Acc		nt Name	Signature		Date
IT R2 CSA Super	rvisors Review		Jignature		Date				Hame	Signature	Page 2 of 2	
COA Super	THISOIS REVIEW										rage 2 01 2	



Filed: 2022-05-26 EB-2022-0003 Exhibit I.PP.6 Attachment 5 Page 18 of 34

DO2296 Enbridge NPS 20 Kipling to Oshawa Site #2 Final Report



ULTRASONIC INSPECTION REPORT

Date of Examination:

2014 /12 /16

781 Westgate Road Oakville,Ontario L6L 6R7 Tel:(905) 845-9542 Fax:(905) 845-9551 Purchase Order No.: 10921844

Client Name: Enbridge Gas Distribution Inc

Job No.: 50742263 Client Job No.: 71595

Client Project: NPS 36 Parkway North

Work Location / Address : Dig #2-21 Don Roadway-NPS 20-Kipling to Oshawa: Assessment #2

Code / Specification / CED: Z662-11

Acceptance / CED: Z662-11

Procedure: CSA UT-1 Rev.2

INSPECTION RESULTS:

Grind Feature Number	Before Grind	After Grind	Grind Feature Number	Before Grind	After Grind
1	8.15	7.87	21	7.80	7.59
2	8.19	8.07	22	7.93	7.51
3	8.33	7.90	23	8.00	7.67
4	8.30	8.04	24	7.80	7.64
5	8.30	7.81	25	8.10	7.58
6	8.26	8.00	26	8.03	7.70
7	8.16	8.04	27	7.90	7.57
8	8.10	7.80	28	7.80	7.60
9	9.50	7.94	29	7.97	7.50
10	8.29	8.01	30	7.93	7.60
11	8.10	7.75	31	7.91	7.29
12	8.21	7.88	32	7.91	7.35
13	8.10	7.67	33	7.99	7.79
14	8.24	8.07	34	8.20	7.84
15	8.20	7.80	35	7.95	7.67
16	7.97	7.57	36	7.86	7.52
17	8.00	7.49	37	7.90	7.61
18	8.26	7.26	38	8.12	7.93
19	8.19	7.93	39	7.60	7.43
20	7.97	7.68	40	7.91	7.45

SIGNATURE AND CERTIFICATION: All date are formatted to: yyyy /mm /dd

Technician: Jam	es Pennie		2001/06/14	2016/12/31	Assistant:			
Certification:	Print Name CGSB UT II	Signature	Cert Date Reg. # 9	Exp. Date 9565	Print Name Certification	Signature	Cert Date Reg. #	Exp. Date
Authorized Ins	pector:				Client Final Acceptance:			
	Print Na	ame	Signature	Date	Print	Name	Signature	Date

Filed: 2022-05-26 EB-2022-0003 Exhibit I.PP.6 Attachment 5 Page 19 of 34

DO2296 Enbridge NPS 20 Kipling to Oshawa Site #2 Final Report

APPENDIX C: Soil Analysis

L1559821 CONTD.... PAGE 2 of 4 31-DEC-14 06:38 (MT)

FINAL

Version:

ALS ENVIRONMENTAL ANALYTICAL REPORT

		97	2		100 miles (100 miles)	Contract Contract
	Sample ID	L1559821-1	L1559821-2			
	Description	SOIL	SOIL			
	Sampled Date	08-DEC-14	08-DEC-14			
	Sampled Time	15:10	11:55			
	Client ID	ENBRIDGE NPS 20 KIPLING TO OSHAWA SITE 1	ENBRIDGE NPS 20 KIPLING TO OSHAWA SITE 2			
Grouping	Analyte					
SOIL						
Physical Tests	pH (1:2 soil:water) (pH)	7.82	6.96			
Saturated Paste Extractables	Bicarbonate (as CaCO3) (mg/kg)	25.6	6.5			
	Carbonate (as CaCO3) (mg/kg)	<3.0	<3.0			
	SAR (SAR)	1.38	5.99			
	Calcium (Ca) (mg/kg)	32.8	70.4			
	Chloride (CI) (mg/kg)	20.6	51			
	Conductivity (dS/m)	0.601	1.96			
	Magnesium (Mg) (mg/kg)	5.62	4.86			
	Nitrate (as N) (mg/kg)	<0.50	<9.0 DLIV			
	Potassium (K) (mg/kg)	<10 DLIV	<9.0			
	% Saturation (%)	51.3	47.2			
	Sodium (Na) (mg/kg)	23.3	132			
	Sulfate (SO4) (mg/kg)	89.1	415			
	TGR(sodic) (t/ha)	<0.10	<0.10			
	TGR(brine) (t/ha)	<0.10	<0.10			

Filed: 2022-05-26 EB-2022-0003 Exhibit I.PP.6 Attachment 5 Page 20 of 34

DO2296 Enbridge NPS 20 Kipling to Oshawa Site #2 Final Report

APPENDIX D: Enbridge Forms

Filed: 2020-10-13, EB-2020-0198, Exhibit B, Tab 1, Schedule 1, Attachment 5, Page 21 of 34

Filed: 2022-05-26 EB-2022-0003

Exhibit I.PP.6

Pipeline Integrity Preliminary Field Report

ENBRIDGE NDE Vendor: TEAM Industrial Services Inc. Date: Monday, December 8, 2014

Line: NPS 20 Kipling- Oshawa Line Attachment 5 Target Feature: EML - A012 + A013 Page 21 of 34 Girth Weld: P008

Pipe Information

Line Name: NPS 20 Kippling-Oshawaference Girth Weld: P008 Pipe Installation Year: 1962 Pipe Grade: Pipe Standard: N/P Network 189 80 High node: Nominal Pipewall Actual Pipewall Thickness (mm): 7.920 Thickness (mm): 7.900

Target Feature: A012 + A013 Long Seam Type: N/A 77 Low node: Line Diameter 508

Excavation Information

Upstream GW	Exposed Length (m)	Type of Joint Exposure	Longseam Orient.	GPS Latitude (°)	GPS Longitude (°)	GPS Elevation at TDC (m)
P008	13.29	Full	N/A	43.65521	-79.3457	3
P009	0.70	Partial	N/A	43.6551	-79.34567	4

Feature Information

Feature Number	Type of Feature	ILI Feature Number	Reference GW	Feature Start (mm) Relative to GW	Feature End (mm) Relative to GW	Length (mm)	Feature Start (mm) Relative to Circ	Feature End (mm) Relative to Circ	Width (mm)	Max Depth (mm)	Max Depth (%) (of wt for corrosion of diam for dent)	Is Feature On or Near GW or SW	Repair (if grind, state depth)
EML-001	EML	A012	P009	-1189	-1174	15.24	666ccw	618ccw	48.26	0.79	10	No	
EML-002	EML	A013	P009	-1189	-1177	12.7	494ccw	479ccw	15.24	3.65	46	No	
EML-001	EML	A012	P009	-1160	-1173	13	645ccw	667ccw	22	2.1	26.6	No	Recoat
EML-002	EML	A013	P009	-1151	-1172	21	508ccw	536ccw	28	2.85	36	No	Recoat
Note: ILI ii	n Yellow, Re	d As Found											

Comments

Magnetic Particle Inspection - No indications on As Found features (A012 and A013)
Magnetic Particle revealed crack-like indications on top section of pipe. Two areas of indications were chosen and all indications were buffed out.
Minimum remaining wall in these grind features was 7.26mm.
Remaining wall thickness for feature A013 is 5.05mm, and for feature A012 is 5.80mm
See MFG Indications tab, as well as Grind MFG tab for Manufacturing defects - All defects have been removed.
Gee Will G findications tab, as well as Giffid Will G tab for Manufacturing defects - All defects have been removed.

NDE Information

NDE Vendor:	TEAM Industrial Services Inc.	Technician 1:	Jim Francis
Assessment Start Date:	Monday, December 8, 2014	Technician 2:	James Pennie
Assessment End Date:	Tuesday, December 16, 2014	Technician 3:	Roxanne P. and Kelly K.

Filed: 2020-10-13, EB-2020-0198, Exhibit B, Tab 1, Schedule 1, Attachment 5, Page 22 of 34

Filed: 2022-05-26 EB-2022-0003

Exhibit I.PP.6



Pipeline Integrity Field Report

NDE Vendor: TEAM Industrial Services Inc. Date: Monday, December 8, 2014

Line: NPS 20 Kipling- Oshawa Mttachment 5 Target Feature: EML - A012 + A013 Page 22 of 34 Girth Weld: P008

Pipe Information Line Name: PS 20 Kippling-Oshavference Girth Weld: Target Feature: A012 + A013 ipe Installation Year: 1962 Pipe Grade: N/P Long Seam Type: N/P Pipe Standard: N/P 189 High node: 80 77 Network: Low node: **Nominal Pipewall Actual Pipewall** Line Diameter 508.00 Thickness (mm): Thickness (mm): 7.920 7.900 **ILI Dig Information** Type of ILI Tool: MFL N/P **ILI Inspection Date:** Tool Vendor: N/P Reason for Corrosion **Excavation Information** Upstream Type of Joint Longseam Orient. **GPS** GPS GPS Elevation Exposed GW* (°) (at GW if spiral) Latitude (°) at TDC (m) Length Exposure Longitude (°) P008 13.29 Full N/A 43.65521 -79.3457 3 P009 Partial 43.6551 -79.34567 *Must be filled in for all partial and fully exposed joints. **NDE Information** NDE Performed: Visual Inspection of Pipe Body: Other Visual Inspection of Girth Other Visual Inspection of Long Other Magnetic Particle of Pipe Body: Other **Magnetic Particle of Girth** Other Magnetic Particle of Long Please document additional NDE performed including: General photographs taken: All features coating inspection, pipe-to-soil, soil sampling, additional All features photographed: sampling/testing, hardness testing, carbon equivalency, shear wave ultrasonic (specify body/welds), phased array NDE Vendor: TEAM Industrial Services Inc. Technician 1: Jim Francis Monday, December 8, 2014 sessment Start Date: Technician 2: James Pennie ssessment End Date: Tuesday, December 16, 2014 Technician 3: Roxanne P. and Kelly K

Other	Inforr	nation

Method of MPI:	Color Contrast - Water Based	nodic Potential at U/S 90° (DC mV, CSE):	-1.579	AC Potential (VAC):	0.603 V
•	_	odic Potential at U/S 270° (DC mV, CSE):	-1.590	Soil Resistivity (ohm-cm):	957.5
Pipe Temperature	-1	nodic Potential at D/S 90° (DC mV, CSE):	-1.516	_	
GPS Make/Model:	Garmin etrex 20	odic Potential at D/S 270° (DC mV, CSE):	-1.557		

Filed: 2020-10-13, EB-2020-0198, Exhibit B, Tab 1, Schedule 1, Attachment 5, Page 23 of 34

Filed: 2022-05-26 EB-2022-0003 Exhibit I.PP.6 ine Attachment 5

Page 23 of 34



Pipeline Integrity Field Report

NDE Vendor: TEAM Industrial Services Inc. **Date:** Monday, December 8, 2014

Line: NPS 20 Kipling- Oshawa Line

Target Feature: EML - A012 + A013

Girth Weld: P008

Remarks

s	Sandblasted pipe surface inspected by MPI: Y All exposed welds inspected by UT: Y
General Site Comments	Contaminated soil due to chemical in coal tar enamel.
Soil and Environmental Comments (ie. odor, staining, contamination)	Un-natural soil - backfilled with sand after pipe installation.
Sampling & Analysis Comments	A sample was collected at the downstream wall of pipe.
Coating Comments	Coating was is good condition - no disbondment.
Corrosion Deposits Comments	The pipe was sandblasted prior to our arrival on site, therefore we were not able to assess the corrosion.
Corrosion Comments	NA
Linear Indication Comments	NA
Circumferential Linear Comments	NA
Other Defects Comments	42 manufacturing defects were measured and removed.
Stress Corrosion Cracking Comments	NA
Dent Comments	NA
Grind Feature Comments	All manufacturing defects were successfully buffed out.
Sleeve Information Comments	NP
Other Comments	

Filed: 2020-10-13, EB-2020-0198, Exhibit B, Tab 1, Schedule 1, Attachment 5, Page 24 of 34

Pipeline Integrity Field Report

NDE Vendor: TEAM Industrial Services Inc. Date: Monday, December 16, 2014

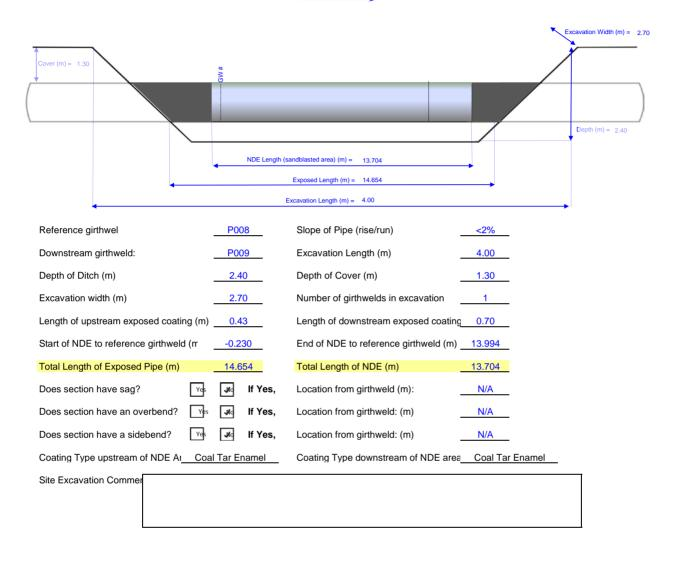
Line: NPS 20 Kipplin Target Feature: A003

Girth Weld: P008

Filed: 2022-05-26 EB-2022-0003 Exhibit I.PP.6 Attachment 5 Page 24 of 34

Site Information

Direction of Flow



Filed: 2020-10-13, EB-2020-0198, Exhibit B, Tab 1, Schedule 1, Attachment 5, Page 25 of 34

Filed: 2022-05-26 EB-2022-0003 Exhibit I.PP.6 Attachment 5

Page 25 of 34

Line: NPS 20 Kipling-Oshawa



Pipeline Integrity Field Report

NDE Vendor: TEAM Industrial Services Inc. Target Feature: A003

Girth Weld: P008 Date: Monday, December 8, 2014

Equipment

<u>ULTRASONICS</u>									
Scan Type	✓ A	В	Flaw	✓ Thickness	☐ FAST™				
	Inst	rument		Tı	ansducer	Type Single	Dual	Frequency (MHz)	Serial #
Manufacturer	Olympus- E	poch 600			0°	<i>□</i> g .:0		15	916373
Serial #	130593012								
Calibration Date	5-Jan-15								
Range									
Transfer Value									
Cal Block	Step wedge	s S/N	A11953						
Cal Block		S/N							
Cal Block		S/N							
Couplant	Sonoglide F	E		Othe	r:				
MAGNETIC PAR	TICLE								
MPI Equipment			_						
Manufacture								bration Date	
								bration Date	
								bration Date	
								bration Date	
Manufacture	ſ <u></u>		_	Гуре		S/IN	Calli	bration Date	
Magnetizing Meth	nod	✓ AC or [DC 🗸	Continuous	or Reside	ual	✓ Yok	ce Coil	
Technician		Jim Francis		ı			ı	117	17
	-	Name		I	Signa	ture		ASNT N	
Technician		Bill Andrews	6	ı			l		
		Name		•	Signa	ture		ASNT N	lumber

Filed: 2020-10-13, EB-2020-0198, Exhibit B, Tab 1, Schedule 1, Attachment 5, Page 26 of 34

Filed: 2022-05-26 EB-2022-0003 Exhibit I.PP.6 Attachment 5

Page 26 of 34



Pipeline Integrity Field Report

NDE Vendor: TEAM Industrial Services Inc.

Date: Monday, December 15, 2014

Target Feature: A003 Girth Weld: P008

Line: NPS 20 Kipling-Oshawa

Equipment

<u>ULTRASONICS</u>								
Scan Type	✓ AA	В	☐ Flaw ✓	Thickness FAST	гм			
	Instr	ument		Transducer	Тур		Frequency	Serial #
					Single	Dual	(MHz)	
Manufacturer	Olympus - E	poch 600		0°	✓		10	912305
Serial #	130593012							
Calibration Date	5-Jan-15							
Range								
Transfer Value								
Cal Block	Step Wedge	sS/N	A11953					
Cal Block		S/N						
Cal Block		S/N						
Couplant	Sonoglide F	E	_	Other:				
MPI Equipment								
Manufacture	r Parker		Tv	pe <u>P2</u>	S/N	387 %	alibration Date	1-Oct-14
	•		_	pe			alibration Date	
				pe			alibration Date	
				pe			alibration Date	
				pe	<u></u>		alibration Date	
	r			pe			alibration Date	
Magnetizing Meth	nod	✓ AC or [DC Con	ntinuous or R	esidual	✓,	Yoke Coil	
Technician		James Penni	ie				956	 65
		Name		Sig	gnature		ASNT N	
Technician		Name		0::	gnature		ASNT N	umber
		ivaiiie		ા ડ્	griature		ASINI IV	ui iib c i

Filed: 2020-10-13, EB-2020-0198, Exhibit B, Tab 1, Schedule 1, Attachment 5, Page 27 of 34

Filed: 2022-05-26 EB-2022-0003

Exhibit I.PP.6 Attachment 5 Page 27 of 34

Pipeline Integrity Field Report

NDE Vendor: TEAM Industrial Services Inc.

Date: Monday, December 8, 2014

Line: NPS 20 Kipling- Oshawa Line
Target Feature: EML - A012 + A013

Girth Weld: P008

Pipe Coating Type:	Coal Tar Enamel	Coating Condition	on Weld Coating Type: Coal Tar Enamel	_	Repair Coating Type:	NP
Coating Comments (descr	Coating was is good	d condition - no disbondment.				
Corrosion Present	✓Yes	Corrosion Depos		les Collected		
Colour	Texture	Carbonate Reaction (10% HCI Reaction)	Samp	ple Number	Associated Feature	e / Location
Brown Black Green Olive/ Beige	Film Pasty Scaly Powdery Metallic Waxy	Bubbles Strongly Bubbles Weakly Does not Bubble Rotten Egg Smell Turns Yellowish Turns Clear				
Corrosion Product Comments	The	e pipe was sandblasted prior to our	arrival on site, therefore we were not able to	assess the (corrosion.	

Filed: 2020-10-13, EB-2020-0198, Exhibit B, Tab 1, Schedule 1, Attachment 5, Page 28 of 34

Filed: 2022-05-26 EB-2022-0003

Exhibit I.PP.6

Line: NPS 20 Kipling- Oshawa Attachment 5

Page 28 of 34

Target Feature: EML - A012 + A013

Girth Weld: P008

ENBRIDGE

Pipeline Integrity Field Report

NDE Vendor: TEAM Industrial Services Inc. **Date:** Monday, December 8, 2014

	Soil and Landscape Information				
Land Use	Other				
Slope Position	Level				
Topography	Level				
Vegetation	Grasses				
Soil Resistivity	957.5				
Parent Material	Lacustrine				
Soil Texture	Sandy Loam				
Coarse Fragments	Estimated % By Volume: None				
	Boulders (> 600mm) Small Stones (25mm<= X<100mm)				
	Large Stones (100mm<= X<600mm) Gravel (<25mm)				
Drainage	Imperfect				
Gleying	Slightly Gleyed (Patches of Light Greyish Brown)				
Mottling	Abundance Common				
	Size Fine				
	Contrast Faint				
Visible Salts	Surface Salt Crusts (White and Powdery)				
(Check All That Apply)	White/Grey Salts at Pipe Depth That Don't React With Acid				
	Gypsum (Clear to Brown) Salt Crystals At Pipe Depth-Don't React With Acid				
	Other (Explain in Comments)				
Soil and Environmenta Comments (ie. odor, staining, contamination					

Filed: 2020-10-13, EB-2020-0198, Exhibit B, Tab 1, Schedule 1, Attachment 5, Page 29 of 34

Filed: 2022-05-26 EB-2022-0003 Exhibit I.PP.6 Attachment 5 Page 29 of 34 Line: NPS 20 Kiş



Pipeline Integrity Field Report

NDE Vendor: TEAM Industrial Services Inc. **Date:** Monday, December 8, 2014

Target Feature: EML - A01

Girth Weld: P008

Sampling and Analysis

<u>SOIL</u> <u>WATER</u>

Sample No.	Location	рН	Salinity	Conductivity	ORP (mV, Platinum Electrode)	10% HCI Reaction
1	DS wall underneath pipe	5.9	N/A	NA	NA	NA

Sample No.	Location	рН	Salinity	Conductivity
1				
2				
3				
4				
5				
6				
7				
8				
9				
10				

Sampling and Analysis Comments		

Filed: 2020-10-13, EB-2020-0198, Exhibit B, Tab 1, Schedule 1, Attachment 5, Page 30 of 34

Filed: 2022-05-26 EB-2022-0003

Exhibit I.PP.6 Attachment 5

Pipeline Integrity Field Report

Line: NPS 20 Kipling- Oshawa Line

Target Feature: EML - A012 + A013
Girth Weld: P008

Page 30 of 34

ENBRIDGE

NDE Vendor: TEAM Industrial Services Inc. **Date:** Monday, December 8, 2014

Corrosion Assessment

RSTREN	IG Complet	ed by					Assessme	ent Method		-												
Corrosion Feature Number	ILI Feature Number	Reference GW	Type of Corrosion ID/OD	Girth Weld Start of	Relative to Girth Weld End of Cluster (m)	Total Length of Cluster (mm)	Circ Start of Cluster (mm)	Circ End of Cluster (mm)	Circ Width of Cluster (mm)	Degrees From	Degrees To	Wall thickness (mm)	Max Depth based on AWT (mm)	Max Depth (%)	Actual Wall Thickness next to Ind (mm)	KAPA Required	(RPR) (Case 1: Effective Area)	RSTRENG Results (RPR) (Case 2 0.85	On or Near SW/GW*	Reason for Repair	Type of repair	Outlier** (Y/N)
COR1	A012	P009	External	-1.16	-1.17	-13.00	666.00	618.00	1547.93	150	139	5.800	2.100	27%	7.900	N/A	N/A	N/A		Clients Request	Sleeve	N
COR2	A013	P009	External	-1.15	-1.17	-21.00	494.00	479.00	1580.93	111	108	5.050	2.850	36%	7.900	N/A	N/A	N/A		Clients Request	Sleeve	N
COR3																						
COR4																						
COR5																						
COR6																						
COR7																						
COR8																						
COR9																						
COR10																						
COR11																						
COR12																						
COR13																						
COR14																						
COR15																						
COR16																						
COR17																						
COR18																						
COR19																						
COR20																						
COR21																						
COR22																						
COR23																						
COR24																						
COR25																						
	* BW - In or a		weld and Girth	weld, IGW - In 0	Girthweld, AGW	- At Girthweld	, ISW - In Sean	nweld, ASW - A	At Seamweld (Fro	om toe of v	veld to 10	mm, BM	- Base Met	al (From 10 m	m past to	e of wel	ld)					

Corrosion Comments	

Filed: 2020-10-13, EB-2020-0198, Exhibit B, Tab 1, Schedule 1, Attachment 5, Page 31 of 34

ENBRIDGE

Pipeline Integrity Field Report

NDE Vendor: TEAM Industrial Services Inc.

Date: Monday, December 8, 2014

Filed: 2022-05-26 EB-2022-0003 Exhibit I.PP.6

Line: NPS 20 Kiplin Attachment 5
Target Feature: EML-A012 Page 31 of 34

Girth Weld: P008

Other Features Assessment

NDT Inspect	or		James Pennie		-															
ID#	ILI Feature Number	Reference GW	Type of Indication	Indication Relative Positon*	Indication Radial Position	Axial Start of Indication (m)	Axial End of Indication (m)	Axial Length of Indication (mm)	Circ Start of Linear Indication (mm)	Circ End of Linear Indication (mm)	Circ Start Degree Position	Circ End Degree Position	Associated Corrosion Feature # (if any)	Measured Wall Thickness Adjacent to Indication (mm)	Indication Depth (mm)	Indication Depth (%)	Reason for Repair	Type of Repair	NDT Analysis Method Used to Size Feature	Outlier** (Y/N)
1	NA	P008	Manufacturing Defect	ВМ	External	11.422	11.546	124.00	1356.00	1408.00	306	318	N/A	N/A	N/A	#VALUE!	Clients Request	Removed and Recoated	N/A	Υ
2	NA	P008	Manufacturing Defect	ВМ	External	11.466	11.504	38.00	1466.00	1498.00	331	338	N/A	N/A	N/A	#VALUE!	Clients Request	Removed and Recoated	N/A	Υ
3	NA	P008	Manufacturing Defect	ВМ	External	11.570	11.622	52.00	1479.00	1529.00	334	345	N/A	N/A	N/A	#VALUE!	Clients Request	Removed and Recoated	N/A	Υ
4	NA	P008	Manufacturing Defect	BM	External	11.388	11.484	96.00	1469.50	1500.50	331	338	N/A	N/A	N/A	#VALUE!	Clients Request	Removed and Recoated	N/A	Υ
5	NA	P008	Manufacturing Defect	ВМ	External	11.190	11.262	72.00	1360.00	1400.00	307	316	N/A	N/A	N/A	#VALUE!	Clients Request	Removed and Recoated	N/A	Υ
6	NA	P008	Manufacturing Defect	ВМ	External	11.399	11.483	84.00	30.50	87.50	7	20	N/A	N/A	N/A	#VALUE!	Clients Request	Removed and Recoated	N/A	Υ
7	NA	P008	Manufacturing Defect	ВМ	External	11.336	11.483	147.00	151.00	181.00	34	41	N/A	N/A	N/A	#VALUE!	Clients Request	Removed and Recoated	N/A	Υ
8	NA	P008	Manufacturing Defect	ВМ	External	10.595	11.231	636.00	93.00	727.00	21	164	N/A	N/A	N/A	#VALUE!	Clients Request	Removed and Recoated	N/A	Υ
9	NA	P008	Manufacturing Defect	ВМ	External	9.785	10.913	1128.00	-199.00	945.00	-45	213	N/A	N/A	N/A	#VALUE!	Clients Request	Removed and Recoated	N/A	Υ
10	NA	P008	Manufacturing Defect	ВМ	External	10.467	10.510	43.00	218.00	266.00	49	60	N/A	N/A	N/A	#VALUE!	Clients Request	Removed and Recoated	N/A	Υ
11	NA	P008	Manufacturing Defect	ВМ	External	10.096	10.429	333.00	-93.50	239.50	-21	54	N/A	N/A	N/A	#VALUE!	Clients Request	Removed and Recoated	N/A	Υ
12	NA	P008	Manufacturing Defect	ВМ	External	9.880	9.910	30.00	1023.00	1061.00	231	239	N/A	N/A	N/A	#VALUE!	Clients Request	Removed and Recoated	N/A	Υ
13	NA	P008	Manufacturing Defect	ВМ	External	9.850	9.878	28.00	1474.00	1500.00	332	338	N/A	N/A	N/A	#VALUE!	Clients Request	Removed and Recoated	N/A	Υ
14	NA	P008	Manufacturing Defect	BM	External	9.782	9.842	60.00	1019.50	1054.50	230	238	N/A	N/A	N/A	#VALUE!	Clients Request	Removed and Recoated	N/A	Υ
15	NA	P008	Manufacturing Defect	ВМ	External	9.650	9.712	62.00	1025.00	1065.00	231	240	N/A	N/A	N/A	#VALUE!	Clients Request	Removed and Recoated	N/A	Υ
16	NA	P008	Manufacturing Defect	ВМ	External	9.742	9.784	42.00	458.50	533.50	103	120	N/A	N/A	N/A	#VALUE!	Clients Request	Removed and Recoated	N/A	Υ
17	NA	P008	Manufacturing Defect	ВМ	External	9.221	9.591	526.50	300.00	616.00	68	139	N/A	N/A	N/A	#VALUE!	Clients Request	Removed and Recoated	N/A	Υ
18	NA	P008	Manufacturing Defect	ВМ	External	9.370	9.420	50.00	1349.00	1375.00	304	310	N/A	N/A	N/A	#VALUE!	Clients Request	Removed and Recoated	N/A	Υ
19	NA	P008	Manufacturing Defect	ВМ	External	9.104	9.171	67.00	1260.00	1334.00	284	301	N/A	N/A	N/A	#VALUE!	Clients Request	Removed and Recoated	N/A	Υ
20	NA	P008	Manufacturing Defect	BM	External	8.939	9.035	96.00	135.00	225.00	30	51	N/A	N/A	N/A	#VALUE!	Clients Request	Removed and Recoated	N/A	Υ
21	NA	P008	Manufacturing Defect	ВМ	External	8.676	8.810	134.00	526.50	573.50	119	129	N/A	N/A	N/A	#VALUE!	Clients Request	Removed and Recoated	N/A	Υ
22	NA	P008	Manufacturing Defect	ВМ	External	8.686	8.732	46.00	404.00	444.00	91	100	N/A	N/A	N/A	#VALUE!	Clients Request	Removed and Recoated	N/A	Υ
23	NA	P008	Manufacturing Defect	BM	External	8.355	8.442	87.00	402.50	497.50	91	112	N/A	N/A	N/A	#VALUE!	Clients Request	Removed and Recoated	N/A	Υ
24	NA	P008	Manufacturing Defect	BM	External	7.161	7.466	305.00	61.50	206.50	14	47	N/A	N/A	N/A	#VALUE!	Clients Request	Removed and Recoated	N/A	Υ
25	NA	P008	Manufacturing Defect	ВМ	External	5.909	5.967	58.00	396.50	443.50	89	100	N/A	N/A	N/A	#VALUE!	Clients Request	Removed and Recoated	N/A	Υ

* BW - In or at both Girthweld and Seamweld, IGW	- In Girthweld, AGW - At Girthweld, ISW -	In Seamweld, ASW - At Seamweld (From to	e of weld to 0.5 in, BM - Base Meta	(From 10 mm past toe of weld)

Other Defects Comments

^{**} If indication is an Outlier, client must be contacted

Filed: 2020-10-13, EB-2020-0198, Exhibit B, Tab 1, Schedule 1, Attachment 5, Page 32 of 34



Pipeline Integrity Field Report

NDE Vendor: TEAM Industrial Services Inc.

Date: Monday, December 8, 2014

Filed: 2022-05-26 EB-2022-0003 Exhibit I.PP.6

Line: NPS 20 Kiplin Attachment 5
Target Feature: EML - A012 Page 32 of 34

Girth Weld: P008

Other Features Assessment

T Inspect	or		James Pennie		-														
ID#	ILI Feature Number	Reference GW	Type of Indication	Indication Relative Positon*	Indication Radial Position	Axial Start of Indication (m)	Axial End of Indication (m)	Axial Length of Indication (mm)	Circ Start of Linear Indication (mm)	Circ End of Linear Indication (mm)	Circ Start Degree Position	Circ End Degree Position	Associated Corrosion Feature # (if any)	Measured Wall Thickness Adjacent to Indication (mm)	Indication Depth (mm)	Indication Depth (%)	Reason for Repair	Type of Repair	NDT Analysis Method Used to Size Feature
26	NA	P008	Manufacturing Defect	ВМ	External	4.487	4.564	77.00	443.00	497.00	100	112	N/A	N/A	N/A	#VALUE!	Clients Request	Removed and Recoated	N/A
27	NA	P008	Manufacturing Defect	BM	External	10.000	4.490	-5510.00	-1.50	31.50	0	7	N/A	N/A	N/A	#VALUE!	Clients Request	Removed and Recoated	N/A
28	NA	P008	Manufacturing Defect	ВМ	External	3.675	4.416	741.00	-110.00	622.00	-25	140	N/A	N/A	N/A	#VALUE!	Clients Request	Removed and Recoated	N/A
29	NA	P008	Manufacturing Defect	BM	External	3.996	4.082	86.00	390.00	400.00	88	90	N/A	N/A	N/A	#VALUE!	Clients Request	Removed and Recoated	N/A
30	NA	P008	Manufacturing Defect	BM	External	3.746	3.806	60.00	387.50	446.50	87	101	N/A	N/A	N/A	#VALUE!	Clients Request	Removed and Recoated	N/A
31	NA	P008	Manufacturing Defect	BM	External	3.010	3.280	270.00	165.00	275.00	37	62	N/A	N/A	N/A	#VALUE!	Clients Request	Removed and Recoated	N/A
32	NA	P008	Manufacturing Defect	BM	External	2.992	3.080	88.00	375.00	425.00	85	96	N/A	N/A	N/A	#VALUE!	Clients Request	Removed and Recoated	N/A
33	NA	P008	Manufacturing Defect	BM	External	2.376	2.515	139.00	1085.00	1195.00	245	270	N/A	N/A	N/A	#VALUE!	Clients Request	Removed and Recoated	N/A
34	NA	P008	Manufacturing Defect	BM	External	2.140	2.180	40.00	905.00	975.00	204	220	N/A	N/A	N/A	#VALUE!	Clients Request	Removed and Recoated	N/A
35	NA	P008	Manufacturing Defect	BM	External	0.670	0.792	122.00	337.50	402.50	76	91	N/A	N/A	N/A	#VALUE!	Clients Request	Removed and Recoated	N/A
36	NA	P008	Manufacturing Defect	ВМ	External	0.670	0.792	122.00	404.00	482.00	91	109	N/A	N/A	N/A	#VALUE!	Clients Request	Removed and Recoated	N/A
37	NA	P008	Manufacturing Defect	BM	External	0.600	0.686	86.00	1536.00	1574.00	346	355	N/A	N/A	N/A	#VALUE!	Clients Request	Removed and Recoated	N/A
38	NA	P008	Manufacturing Defect	BM	External	0.400	0.500	100.00	445.00	495.00	100	112	N/A	N/A	N/A	#VALUE!	Clients Request	Removed and Recoated	N/A
39	NA	P008	Manufacturing Defect	BM	External	0	0.060	60.00	1354.50	1399.50	306	316	N/A	N/A	N/A	#VALUE!	Clients Request	Removed and Recoated	N/A
40	NA	P008	Manufacturing Defect	ВМ	External	0.400	0.472	72.00	1562.00	1592.00	352	359	N/A	N/A	N/A	#VALUE!	Clients Request	Removed and Recoated	N/A

Defects	

Filed: 2022-05-26 EB-2022-0003 Exhibit I.PP.6 Attachment 5



Pipeline Integrity Field Report

NDE Vendor: TEAM Industrial Services Inc.

Date: Monday, December 8, 2014

Page 33 of 34 Line: NPS 20 Kipling- Oshawa Line

Target Feature: EML - A012 + A013

Girth Weld: P008

Grind Assessment

Grind Feature Number	Corresponding Features Within Grind Area	Measured Wall Thickness Before Grinding (mm)	Measured Wall Thickness After Grinding (mm)	Calculated Grind Depth as Compared to NWT (mm)	Percent Wall Loss (%)	Relative to Girth Weld Start of Grind Repair (m)	Relative to Girth Weld End of Grind Repair (m)	Circ Start of Grind Repair (mm)	Circ End of Grind Repair (mm)	Circ Start of Grind Repair (°)	Circ End of Grind Repair (°)	Grind Length (mm)	Grind Width (mm)	KAPA Required (Y/N)	RSTRENG Results (RPR) (Case 2: 0.85 DL)	RSTRENG Results (RPR) (Case 1: Effective Area)	Type of Repair
GR1	1	8.30	7.81	0.110	5.9%	11.570	11.630	1357.50	1392.50	306.22	314.11	60.00	35.00	#REF!	#N/A	N/A	Removed and Recoated
GR2	2	8.19	8.07	>NWT	1.5%	11.450	11.510	1415.00	1445.00	319.19	325.95	60.00	30.00	#REF!	#N/A	N/A	Removed and Recoated
GR3	3	8.15	7.87	0.050	3.4%	11.180	11.260	1465.00	1525.00	330.47	344.00	80.00	60.00	#REF!	#N/A	N/A	Removed and Recoated
GR4	4	8.30	8.04	>NWT	3.1%	11.380	11.49	1445.00	1485.00	325.95	334.98	110.00	40.00	#REF!	#N/A	N/A	Removed and Recoated
GR5	5	8.33	7.90	0.020	5.2%	11.430	11.560	1357.50	1392.50	306.22	314.11	130.00	35.00	#REF!	#N/A	N/A	Removed and Recoated
GR6	6	8.26	8.00	>NWT	3.1%	11.410	11.460	52.50	87.50	11.84	19.74	50.00	35.00	#REF!	#N/A	N/A	Removed and Recoated
GR7	7	8.16	8.04	>NWT	1.5%	11.300	11.600	160.00	200.00	36.09	45.11	300.00	40.00	#REF!	#N/A	N/A	Removed and Recoated
GR8	8	9.50	7.94	>NWT	16.4%	11.020	11.190	0	560.00		126.32	170.00	2155.93	#REF!	#N/A	N/A	Removed and Recoated
GR9	9	8.10	7.80	0.120	3.7%	9.800	10.950	505.00	635.00	113.91	143.24	1150.00	130.00	#REF!	#N/A	N/A	Removed and Recoated
GR10	10	8.25	8.01	>NWT	2.9%	10.520	10.620	212.50	267.50	47.93	60.34	100.00	55.00	#REF!	#N/A	N/A	Removed and Recoated
GR11	11	8.10	7.75	0.170	4.3%	10.080	10.500	0	200.00		45.11	420.00	1795.93	#REF!	#N/A	N/A	Removed and Recoated
GR12	12	8.21	7.88	0.040	4.0%	9.850	9.900	1030.00	1060.00	232.34	239.11	50.00	30.00	#REF!	#N/A	N/A	Removed and Recoated
GR13	13	8.10	7.67	0.250	5.3%	9.860	9.900	1470.00	1510.00	331.59	340.62	40.00	40.00	#REF!	#N/A	N/A	Removed and Recoated
GR14	14	8.24	8.07	>NWT	2.1%	9.800	9.880	1030.00	1060.00	232.34	239.11	80.00	30.00	#REF!	#N/A	N/A	Removed and Recoated
GR15	15	8.20	7.80	0.120	4.9%	9.680	9.740	1030.00	1060.00	232.34	239.11	60.00	30.00	#REF!	#N/A	N/A	Removed and Recoated
GR16	16	7.97	7.57	0.350	5.0%	9.750	9.830	465.00	515.00	104.89	116.17	80.00	50.00	#REF!	#N/A	N/A	Removed and Recoated
GR17	17	8.00	7.49	0.430	6.4%	9.220	9.540	427.50	492.50	96.43	111.10	320.00	65.00	#REF!	#N/A	N/A	Removed and Recoated
GR18	18	8.26	7.26	0.660	12.1%	9.380	9.440	1345.00	1375.00	303.40	310.16	60.00	30.00	#REF!	#N/A	N/A	Removed and Recoated
GR19	19	8.19	7.93	>NWT	3.2%	9.130	9.180	1270.00	1300.00	286.48	293.25	50.00	30.00	#REF!	#N/A	N/A	Removed and Recoated
GR20	20	7.97	7.68	0.240	3.6%	8.950	8.030	180.00	220.00	40.60	49.63	-920.00	40.00	#REF!	#N/A	N/A	Removed and Recoated
GR21	21	7.80	7.59	0.330	2.7%	8.800	8.830	525.00	555.00	118.43	125.19	30.00	30.00	#REF!	#N/A	N/A	Removed and Recoated
GR22	22	7.93	7.51	0.410	5.3%	8.710	8.750	417.50	442.50	94.18	99.82	40.00	25.00	#REF!	#N/A	N/A	Removed and Recoated
GR23	23	8.00	7.67	0.250	4.1%	8.350	8.480	425.00	475.00	95.87	107.15	130.00	50.00	#REF!	#N/A	N/A	Removed and Recoated
GR24	24	7.80	7.64	0.280	2.1%	7.160	7.430	60.00	180.00	13.53	40.60	270.00	120.00	#REF!	#N/A	N/A	Removed and Recoated
GR25	25	8.10	7.58	0.340	6.4%	5.910	5.980	415.00	445.00	93.61	100.38	70.00	30.00	#REF!	#N/A	N/A	Removed and Recoated

Grind Area Comments

Note: Feature #1 Circ start is CW, all other circumferential start and end are CCW. Nominal wall thickness: 7.92

Filed: 2022-05-26 EB-2022-0003 Exhibit I.PP.6



Pipeline Integrity Field Report

NDE Vendor: TEAM Industrial Services Inc.

Date: Monday, December 8, 2014

Attachment 5 Page 34 of 34 Line: NPS 20 Kipling- Oshawa Line

Target Feature: EML - A012 + A013

Girth Weld: P008

Grind Assessment

Grind Feature Number	Corresponding Features Within Grind Area	Measured Wall Thickness Before Grinding (mm)	Measured Wall Thickness After Grinding (mm)	an Compared	Percent Wall Loss (%)	Relative to Girth Weld Start of Grind Repair (m)	Relative to Girth Weld End of Grind Repair (m)	Circ Start of Grind Repair (mm)	Circ End of Grind Repair (mm)	Circ Start of Grind Repair (°)	Circ End of Grind Repair (°)	Grind Length (mm)	Grind Width (mm)	KAPA Required (Y/N)	RSTRENG Results (RPR) (Case 2: 0.85 DL)	RSTRENG Results (RPR) (Case 1: Effective Area)	Type of Repair
GRD26	26	8.03	7.70	0.220	4.1%	4.510	4.570	450.00	490.00	101.51	110.53	60.00	40.00	#REF!	#N/A	N/A	Removed and Recoated
GRD27	27	7.90	7.57	0.350	4.2%	4.440	4.500	47.50	72.50	10.71	16.35	60.00	25.00	#REF!	#N/A	N/A	Removed and Recoated
GRD28	28	7.80	7.60	0.320	2.6%	3.700	4.330	0	450.00		101.51	630.00	2045.93	#REF!	#N/A	N/A	Removed and Recoated
GRD29	29	7.97	7.50	0.420	5.9%	4.00	4.04	412.50	447.50	93.05	100.94	40.00	35.00	#REF!	#N/A	N/A	Removed and Recoated
GRD30	30	7.93	7.60	0.320	4.2%	3.75	3.81	410.00	450.00	92.49	101.51	60.00	40.00	#REF!	#N/A	N/A	Removed and Recoated
GRD31	31	7.91	7.29	0.630	7.8%	3.06	3.27	175.00	345.00	39.48	77.82	210.00	170.00	#REF!	#N/A	N/A	Removed and Recoated
GRD32	32	7.91	7.35	0.570	7.1%	2.98	3.05	405.00	455.00	91.36	102.64	70.00	50.00	#REF!	#N/A	N/A	Removed and Recoated
GRD33	33	7.99	7.75	0.170	3.0%	2.40	2.55	1085.00	1205.00	244.75	271.82	150.00	120.00	#REF!	#N/A	N/A	Removed and Recoated
GRD34	34	8.20	7.84	0.080	4.4%	2.15	2.25	900.00	950.00	203.02	214.30	100.00	50.00	#REF!	#N/A	N/A	Removed and Recoated
GRD35	35	7.95	7.67	0.250	3.5%	0.67	0.83	1175.00	1235.00	265.05	278.58	160.00	60.00	#REF!	#N/A	N/A	Removed and Recoated
GRD36	36	7.86	7.52	0.400	4.3%	0.67	0.83	417.50	462.50	94.18	104.33	160.00	45.00	#REF!	#N/A	N/A	Removed and Recoated
GRD37	37	7.90	7.61	0.310	3.7%	0.60	0.69	1545.00	1575.00	348.51	355.28	90.00	30.00	#REF!	#N/A	N/A	Removed and Recoated
GRD38	38	8.12	7.93	>NWT	2.3%	0.34	0.40	467.50	492.50	105.46	111.10	60.00	25.00	#REF!	#N/A	N/A	Removed and Recoated
GRD39	39	7.60	7.43	0.490	2.2%	0.01	0.06	1340.00	1390.00	302.27	313.55	55.00	50.00	#REF!	#N/A	N/A	Removed and Recoated
GRD40	40	7.91	7.45	0.470	5.8%	0.40	0.48	-17.50	17.50	-3.95	3.95	80.00	35.00	#REF!	#N/A	N/A	Removed and Recoated
GRD41	41	7.90	7.45	0.470	0.06	-0.63	-0.93	1440.00	6.00	324.83	1.35	-308.00	161.93	#REF!	#N/A	N/A	Removed and Recoated
GRD42	42	7.90	7.26	0.660	0.08	-0.94	-1.23	1400.00	1568.00	315.80	353.70	-284.00	168.00	#REF!	#N/A	N/A	Removed and Recoated

Grind Area Comments

Note: Feature #1 Circ start is CW, all other circumferential start and end are CCW. Nominal wall thickness: 7.92 NOTE: Feature 41 and 42 were recorded and grinded december 8 from the first exposed pipe section.

Filed: 2020-10-13, EB-2020-0198, Exhibit B, Tab 1, Schedule 1, Attachment 6, Page 1 of 10 Filed: 2022-05-26

EB-2022-0003 Exhibit I.PP.6 Attachment 6 Page 1 of 10



Stantec Consulting Ltd.
300 - 675 Cochrane Drive West Tower
Markham ON L3R 0B8
Tel: (905) 944-7777
Fax: (905) 474-9889

March 20, 2017 File: 1609-50966

Attention: Mr. Byron Madrid Manager, Asset Management Enbridge Gas Distribution Inc. 101 Honda Blvd. Markham, ON L6C 0M6

Reference: Structural Assessment and Probability of Failure Calculations for Enbridge Gas Pipe, Keating Railway Bridge, Toronto, ON

Dear Byron,

Stantec Consulting Ltd. (Stantec) was retained by Enbridge Gas Distribution Inc. (EGD) to conduct a structural assessment and probability of failure calculations for a 20-inch Enbridge natural gas pipeline located on the Keating Railway Bridge across the Don River.

1 BACKGROUND

The Keating railway bridge is located at Mile 0.27 of the Toronto Harbour Spur Line. The bridge crosses the Don River immediately north of the Gardiner Expressway and Lake Shore Boulevard (located beneath the Expressway). It is located west of the Don Roadway, just east of the overhead ramp carrying traffic from the Gardiner Expressway eastbound to the Don Valley Parkway northbound, and 20 m downstream (i.e. south) of the pedestrian bridge that carries the Lower Don River Recreational Trail over the river.

A 20-inch steel natural gas pipeline is attached to the north face of the bridge and it continues below ground at both ends of the bridge. A metal utility duct is located between the gas pipe and the bridge (**Figures 1** and **2**). The pipeline is supported by three metal saddle supports. Two saddle supports are attached to the left and right bridge abutment. The middle saddle support is located on the bridge's centre pier and includes a hold down bracket to counter buoyancy.

The Keating Railway bridge is owned by CN, it has a 40 m span and a 7 m wide deck. The bridge has withstood numerous flooding events through its life, including Hurricane Hazel in October 1954. Hurricane Hazel was later defined as the Regulatory (or Regional) flood for the Toronto Region and Southwest Ontario.



Reference: Structural Assessment and Probability of Failure Calculations for Enbridge Gas Pipe, Keating Railway Bridge, Toronto, ON



Figure 1. Keating Railway Bridge (from left bank)



Figure 2. Keating Railway Bridge (from pedestrian bridge looking downstream)

Design with community in mind



Reference: Structural Assessment and Probability of Failure Calculations for Enbridge Gas Pipe, Keating Railway Bridge, Toronto, ON

Bridge and pipe elevations were estimated based on AECOM preliminary drawings dated November 1, 2016 (**Figure 3**). According to these drawings the pipe invert has an elevation of approximately 78.32 m, the bottom of the hydro utility duct has an elevation of 77.97 m.

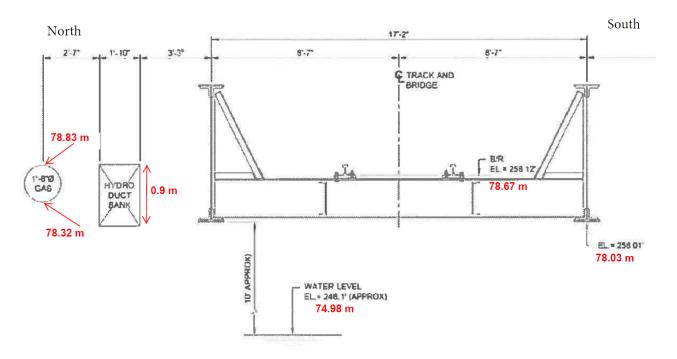


Figure 3. Bridge cross-section (AECOM 2016)

2 HYDRAULIC ASSESSMENT

The hydraulic assessment incorporated the results of hydraulic modeling, stream flow pressure calculations, ice pressure force estimates and probability of selected flood scenarios.

Hydraulic modeling was performed by TRCA using the Delft model for the Lower Don. It is the most up to date hydraulic model for the study area. The model was built as a part of the Environmental Assessment for the Don Mouth Naturalization and Port Lands Flood Protection project. The recent flood relief structures of the Lower Don were incorporated into the model. Modeling results were provided to EGD in a TRCA email of March 13, 2017 and presented in **Table 1**.

EB-2022-00-26 EB-2022-0003 Exhibit I.PP.6 Attachment 6 Page 4 of 10

Reference: Structural Assessment and Probability of Failure Calculations for Enbridge Gas Pipe, Keating Railway Bridge, Toronto, ON

Table 1. Hydraulic Modeling Results at Keating Railway Bridge (TRCA 2017)

Period	Flood Elevation (masl)	Flow (cms)	Velocity (m/s)
2 Year	75.24	169.60	2.11
5 Year	75.24	241.38	2.94
10 Year	75.48	292.60	3.14
25 Year	75.90	370.50	3.40
50 Year	76.19	428.47	3.57
100 Year	76.48	487.90	3.73
350 Year	76.88	572.73	3.93
Regional	78.40	1,346.46	5.11

Hydraulic modeling results indicate that the bridge bottom chord (elevation 78.03 m) will not be submerged during any design flood event except the Regulatory flood. The pipe will be submerged by 0.08 m during the Regulatory flood.

2.1 STREAM FLOW PRESSURE

Stream currents produce hydraulic forces acting on the pipe located in moving water. These forces produce pressure against the submerged structure and are computed as a function of stream velocity (Equation 1). The stream flow pressure computed by Equation 1 applied to the area of the substructure over the estimated stream depth. Although stream velocity varies with depth, a constant velocity for the full depth provides sufficiently accurate results (AASHTO 2005).

Both average and maximum pressures are estimated, however maximum pressures are used for the design loading and structural assessments. Hydraulic loads are calculated assuming a seconddegree parabolic velocity distribution and thus a triangular pressure distribution using the following equation:

$$P_{avg} = K(V_{avg})^2$$
 Equation 1

Where:

 P_{avg} = average stream pressure in Pa; V_{avg} = average water velocity in m/s; and

K = a constant, being 360 for metric units for circular shaped piers and structures.

Stream flow pressure is assumed to be triangular in distribution with maximum pressure located at the water surface elevation and zero pressure located at the flow line. Maximum pressure (P_{max}) is computed using Equation 2:

$$P_{max} = 2 (P_{avg})$$
 Equation 2

It was assumed that the stream flow pressure acting on the superstructure is P_{max} with a uniform distribution (AASHTO 2005). **Table 2** presents the P_{max} stream flow pressure on the pipe for the Regulatory flood.

EB-2022-00-20 EB-2022-0003 Exhibit I.PP.6 Attachment 6 Page 5 of 10

Reference: Structural Assessment and Probability of Failure Calculations for Enbridge Gas Pipe, Keating Railway Bridge, Toronto, ON

Table 2. Hydraulic Pressures and Forces

Flooding Event	Water Average Surface Water Elevation Velocity (masl) (m/s)		Average Stream Flow Pressure (Pavg) (kPa)	Maximum Stream Flow Pressure (P _{max}) (kPa)	Dynamic Horizontal Ice Forces (F) (kN)	
Regulatory Flood	78.4	5.11	1.84	3.679	16,800	

Notes:

- 1. Water surface elevations and average water velocities are taken from TRCA, 2017
- 2. Ice contact width is 40 m for the Regulatory event

2.2 ICE PRESSURE FORCES

Factors affecting horizontal dynamic ice force include the angular inclination and area of the exposed structure and ice pressure. Dynamic force of floating ice sheets and floes striking the structure were calculated using Equation 3:

$$F = C_n ptw$$
 Equation 3

Where:

F = horizontal ice force on the pier, pipe or superstructure;

C_n = nose inclination coefficient (1.00 for angles of 0-15° from vertical);

- = ice pressure (MPa), 1.4 MPa based on assumption that ice break up occurs at melting temperatures, but the ice moves in large pieces and is internally sound;
- t = thickness of ice in contact with pier or superstructures (mm) assumed to be 300 mm;
- w = width of pier, pipe or superstructure at the level of ice action (mm).

Ice pressure forces for the Regulatory flood are presented in **Table 2**.

3 FLOOD SCENARIOS

Elevation of the bottom chord of the bridge is 78.03 m, elevation of the pipe invert is approximately 78.32 m. The 350-year flood elevation is 76.88 m and the Regulatory flood elevation is 78.40 m. Based of hydraulic modeling the pipe becomes submerged by 8 cm (not accounting for backwater or debris jamming) during the Regulatory flood.

The Regulatory flood (Hurricane Hazel in October of 1954) does not have an assigned return period. For the purposes of this study the return period of the Regulatory flood was estimated using

Filed: 2020-10-13, EB-2020-0198, Exhibit B, Tab 1, Schedule 1, Attachment 6, Page 6 of 10 Filed: 2022-05-26



EB-2022-0003 Exhibit I.PP.6 Attachment 6 Page 6 of 10

Reference: Structural Assessment and Probability of Failure Calculations for Enbridge Gas Pipe, Keating Railway Bridge, Toronto, ON

the East Humber Station data and various probability distributions. The return period of the Regulatory flood was found to be between 750 years (using Log Pearson III) and 10,000 years (using Normal distribution) depending on the fitting probability distribution used. In this study, for risk calculation purposes, a conservative scenario assumes a 750-year return period of the Regulatory flood. A non-conservative scenario assumes a 10,000-year return period of the Regulatory flood.

There are no available, long term data on ice cover and ice jam conditions for the Don River. Historical data since 1822 exist on ice-in and ice-out dates for Toronto Harbor. They show that typical ice-in dates are in late December and ice out dates for the Harbor are in late March. Ice conditions with ice thickness of 0.3 m and ice jams were assumed to have an approximate probability of occurring in the Don River in 1 in 5 winters. The assumption is based on sparse historical information of 40 extreme winter events for the last 200 years. The ice can only hit the pipe during the water elevation which corresponds to the Regulatory flood or extreme flooding events where debris and ice jamming may cause backwater conditions at the bridge. However, ice conditions occurring coincident with the Regulatory flood (tropical depression storm) are improbable due to different seasonality of occurrence and therefore, was not evaluated.

The Regulatory event is typically accompanied by a large number of floating debris, trees, branches, tree stumps, etc. If these materials directly hit the pipeline they can damage it. Therefore, it was assumed that at the Regulatory flood event the pipe can fail due to direct impact of large debris carried by the river.

4 STRUCTURAL CONSIDERATION

Based on visual observations the bridge and its abutments show no evident signs of structural deterioration or fatigue. The metal utility duct which is located between the gas pipe and the bridge was replaced in 2014. Based on visual observations the three metal saddle supports and the central hold down bracket are in good condition and the pipe can satisfactory withstand normal loading (i.e. dead, live, wind and snow loads).

The Don River upstream and downstream of the bridge is channelized. Both banks are protected by vertical concrete walls. No signs of erosion around the bridge or abutment deterioration were observed.

5 PUBLIC SAFETY

The gas pipe is supported by a saddle support on the left and right embankment. Approximately 2.5 m from the supports the pipe extends underground at a 90° angle on the left bank and at a 45° angle on the right bank (**Figures 4** and **5**). The on-land portion of the pipe is not protected from large debris which can float at high water levels or from the public which can climb the pipe to cross the bridge.

It is recommended that a metal fence was installed around the on-land portion of the pipe, similar to the fence which protects the utility duct. The fence will protect the pipe from large debris which the river can carry, provide public safety and prevent unauthorized access.



Reference: Structural Assessment and Probability of Failure Calculations for Enbridge Gas Pipe, Keating Railway Bridge, Toronto, ON



Figure 4. Right Bank



Figure 5. Left Bank



Reference: Structural Assessment and Probability of Failure Calculations for Enbridge Gas Pipe, Keating Railway Bridge, Toronto, ON

6 PROBABILITY OF FAILURE

It is estimated that the Regulatory event that carries large debris and trees can potentially hit the pipe and cause pipe destabilization and failure. Return period and Probability calculations of pipe failure for different scenarios are presented in **Tables 3**, **4** and **5**. Pipe failure was defined as any pipe movement or disintegration which can potentially lead to pipe damage.

Probability of failure calculations in *n* years was conducted using the following equation:

$$r = 1 - (1 - 1/T)^n$$

Where:

r = probability of an event being equaled or exceeded at least once in n years

T = return period, years

n = design life, years

It is recommended to use the conservative values (Table 4) of the probability of failure.

Table 3. Return Period and Probability of Regulatory Flood

Scenario		Return Period (T), years	Probability of Event (P)
1	Regulatory flood (conservative scenario)	750	0.0013
2	Regulatory flood (non-conservative scenario)	10,000	0.0001

Table 4. Probability Calculations (Conservative Scenario)

Design Life or Risk of Failure(n)	Return Period (T), years	Probability of Event (P)	Probability of Failure in n years (r)		
1 year	750	0.0013	0.0013		
25 years	750	0.0013	0.0328		
50 years	750	0.0013	0.0645		
100 years	750	0.0013	0.1249		

EB-2022-00-26 EB-2022-0003 Exhibit I.PP.6 Attachment 6 Page 9 of 10

Reference: Structural Assessment and Probability of Failure Calculations for Enbridge Gas Pipe, Keating Railway Bridge, Toronto, ON

Table 5. Probability Calculations (Non-Conservative Scenario)

Design Life or Risk of Failure(n)	Return Period (T), years	Probability of Event (P)	Probability of Failure in n years (r)		
1 year	10,000	0.0001	0.0001		
25 years	10,000	0.0001	0.0025		
50 years	10,000	0.0001	0.0049		
100 years	10,000	0.0001	0.0099		

7 CONCLUSIONS

Based on visual observations the bridge and its abutments show no evident signs of structural deterioration or fatigue. Based on visual observations three metal saddle supports and the central hold down bracket are in good conditions and the pipe can satisfactory withstand normal loading (i.e. dead, live, wind and snow loads). No signs of erosion around the bridge or abutment deterioration were observed.

Hydraulic modeling indicates that 0.08 m of the pipe will be submerged during the Regulatory flood. The Regulatory event is typically accompanied by large number of floating debris, trees, branches, tree stumps, etc. If these materials directly hit the pipeline they can damage it. Therefore, it was assumed that at the Regulatory flood event the pipe can fail due to direct impact of large debris carried by the river.

The return period of the Regulatory flood on the Don River was found to be between 750 years (conservative scenario) and 10,000 years (non-conservative scenario) depending on the fitting probability distribution used. Probability of failure calculations are presented in **Tables 4** and **5**.

It is recommended to use the conservative values (Table 4) of the probability of failure.

It is recommended that a metal fence be installed around the on-land portion of the pipe, similar to the fence which protects the utility duct. The fence will protect the pipe from large debris which the river can carry at high water levels. Also, the fence will provide public safety and prevent unauthorized access.

8 REFERENCES

AASHTO (2005) American Association of State Highway and Transportation, Highway Bridges, Article 3.18.1.

AECOM (2016) Preliminary Design Drawing S-0001. Don River Bridge, Structure Rehabilitation, Toronto Harbour Spur Mi 0.27, General Arrangement. November 1, 2016.

TRCA (2017) Email from Tony To (TRCA Acting Planner) to Jim Arnott (EGD) and Igor Iskra (Stanec) on March 13, 2017.

Filed: 2020-10-13, EB-2020-0198, Exhibit B, Tab 1, Schedule 1, Attachment 6, Page 10 of 10 Filed: 2022-05-26



EB-2022-0003 Exhibit I.PP.6 Attachment 6 Page 10 of 10

Reference: Structural Assessment and Probability of Failure Calculations for Enbridge Gas Pipe, Keating Railway Bridge, Toronto, ON

We trust this information is suitable for the purpose of this study. Please do not hesitate to contact the undersigned should you have any questions or require additional information regarding this Project.

Regards,

STANTEC CONSULTING LTD.

Igor Iskra, PhD (Eng), P.Eng. Water Resources Engineer Phone: (905) 415-6371 Fax: (905) 474-9889 Igor.Iskra@stantec.com Sheldon Smith, MES., P.Geo Senior Hydrologist Phone: (905) 415-6405 Fax: (905) 474-9889 Sheldon.Smith@stantec.com

Filed: 2022-05-26 EB-2022-0003 Exhibit I.PP.7 Page 1 of 1

ENBRIDGE GAS INC.

Answer to Interrogatory from Pollution Probe ("PP")

INTERROGATORY

Question(s):

- a) How will the proposed temporary bypass pipeline be treated from an amortization period and ratepayer cost impact?
- b) Please provide a copy of the Enbridge policy/guideline document(s) or OEB direction that sets the basis for evaluation and financial treatment of proposed temporary pipelines.
- c) Please explain how the financial treatment of the temporary bypass pipeline differs from the proposed treatment of the permanent pipeline.

Response

- a) Enbridge Gas will be treating the Temporary Bypass project costs as a capital expenditure that is necessary to facilitate the Permanent Relocation. Bypasses are commonly utilized during tie-ins for projects to avoid natural gas supply disruption. Consistent with the Company's treatment of other bypasses, the costs for the Temporary Bypass is included in the total capital cost of the Project.
- b) Enbridge Gas does not have a specific internal policy/guidance document, nor is the Company aware of OEB direction that sets the basis for evaluation and financial treatment of proposed temporary pipelines.
- c) Please see the response to part a) above.

Filed: 2022-05-26 EB-2022-0003 Exhibit I.PP.8 Page 1 of 2

ENBRIDGE GAS INC.

Answer to Interrogatory from Pollution Probe ("PP")

INTERROGATORY

Reference:

[Ex. B, Tab 1, Sch. 1, pg 2]

"There are approximately 15,000 customers within the areas primarily supplied by the NPS 20-inch natural gas main at Design Degree Day (41 Degree Day)."

Question(s):

- a) Please explain why the recently approved Lakeshore pipeline and other pipelines feeding downtown Toronto can't be leveraged instead of this pipeline section to serve these customers, particularly if gas demand will decrease in the future.
- b) What IRP alternatives were evaluated to decrease or eliminate the need for this section of pipeline.
- c) Please explain why this project was submitted to the OEB as an individual project rather than a more comprehensive plan on the future needs to provide natural gas to downtown Toronto.

Response

a) Please see Figure 2 and Figure 3 at Exhibit B, Tab 1, Schedule 1. There are no alternate sources of supply in the area, beyond those identified as alternatives in Exhibit C, Tab 1, Schedule 1, that can provide the equivalent benefit of the NPS 20 pipeline spanning the Keating Railway Bridge. There is no other viable and cost-effective alternative to the Project that meets the required timing of Waterfront Toronto. Figure 2 depicts the location of the Project in relation to Station B, the KOL and its major sources of gas supply. As shown, the section of NPS 20 HP ST natural gas main crossing the Don River on the Keating Railway Bridge forms a critical section of the Kipling Oshawa Loop ("KOL"). As shown in Figure 3, the KOL serves a large area of downtown Toronto with natural gas. The KOL is supplied from Station B feeder station in the east and from the West Mall feeder station and Lisgar

Filed: 2022-05-26 EB-2022-0003 Exhibit I.PP.8 Page 2 of 2

gate station in the west. Without this section of NPS 20 main crossing the Don River, gas supply reliability and flexibility to both the east and west side of the Don River would be significantly reduced as there would be no connection between the east and west supply feeds, and Enbridge Gas would be unable to meet all firm demands of the system during a Design Day. A list of firm contract customers located within the area of benefit served by the NPS 20 gas main is provided in Table 1 in Exhibit B, Tab 1, Schedule 1.

- b) Enbridge Gas did not consider any IRP alternatives as the Project failed one of the Binary Screening Criteria that were established in the OEB's IRP Framework. This is discussed at Exhibit C, Tab 1, Schedule 1, pages. 5-6.
- c) As outlined in Exhibit B, Tab 1, Schedule 1, the Project is driven by an immediate need to relocate an existing portion of a pipeline (i.e., Temporary Bypass completed by April 2023 and the Permanent Relocation by August 2024) that is critical to serving the current demands for natural gas for a large area of downtown Toronto.

Filed: 2022-05-26 EB-2022-0003 Exhibit I.PP.9 Page 1 of 2

ENBRIDGE GAS INC.

Answer to Interrogatory from Pollution Probe ("PP")

INTERROGATORY

Reference:

[Ex. B, Tab 1, Sch. 1, pg 7]

"The proposed Project was identified in Enbridge Gas's Asset Management Plan Addendum, which was filed within the Company's 2022 Rates Proceeding."

Question(s):

- a) Please confirm that the Enbridge Gas Asset Management Plan Addendum, which was filed within the Company's 2022 Rates Proceeding was provided for information purposes and not for OEB review and approval.
- b) Please provide all references in the Gas Asset Management Plan Addendum that relate to this project.
- c) When does Enbridge expect its Asset Management Plan Addendum to be reviewed and approved by the OEB?

Response

- a) Enbridge Gas provided the Asset Management Plan Addendum in the 2022 Rates proceeding in support its request for ICM funding as per the OEB ICM policy.¹
- b) As outlined in the footnote in Exhibit B, Tab 1, Schedule 1, page 7, the Project was referenced within the Asset Management Plan Addendum on pages 9 and 12.

¹ EB-2014-0219 Report of the OEB – New Policy Options for the Funding of Capital Investments: The Advanced Capital Module, September 18, 2014; EB-2020-0181 (2021 Rates Application – ICM), Procedural Order No. 3, February 5, 2021, P. 3.

Filed: 2022-05-26 EB-2022-0003 Exhibit I.PP.9 Page 2 of 2

c) As per the MAADs decision², Enbridge Gas is required to file an Asset Management Plan in support of its ICM request as part of the annual rates proceeding during the deferred rebasing term. The OEB does not approve the Asset Management Plan in the rates proceeding, but instead uses the information provided in the Asset Management Plan to assess the ICM request³.

² EB-2017-0306/EB-2017-0307 Decision and Order, September 17, 2018, pp. 33-34.

³ EB-2021-0148, Exhibit I.EP.2, January 21, 2022; EB-2020-0181, Procedural Order No.3, February 5, 2021, pp. 3-4

Filed: 2022-05-26 EB-2022-0003 Exhibit I.PP.10 Page 1 of 2

ENBRIDGE GAS INC.

Answer to Interrogatory from Pollution Probe ("PP")

INTERROGATORY

Reference:

[Ex. C, Tab 1, Sch. 1]

Question(s):

- a) Has Enbridge conducted any IRP analysis related to the proposed project? If yes, please provide a copy of all material.
- b) Please confirm that the IRP exemption Enbridge references would only be applicable if the OEB provides approval and funding to complete construction within three years. If incorrect, please provide the basis of the exemption.
- c) Please provide a copy of all documentation Enbridge used to assess and decide that this project should be exempt from an IRP assessment.
- d) The OEB IRP Decision (EB-2020-0091) referenced by Enbridge indicates that EGI should conduct IRP pilot projects. Please provide and update on which projects alternatives that have been identified and if any of these could be applied to the City of Toronto.

Response

- a) Please see the response at Exhibit I.PP.8 b).
- b) As part of this proceeding, and as a standard issue in all leave to construct proceedings, the OEB will assess whether Enbridge Gas has adequately considered alternatives to meeting the Project need, including IRP alternatives when applicable according to guidance from the IRP Framework (such as the application of the Binary Screening Criteria). As explained in Exhibit C, Tab 1, Schedule 1, the Project is driven by the need to relocate the existing gas main from the Keating Railway Bridge to the south side of the Lake Shore Bridge by April 30, 2023 and again to the utility corridor on the new Keating Railway Bridge in 2024.

Filed: 2022-05-26 EB-2022-0003 Exhibit I.PP.10 Page 2 of 2

- c) Enbridge Gas's assessment of the applicability of this Project for IRP assessment is fully described in Exhibit C, Tab 1, Schedule 1, pages 5 6.
- d) This question is beyond of the scope of this proceeding, which is limited to Enbridge Gas's request to the OEB for leave to construct the Project. Enbridge Gas will continue to work with the Technical Working Group to develop the pilot projects and associated IRP alternatives. Enbridge Gas will then file an application for each pilot project with the OEB for approval and implementation.

Filed: 2022-05-26 EB-2022-0003 Exhibit I.PP.11 Page 1 of 1

ENBRIDGE GAS INC.

Answer to Interrogatory from Pollution Probe ("PP")

INTERROGATORY

Reference:

[Ex. D, Tab 1, Sch. 1]

"The cost estimates set out above includes 30.0% contingency applied to all direct capital and abandonment costs to reflect the preliminary design stage of this Project."

Question(s):

- a) Please explain why the contingency costs in the project estimate are so high compared to typical Leave to Construct applications.
- b) Please provide project comparatives of contingency costs for other pipelines approved by the OEB.

Response

- a) Please see the response at Exhibit I.STAFF.3, part f).
- b) As stated in the footnote at Exhibit D, Tab 1, Schedule 1, page 2, the contingency amount for the Project is consistent with amounts calculated for the NPS 20 Replacement Cherry to Bathurst (EB-2020-0136) and the St. Laurent Ottawa North Replacement Project (EB-2020-0293). Both projects included a 30% contingency. The NPS 20 Replacement Cherry to Bathurst project was approved by the OEB on December 17, 2020.

Filed: 2022-05-26 EB-2022-0003 Exhibit I.PP.12 Page 1 of 1 Plus Attachments

ENBRIDGE GAS INC.

Answer to Interrogatory from Pollution Probe ("PP")

INTERROGATORY

Reference:

[Exhibit F, Tab 1, Schedule 1]

Question(s):

- a) Please provide any updated OPCC or permitting agency correspondence received which was not included in the application.
- b) Please provide a list of all OPCC and permitting agencies consulted and provide a column to indicate which parties have provided correspondence confirming approval and/or completed review of the project.
- c) Does Enbridge have all permits related to the wetlands and watercourse crossing for this project? If not, please provide details on the outstanding permits/approvals and when they are expected to be received.

Response

- a) Please see the OPCC correspondence log, which includes all correspondence since the February 24th filing date, at Attachment 1 to this response.
- b) Please see the list of OPCC and permitting agencies consulted for the Project at Attachment 2 to this response. Enbridge Gas is not required to request that agencies provide confirmation of approval or completed review of the Project.
- c) Please see the response at Exhibit I.STAFF.9.

NPS 20 Don River Relocation Project Stakeholder Consultation Logs - May 2022 Update Filed: 2022-05-26, EB-2022-0003, Exhibit I.PP.12, Attachment 1, Page 1 of 9

Comment Number		Stakeholder Representative Name	Method of Communication	Date of Communication	Summary of Communication	Date of Response	Summary of Response		
Government ar	Government and Agencies								
1	Transport Canada	N/A	Email (sent)	3/24/2022	Enbridge Regulatory Coordinator provided Transport Canada with Enbridge Gas' Notice of Application, the Application itself, and specific evidence (including Project Need, Alternatives and Project Description, Project Costs, Engineering and Constraints, Environmental Matters, Land Matters, Indigenous Consultation).	N/A	N/A		
2	Transport Canada - Navigation Protection Program	Cal Fenwick	Email (received)	3/24/2022	The Navigation Protection Program thanked Enbridge for the information and indicated that Enbridge must meet requirements listed in the CANADIAN NAVIGABLE WATERS ACT — DESIGNATED CLASS OF MINOR WORKS UNDER THE MINOR WORKS ORDER, Pipelines and Cables Used For Power or Telecommunication Purposes Attached to an Existing Work.	N/A	N/A		
3	Transport Canada - Environmental Assessment Program	N/A	Email (received)	4/5/2022	Transport Canada replied indicating proponents should self-assess if their project is on federal property/waterway, or if an approval or authorization is required from Transport Canada. Transport Canada also provided a summary of the most common Acts that have applied to projects in an Environmental Assessment context.	N/A	N/A		

Filed: 2022-05-26, EB-2022-0003, Exhibit I.PP.12, Attachment 1, Page 2 of 9

From: NPP ONT / PPN ONT < NPPONT-PPNONT@tc.gc.ca

Sent: Thursday, March 24, 2022 11:26 AM

To: Stephanie Allman < <u>Stephanie.Allman@enbridge.com</u>>

Subject: [External] RE: EB-2022-0003 - Enbridge Gas Inc. - NPS 20 Waterfront Relocation Pipeline

Project - Notice of Hearing

CAUTION! EXTERNAL SENDER

Were you expecting this email? TAKE A CLOSER LOOK. Is the sender legitimate? DO NOT click links or open attachments unless you are 100% sure that the email is safe.

Good morning Stephanie,

Thank you for this information. Please be sure you meet the requirements of the attached.

Regards,

Cal Fenwick

Officer | Agent

Navigation Protection Program | Programme de protection de la navigation

Transport Canada | Transports Canada 100 Front St. S., Sarnia ON N7T 2M4

Government of Canada | Gouvernement du Canada

From: Stephanie Allman <<u>Stephanie.Allman@enbridge.com</u>>

Sent: Thursday, March 24, 2022 8:38 AM

To: NPP ONT / PPN ONT < <u>NPPONT-PPNONT@tc.gc.ca</u>>; ONT Environment / Environnement ONT

<<u>EnviroOnt@tc.gc.ca</u>>

Subject: EB-2022-0003 - Enbridge Gas Inc. - NPS 20 Waterfront Relocation Pipeline Project - Notice

of Hearing

To: Transport Canada

On March 24, 2022, Enbridge Gas Inc. (Enbridge Gas) filed an application with the Ontario Energy Board (OEB) for an Order granting leave to construct a new 190 meter Nominal Pipe Size ("NPS") 20-

Filed: 2022-05-26, EB-2022-0003, Exhibit I.PP.12, Attachment 1, Page 3 of 9

inch high pressure steel temporary bypass pipeline that will replace the existing natural gas pipeline located on the Keating Railway Bridge. In the second stage, Enbridge Gas Inc. will construct a new 160 meter NPS 20-inch high pressure steel pipeline that will permanently replace the temporary bypass pipeline. The existing pipeline on the Keating Railway Bridge and the temporary bypass pipeline will be decommissioned.

On March 16, 2022, the OEB issued the Notice of Hearing and the Letter of Direction for the proceeding. The OEB has directed Enbridge Gas to serve a copy of the Notice of Application, Enbridge Gas' Application and the evidence listed below on Transport Canada.

- Exhibit B-1-1 Project Need
- Exhibit C-1-1 Alternatives & Project Description
- Exhibit D-1-1 Project Costs
- Exhibit E-1-1 Engineering & Construction
- Exhibit F-1-1 Environmental Matters
- Exhibit G-1-1 Land Matters
- Exhibit H-1-1 Indigenous Consultation

Attached please find a copy of the OEB's Notice of Hearing (English and French) along with Enbridge Gas's Application (Exhibit A-2-1) and the above noted evidence as filed with the OEB for Enbridge's NPS 20 Waterfront Relocation Project. A complete paper copy of the evidence filed in this proceeding is available upon request. The evidence and environmental report can be viewed on the Enbridge Gas website by accessing the link below and navigating to "Regulatory Information".

https://www.enbridgegas.com/about-enbridge-gas/projects/nps-20-waterfront-relocation-project

The deadline to become a registered intervenor is **April 5, 2022**.

Thank you,

Stephanie Allman

Regulatory Coordinator - Regulatory Affairs

ENBRIDGE GAS INC.

TEL: 416 753-7805 | FAX: 416 495-6072 500 Consumers Road North York, Ontario M2J 1P8

enbridgegas.com

Integrity. Safety. Respect.



Transports Canada



CANADIAN NAVIGABLE WATERS ACT — DESIGNATED CLASS OF MINOR WORKS UNDER THE MINOR WORKS ORDER

Pipelines and Cables Used For Power or Telecommunication Purposes Attached to an Existing Work

Pipelines or a cable used exclusively for power or telecommunication purposes that meets the following criteria is designated as a minor work:

- a) The pipeline or cable is attached to an existing work that was approved, validly constructed or placed under the *Canadian Navigable Waters Act*; and
- b) The pipeline or cable does not increase the interference with navigation caused by the existing work.

General Requirements

Prior notifications

At least 48 hours before beginning the construction, placement, alteration, rebuilding, removal or decommissioning of a pipelines and cables used for power or telecommunication purposes attached to an existing work in, on, over, under, through or across a charted navigable waterⁱ, the owner of the work must, in writing, notify a Canadian Coast Guard Marine Communications and Traffic Services Centre of the day on which construction, placement, alteration, rebuilding, removal or decommission of the work is expected to begin. The owner must also notify the Canadian Hydrographic Service and the Canadian Coast Guard Marine Communications and Traffic Services Centre upon completion.

During the construction, placement, alteration, rebuilding, removal decommissioning, repair or maintenance of a minor work, the owner of the work must ensure:

- a) that vessels can navigate safely through or around the work site or, if navigation is interrupted by any activity related to the construction, placement, alteration, rebuilding, removal, decommission, repair or maintenance of the work, that a suitable means, such as a portage, exists to allow vessels to resume navigation upstream and downstream of the work site;
- b) that the perimeter of the work site is visible from sunset to sunrise and during periods of restricted visibility by the placement of:
 - (i) yellow flashing lights,
 - (ii) cautionary buoys with retro-reflective material, or



Filed: 2022-05-26, EB-2022-0003, Exhibit I.PP.12, Attachment 1, Page 5 of 9

- (iii) cautionary buoys with yellow flashing lights; and
- c) that any cables or pipes that are in, on, over, through or across the navigable water are not left unattended unless:
 - (i) the cable or pipe is lying on the bed of the navigable water, or
 - (ii) the cable meets the requirements of *Overhead Systems*, CAN/CSA C22.3 No. 1, as amended from time to time.

Buoys referred in the *Minor Works Order* must meet the following criteria:

- a) The part of the buoy that shows above the surface of the water is at least 15.25 cm wide and at least 30.5 cm high;
- b) The buoy, including the buoy's anchor, is constructed and maintained in a manner and with materials that ensure that it remains in position after the buoy has been anchored; and
- c) The buoy complies with the requirements set out in the section entitled "Floating Aids to Navigation (Buoys)" of TP 968, entitled *Canadian Aids to Navigation System* and published by the Canadian Coast Guard, as amended from time to time.

Contact the Navigation Protection Program (NPP) office in your region with any questions or concerns you may have: https://tc.canada.ca/en/marine/contact-navigation-protection-program-receiver-wreck.

¹ Charted navigable water means navigable waters for which nautical charts are produced by the Canadian Hydrographic Service or the National Oceanic and Atmospheric Administration of the United States.

Filed: 2022-05-26, EB-2022-0003, Exhibit I.PP.12, Attachment 1, Page 6 of 9

From: ONT Environment / Environnement ONT < EnviroOnt@tc.gc.ca>

Sent: Tuesday, April 5, 2022 1:48 PM

To: Stephanie Allman < Stephanie.Allman@enbridge.com>

Subject: [External] EB-2022-0003 - Enbridge Gas Inc. - NPS 20 Waterfront Relocation Pipeline Project

- Notice of Hearing

CAUTION! EXTERNAL SENDER

Were you expecting this email? TAKE A CLOSER LOOK. Is the sender legitimate? DO NOT click links or open attachments unless you are 100% sure that the email is safe. Greetings,

Thank you for your correspondence.

Please note Transport Canada **does not** require receipt of all individual or Class EA related notifications. We are requesting project proponents self-assess if their project:

- 1. Will interact with a federal property and/or waterway by reviewing the Directory of Federal Real Property, available at at www.tbs-sct.gc.ca/dfrp-rbif/; and
- 2. Will require approval and/or authorization under any Acts administered by Transport Canada* available at http://www.tc.gc.ca/eng/acts-regulations/menu.htm.

Projects that will occur on federal property prior to exercising a power, performing a function or duty in relation to that project, will be subject to a determination of the likelihood of significant adverse environmental effects, per Section 82 of the *Impact Assessment Act, 2019*.

If the aforementioned does not apply, the Environmental Assessment program should not be included in any further correspondence and future notifications will not receive a response. If there is a role under the program, correspondence should be forwarded *electronically* to: EnviroOnt@tc.gc.ca with a **brief description of Transport Canada's expected role**.

- *Below is a summary of the most common Acts that have applied to projects in an Environmental Assessment context:
 - **Canadian Navigable Waters Act (CNWA)** the Act applies primarily to works constructed or placed in, on, over, under, through, or across navigable waters set out under the Act. The

Navigation Protection Program administers the CNWA through the review and authorization of works affecting navigable waters. Information about the Program, CNWA and approval process is available at: http://www.tc.gc.ca/eng/programs-621.html. Enquiries can be directed to NPPONT@tc.gc.ca or by calling (519) 383-1863.

- Railway Safety Act (RSA) the Act provides the regulatory framework for railway safety, security, and some of the environmental impacts of railway operations in Canada. The Rail Safety Program develops and enforces regulations, rules, standards and procedures governing safe railway operations. Additional information about the Program is available at: https://www.tc.gc.ca/eng/railsafety/menu.htm. Enquiries can be directed to RailSafety@tc.gc.ca or by calling (613) 998-2985.
- Transportation of Dangerous Goods Act (TDGA) the transportation of dangerous goods by air, marine, rail and road is regulated under the TDGA. Transport Canada, based on risks, develops safety standards and regulations, provides oversight and gives expert advice on dangerous goods to promote public safety. Additional information about the transportation of dangerous goods is available at: https://www.tc.gc.ca/eng/tdg/safety-menu.htm. Enquiries can be directed to tDG-TMDOntario@tc.gc.ca or by calling (416) 973-1868.
- Aeronautics Act Transport Canada has sole jurisdiction over aeronautics, which includes aerodromes and all related buildings or services used for aviation purposes. Aviation safety in Canada is regulated under this Act and the Canadian Aviation Regulations (CARs). Elevated Structures, such as wind turbines and communication towers, would be examples of projects that must be assessed for lighting and marking requirements in accordance with the CARs. Transport Canada also has an interest in projects that have the potential to cause interference between wildlife and aviation activities. One example would be waste facilities, which may attract birds into commercial and recreational flight paths. The Land Use In The Vicinity of Aerodromes publication recommends guidelines for and uses in the vicinity of aerodromes, available at: https://www.tc.gc.ca/eng/civilaviation/publications/tp1247-menu-1418.htm. Enquires can be directed to tc.aviationservicesont-servicesaviationont.tc@tc.gc.ca or by calling 1 (800) 305-2059 / (416) 952-0230.

Please advise if additional information is needed.

Thank you,

Environmental Assessment Program, Ontario Region

Transport Canada / Government of Canada / 4900 Yonge St., Toronto, ON M2N 6A5 EnviroOnt@tc.gc.ca / Facsimile : (416) 952-0514 / TTY: 1-888-675-6863

Programme d'évaluation environnementale, Région de l'Ontario

Transports Canada / Gouvernement du Canada / 4900, rue Yonge, Toronto, ON, M2N 6A5 EnviroOnt@tc.gc.ca / télécopieur: (416) 952-0514

Filed: 2022-05-26, EB-2022-0003, Exhibit I.PP.12, Attachment 1, Page 8 of 9

From: Stephanie Allman < Stephanie.Allman@enbridge.com>

Sent: Thursday, March 24, 2022 8:38 AM

To: NPP ONT / PPN ONT < <u>NPPONT-PPNONT@tc.gc.ca</u>>; ONT Environment / Environnement ONT

<<u>EnviroOnt@tc.gc.ca</u>>

Subject: EB-2022-0003 - Enbridge Gas Inc. - NPS 20 Waterfront Relocation Pipeline Project - Notice

of Hearing

To: Transport Canada

On March 24, 2022, Enbridge Gas Inc. (Enbridge Gas) filed an application with the Ontario Energy Board (OEB) for an Order granting leave to construct a new 190 meter Nominal Pipe Size ("NPS") 20-inch high pressure steel temporary bypass pipeline that will replace the existing natural gas pipeline located on the Keating Railway Bridge. In the second stage, Enbridge Gas Inc. will construct a new 160 meter NPS 20-inch high pressure steel pipeline that will permanently replace the temporary bypass pipeline. The existing pipeline on the Keating Railway Bridge and the temporary bypass pipeline will be decommissioned.

On March 16, 2022, the OEB issued the Notice of Hearing and the Letter of Direction for the proceeding. The OEB has directed Enbridge Gas to serve a copy of the Notice of Application, Enbridge Gas' Application and the evidence listed below on Transport Canada.

- Exhibit B-1-1 Project Need
- Exhibit C-1-1 Alternatives & Project Description
- Exhibit D-1-1 Project Costs
- Exhibit E-1-1 Engineering & Construction
- Exhibit F-1-1 Environmental Matters
- Exhibit G-1-1 Land Matters
- Exhibit H-1-1 Indigenous Consultation

Attached please find a copy of the OEB's Notice of Hearing (English and French) along with Enbridge Gas's Application (Exhibit A-2-1) and the above noted evidence as filed with the OEB for Enbridge's NPS 20 Waterfront Relocation Project. A complete paper copy of the evidence filed in this proceeding is available upon request. The evidence and environmental report can be viewed on the Enbridge Gas website by accessing the link below and navigating to "Regulatory Information".

https://www.enbridgegas.com/about-enbridge-gas/projects/nps-20-waterfront-relocation-project

The deadline to become a registered intervenor is **April 5, 2022**.

Thank you,

Stephanie Allman

Regulatory Coordinator - Regulatory Affairs

ENBRIDGE GAS INC.

Filed: 2022-05-26, EB-2022-0003, Exhibit I.PP.12, Attachment 1, Page 9 of 9

TEL: 416 753-7805 | FAX: 416 495-6072 500 Consumers Road North York, Ontario M2J 1P8

<u>enbridgegas.com</u> Integrity. Safety. Respect.

Filed: 2022-05-26, EB-2022-0003, Exhibit I.PP.12, Attachment 2, Page 1 of 3

FIRST_NAME	SURNAME	ORGANIZATION	DEPARTMENT	POSITION	ADDRESS	CITY_TOWN	POSTAL CODE	TELEPHONE	FAX E	: MAIL	AGENCY RESPONDED TO CONSULTATION
Bryan	Bowen	City of Toronto	City Planning	Waterfront Project Manager	100 Queen Street West, 12th Floor, East Tower	Toronto, ON	M5H 2N2	416-338-4842	t	oryan.bowen@toronto.ca	x
Carly	Bowman	City of Toronto	City Planning	Manager (East Section)	Toronto City Hall, 100 Queen Street West, 18th Floor, East Tower	Toronto, ON	M5H 2N2	416-338-3788	416-392-1330	Carly.Bowman@toronto.ca	х
Michael	D'Andrea	City of Toronto	Engineering and Construction Services	Chief Engineer and Executive Director	Toronto City Hall, 100 Queen Street West, 24th Floor East	Toronto, ON	M5H 2N2	416-392-8256	r	nichael.dandrea@toronto.ca	x
Luis	De Jesus	City of Toronto	Engineering & Construction Services	Senior Manager (Design & Construction, Transportation Infrastructure, Local Roads)	55 John Street, 16th Floor, Metro Hall	Toronto, ON	M5V 3C6	416-392-6935	416-392-6279	uis.dejesus@toronto.ca	х
John	Elvidge	City of Toronto	City Clerk's Office	City Clerk	Toronto City Hall, 100 Queen Street West, 13th Floor West	Toronto, ON	M5H 2N2	416-392-8641	c	lerk@toronto.ca	x
Paula	Fletcher	City of Toronto	City Council Office	Councillor - Ward 14 Toronto - Danforth	Toronto City Hall, 100 Queen Street West, Suite C44	Toronto, ON	M5H 2N2	416-392-4060	416-397-5200	ouncillor_fletcher@toronto.ca	x
Easton	Gordon	City of Toronto	Engineering and Construction Services	Senior Manager	55 John Street, Floor 24, Metro Hall	Toronto, ON	M5V 3C6	416-392-5242	416-392-6279 E	aston.Gordon@toronto.ca	х
Barbara	Gray	City of Toronto	Transportation Services	General Manager	Toronto City Hall, 100 Queen Street West, 24th Floor East	Toronto, ON	M2N 5V7	416-392-8431	416-696-3743 E	Barbara.Gray@toronto.ca	x
Suzanne	Hajdu	City of Toronto	Parks, Forestry & Recreation	Senior Project Coordinator (North District)	55 John Street, Floor 24, Metro Hall	Toronto, ON	M5V 3C6	416-392-3930	5	Suzanne.Hajdu@toronto.ca	x
Anthony	Kittel	City of Toronto	City Planning	Project Manager (East Section)	Toronto City Hall, 100 Queen Street West, 18th Floor, East Tower	Toronto, ON	M5H 2N2	416-392-0758	416-392-1330 A	Anthony.Kittel@toronto.ca	x
Marc	Kramer	City of Toronto	Parks, Forestry & Recreation	Project Coordinator, Landscape Architects	55 John Street, Floor 24, Metro Hall	Toronto, ON	M5V 3C6	416-392-7438	N	Marc.Kramer@toronto.ca	x
Gregg	Lintern	City of Toronto	City Planning	Chief Planner & Executive Director	Toronto City Hall, 100 Queen Street West, 12th Floor, East Tower	Toronto, ON	M5H 2N2	416-392-8772		Gregg.Lintern@toronto.ca	х
Patrick	Matozzo	City of Toronto	Corporate Real Estate Management	Executive Director	55 John Street, Floor 2, Metro Hall	Toronto, ON	M5V 3C6	416-392-9158	F	atrick.matozzo@toronto.ca	х
Robert	Mayberry	City of Toronto	Design & Construction - Major Infrastructure - Don & Central Waterfront Project	Senior Project Manager	55 John Street, 7th Floor, Metro Hall	Toronto, ON	M5V 3C6	416-392-4061	416-392-3300 r	mayber@toronto.ca	х
Sylvia	Mullaste	City of Toronto	Toronto & East York Committee of Adjustment	Senior Planner, Wards 4,9,10,11,12,13,14,19	Toronto City Hall, 100 Queen Street West, 1st Floor, West Tower	Toronto, ON	M5H 2N2	416-397-4078	416-392-0580	Sylvia.Mullaste@toronto.ca	х
Chris	Murray	City of Toronto	City Manager's Office	City Manager	Toronto City Hall, 100 Queen Street West, 4th Floor, East Tower	Toronto, ON	M5H 2N2	416-392-8673	t	alktocitymanager@toronto.ca	х
Frank	Quarisa	City of Toronto	Toronto Water	Wastewater Treatment Director	Metro Hall, 18th Floor, 55 John Street	Toronto, ON	M5V 3C6	416-392-8230	416-338-9000	Fquaris@toronto.ca	x
Janie	Romoff	City of Toronto	Parks, Forestry & Recreation	General Manager	Toronto City Hall, 100 Queen Street West, 4th Floor West	Toronto, ON	M5H 2N2	416-392-8182	416-392-8565 p	arks@toronto.ca	x
Leila	Valenzuela	City of Toronto	Corporate Real Estate Management	Metrolinx RER	55 John Street, Floor 2, Metro Hall	Toronto, ON	M5V 3C6	416-392-7174	416-392-1880	eila.valenzuela@toronto.ca	x
Irina	Vasile	City of Toronto	Toronto Water	Senior Engineer	545 Commissioners St.	Toronto, ON	M4M 1A5	416-392-8236	i	rina.vasile@toronto.ca	x
Derek	Waltho	City of Toronto	City Planning	Senior Planner (Acting) - Downtown Section	Toronto City Hall, 100 Queen Street West, 18th Floor, East Tower	Toronto, ON	M5H 2N2	416-392-0412		Derek.Waltho@toronto.ca	x
Doodnauth	Sharma	City of Toronto	Engineering & Construction Services	Senior Project Manager	Metro Hall, 20th Floor, 55 John Street	Toronto, ON	M5V 3C6	416-397-0784	416-392-5418	sharma@toronto.ca	x
Renee	Afoom-Boateng	Toronto and Region Conservation Authority	Environmental Assessment Planning	Senior Planner	101 Exchange Avenue	Concord, ON	L4K 5R6	416-661-6600 ext. 5714	r	afoom-boateng@trca.on.ca	×
Robert	Chan	Toronto and Region Conservation Authority	Capital Projects	Project Engineer	101 Exchange Avenue	Concord, ON	L4K 5R6	416-661-6600 ext. 5728	r	chan@trca.on.ca	×
Brandon	Hester	Toronto and Region Conservation Authority	Property and Risk Management	Senior Property Agent	101 Exchange Avenue	Concord, ON	L4K 5R6		Ŀ	hester@trca.on.ca	×
Sharon	Lingertat	Toronto and Region Conservation Authority	Infrastructure Planning and Permits	Senior Manager	101 Exchange Avenue	Concord, ON	L4K 5R6	416-661-6600 ext. 5714	s	haron.lingertat@trca.ca	x
Laura	Nelson	Toronto and Region Conservation Authority	Planning, Greenspace and Communication	Senior Director	101 Exchange Avenue	Concord, ON	L4K 5R6		1	nelson@trca.on.ca	×
Daniel	Pina	Toronto and Region Conservation Authority	Toronto-Downtown, East York, Etobicoke-York	Planner I	5 Shoreham Drive	Toronto, ON	M3N 1S4		c	pina@trca.on.ca	×
Meg	St. John	Toronto and Region Conservation Authority		Senior Project Manager	101 Exchange Avenue	Vaughan, ON	L4K 5R6		r	neg.stjohn@trca.on.ca	×

Filed: 2022-05-26, EB-2022-0003, Exhibit I.PP.12, Attachment 2, Page 2 of 3

FIRST_NAME	SURNAME	ORGANIZATION	DEPARTMENT	POSITION	ADDRESS	CITY_TOWN	POSTAL CODE	TELEPHONE	FAX	E MAIL	AGENCY RESPONDED TO CONSULTATION
Beth	Williston	Toronto and Region Conservation Authority		Associate Director, Environmental Assessment Planning	5 Shoreham Drive	Toronto, ON	M3N 1S4	416-388-7460	416-661-6898	bwilliston@trca.on.ca	х
Stefan	Linder	CN Rail	Rail Coridor Access and Control	Senior Manager	4 Welding Way	Vaughan, ON	L4K 1B9	905-669-3264	905-760-3406	stefan.linder@cn.ca	
Kristine	Taraschuk	Crown-Indigenous Relations and Northern Affairs Canada	Implementation Branch	Advisor	25 Eddy Street	Gatineau, QC	K1A 0H4	819-743-4789		Kristine.Taraschuk@rcaanc-cirnac.gc.ca	
Stephanie	Vien	Crown-Indigenous Relations and Northern Affairs Canada	Implementation Sector	Correspondence Coordinator	25 Eddy Street	Gatineau, QC	K1A 0H4	873-354-0827	613-943-5857	Stephanie.Vien@rcaanc-cirnac.gc.ca	
Wesley	Plant	Environment and Climate Change Canada	Environmental Protection Operations Division - Ontario Region	Manager, Environmental Assessment Section	4905 Dufferin Street, 2nd Floor	Toronto, ON	M3H 5T4	416-739-4272		wesley.plant@canada.ca	х
Sara	Eddy	Fisheries and Oceans Canada	Fisheries Protection Program - Central and Arctic Region	Senior Fish Protection Biologist	867 Lakeshore Rd, P.O. Box 5050	Burlington, ON	L7R 4A6	905- 336-4535	905-336-4447	sara.eddy@dfo-mpo.gc.ca	
Kitty	Ма	Health Canada	Environmental Assessment Division	Regional Environmental Assessment Coordinator, Ontario Region	180 Queen Street W, 10th Floor	Toronto, ON	M5V 3L7	416-954-2206	416-952-4444	kitty.ma@hc-sc.gc.ca	
Anjala	Puvananathan	Impact Assessment Agency of Canada	Ontario Regional Office	Director	55 St. Clair Ave East, Suite 907	Toronto, ON	M4T 1M2	416-952-1575	416-952-1573	anjala.puvananathan@ceaa-acee.gc.ca	
Sara	Reyes-Nava	Impact Assessment Agency of Canada	Ontario Regional Office	Administrative Clerk	55 St. Clair Ave East, Suite 907	Toronto, ON	M4T 1M2	416-952-1576		sara.reyes-nava@canada.ca	
Monique	Mousseau	Transport Canada	Ontario Region Environment and Engineering	Regional Manager	4900 Yonge Street, Unit 300	Toronto, ON	M2N 6A5	416-952-0485		monique.mousseau@tc.gc.ca	х
		Transport Canada	Navigation Protection Program - Ontario Region	Regional Manager	100 S Front Street, 1st Floor	Sarnia, ON	N7T 2M4	519-383-1863	519-383-1989	NPPONT-PPNONT@tc.gc.ca	х
Cory	Ostrowka	Infrastructure Ontario	Ontario Pipeline Coordinating Committee	Environmental Specialist	1 Dundas St. W., Suite 2000	Toronto ON	M5G 2L5	647-264-3331		cory.ostrowka@infrastructureontario.ca	
Helma	Geerts	Ministry of Agriculture, Food, and Rural Affairs	Ontario Pipeline Coordinating Committee	Land Use Policy & Stewardship	1 Stone Road West, 3rd Flr.	Guelph, ON	N1G 4Y2	519-546-7423		helma.geerts@ontario.ca	
		Ministry of Economic Development, Job Creation and Trade	Ontario Pipeline Coordinating Committee								
Jason	McCullough	Ministry of Energy	Ontario Pipeline Coordinating Committee	Senior Advisor (Acting)	77 Grenville Street, 6th Floor	Toronto, ON	M7A 1B3	416-526-2963		jason@mccullough@ontario.ca	
Debbie	Scanlon	Ministry of the Environment, Conservation and Parks (Source Protection Branch)	Ontario Pipeline Coordinating Committee	Manager Approvals Section	40 St. Clair Ave. West, 14th Flr.	Toronto, ON	M4V 1M2	647-627-5917		sourceprotectionscreening@ontario.ca	х
Dan	Minkin	Ministry of Heritage, Sport, Tourism, and Culture Industries	Ontario Pipeline Coordinating Committee	Heritage Planner	401 Bay St, Suite 1700	Toronto, ON	M7A 0A7	416-314-7147		dan.minkin@ontario.ca	х
Maya	Harris	Ministry of Municipal Affairs and Housing	Ontario Pipeline Coordinating Committee	Manager, Community Planning and Development East	777 Bay Street, 13th FIr.	Toronto, ON	M5G 2E5	416-585-6063		maya.harris@ontario.ca	
		Ministry of the Environment, Conservation and Parks	Ontario Pipeline Coordinating Committee	Regional Contact - Toronto District (Central)	5775 Yonge St. 8th Flr.	North York, ON	M2M 4J1			environment.toronto@ontario.ca	×
Tony	DiFabio	Ministry of Transportation	Ontario Pipeline Coordinating Committee	Senior Planner and Policy Advisor, Corridor	301 St Paul Street, Garden City Tower, 2nd Floor	St. Catharines, ON	L2R 7R4	905-704-2656		tony.difabio@ontario.ca	
Zora	Crnojacki	Ontario Energy Board	Ontario Pipeline Coordinating Committee	Project Advisor, Applications and Regulatory	2300 Yonge Street, 26th Floor, PO Box 2319	Toronto, ON	M4P 1E4	416-440-8104	416-440-7656	Zora.Crnojacki@oeb.ca	
Kourosh	Manouchehri	Technical Standards and Safety Authority	Ontario Pipeline Coordinating Committee		345 Carlingview Drive	Toronto, ON	M9W 6N9	416-734-33539	416-231-7525	kmanouchehri@tssa.org	×
Sarah	Zelcer	Indigenous Affairs	Ministry Partnerships Unit	Manager	160 Bloor Street East, Suite 400	Toronto, ON	M7A 2E6	647-964-4095		sarah.zelcer@ontario.ca	
Rita	Kelly	Infrastructure Ontario	Land Transactions - Hydro Corridors and Public Works	Project Manager, Land Transactions	1 Dundas St. West, Suite 2000	Toronto, ON	M5G 1Z3			rita.kelly@infrastructureontario.ca	
Mirjana	Osojnicki	Metrolinx	Environmental Programs and Assessment, Pre-Construction Services	Manager	10 Bay Street	Toronto, ON	M5J 2R8	416-202-0888		Mirjana.Osojnicki@metrolinx.com	
Michelle	Doncaster	Ministry of Agriculture, Food, and Rural Affairs	Land Use Policy & Stewardship	Manager	1 Stone Road West, 3rd Flr.	Guelph, ON	N1G 4Y2	226-979-1552		michele.doncaster@ontario.ca	
Michael	Helfinger	Ministry of Economic Development, Job Creation and Trade	Strategic and Corporate Policy Branch	Senior Policy Advisor	56 Wellesley Street W, 11th Floor	Toronto, ON	M5S 2S3	416-434-4799		michael.helfinger@ontario.ca	
Andrea	Dutton	Ministry of Education	Capital Policy Branch	Director (Acting)	315 Front Street W, 15th Floor	Toronto, ON	M7A 0B8	416-325-1705		andrea.dutton@ontario.ca	
Samer	Yordi	Ministry of Energy	LDC Outreach and Network Branch	Team Lead	77 Grenville Street, 6th Floor	Toronto, ON	M7A 2C1	416-258-0866		samer.yordi@ontario.ca	

Filed: 2022-05-26, EB-2022-0003, Exhibit I.PP.12, Attachment 2, Page 3 of 3

										ACENCY RESPONDED
FIRST_NAME	SURNAME	ORGANIZATION	DEPARTMENT	POSITION	ADDRESS	CITY_TOWN	POSTAL CODE	TELEPHONE FAX	E MAIL	AGENCY RESPONDED TO CONSULTATION
Mike	McRae	Ministry of Government and Consumer Services	Policy and Governance Branch	Director	56 Wellesley Street W, 6th Floor	Toronto, ON	M7A 1C1	416-668-0714	michael.mcrae@ontarip.ca	
Carrie	Warring	Ministry of Health and Long-Term Care	Environmental Health Policy & Programs	Manager (Acting)	Box 12	Toronto, ON	M7A 1N3	416-212-6394	carrie.warring@ontario.ca	
Laura-Lee	Dam	Ministry of Heritage, Sport, Tourism, and Culture Industries	Central Region	Manager	400 University Avenue, 2nd Floor	Toronto, ON	M7A 2R9	519-741-7785	laura-lee.dam@ontario.ca	Х
Laura	Hatcher	Ministry of Heritage, Sport, Tourism, and Culture Industries	Programs and Services Branch	Heritage Planner	400 University Ave, 5th Flr.	Toronto, ON	M7A 2R9	416-239-3404	laura.e.hatcher@ontario.ca	Х
Rosi	Zirger	Ministry of Heritage, Sport, Tourism, and Culture Industries	Programs and Services Branch	Heritage Advisor (Acting)	400 University Avenue, 5th Floor	Toronto, ON	M7A 2R9	416-786-6874	rosi.zirger@ontario.ca	Х
Adam	Carr	Ministry of Infrastructure	Sales, Easements and Acquisitions	Vice President, Real Estate Transactions	1 Dundas St. West, Suite 2000	Toronto, ON	M5G 1Z3	647-952-3657	adam.carr@infrastructureontario.ca	
Frank	Dieterman	Ministry of Infrastructure	Environmental Management	Manager, Heritage Projects	1 Dundas St. West, Suite 2000	Toronto, ON	M5G 2L5	647-264-3167	Frank.Dieterman@infrastructureontario.ca	
Ewa	Downarowicz	Ministry of Municipal Affairs	Planning Policy Branch	Director	777 Bay Street, College Park 13th Floor	Toronto, ON	M7A 2J3	416-585-6072	ewa.downarowicz@ontario.ca	
Tracey	Dawson-Kinnonen	Ministry of Northern Development, Mines, Natural Resources and Forestry	Transportation, Trade and Investment Branch	Director	Roberta Bondar Pl Suite 200, 70 Foster Dr	Sault Ste Marie, ON	P6A 6V8	705-564-7115	Tracey.Dawson-Kinnonen@ontario.ca	
Grant	Karwacki	Ministry of Northern Development, Mines, Natural Resources and Forestry	Corporate Policy Secretariat	Director	99 Wellesley St. W., 5th Floor	Toronto, ON	M7A 1W3	647-292-0903	grant.karwacki@ontario.ca	
Ruth	Lindenburger	Ministry of Northern Development, Mines, Natural Resources and Forestry	Southern Region	Regional Land Use Planning Supervisor (Acting)	300 Water Street, 4th Floor	Peterborough, ON	K9J 3C7	705-313-0391	ruth.lindenburger@ontario.ca	
Steve	Varga	Ministry of Northern Development, Mines, Natural Resources and Forestry	Aurora District	Management Biologist	50 Bloomington Rd.	Aurora, ON	L4G 0L8	282-221-8157	steve.varga@ontario.ca	
Jimena	Caicedo	Ministry of the Environment, Conservation and Parks	Toronto District Office	Manager (Acting)	5775 Yonge St. Place Nouveau 9th Floor	Toronto, ON	M2M 4J1	416-709-1636	jimena.caicedo@ontario.ca	Х
Chunmei	Liu	Ministry of the Environment, Conservation and Parks	Environmental Assessment Services- Project Review	Environmental Resource Assessment Planner and EA Coordinator	135 St Clair Avenue West, 8th Floor	Toronto, ON	M4V 1P5	437-249-3102	chunmei.liu@ontario.ca	Х
Alex	MacIntosh	Ministry of the Environment, Conservation and Parks	Conservation and Source Protection Branch	Senior Policy and Program Advisor (Acting)	40 St. Clair Ave. West, 14th Flr.	Toronto, ON	M4V 1M2	437-217-7206	alex.macintosh@ontario.ca	Х
Paul D.	Martin	Ministry of the Environment, Conservation and Parks	Air, Pesticides and Environmental Planning	Supervisor	5775 Yonge St. Place Nouveau 9th Floor	Toronto, ON	M2M 4J1	647-688-8395	paul.d.martin@ontario.ca	Х
Kathleen	O'Neill	Ministry of the Environment, Conservation and Parks	Environmental Assessment Branch	Director	135 St Clair Ave. W	Toronto, ON	M4V 1P5	647-287-5664	kathleen.oneill@ontario.ca	Х
Callee	Robinson	Ministry of the Environment, Conservation and Parks	Environmental Assessment Modernization Branch	Sneior Program Support Coordinator (Acting)	135 St Clair Ave. W., 7th Floor	Toronto, ON	M4V1P5	437-243-3712	callee.robinson@ontario.ca	Х
Michael	Stickings	Ministry of the Environment, Conservation and Parks	Strategic Policy and Partnerships Branch	Director	135 St. Clair Avenue West, 12th Floor	Toronto, ON	M4V 1P5	416-314-7141	michael.stickings@ontario.ca	Х
Kevin	Webster	Ministry of the Environment, Conservation and Parks	Drinking Water and Environmental Compliance Division- Central Region Office	Assistant Director	5775 Yonge Street, Place Nouveau 8th Floor	Toronto, ON	M2M 4J1	416-428-6000	kevin.webster@ontario.ca	Х
Helen	Zhang	Ministry of the Environment, Conservation and Parks	Water Monitoring Section	Seniro Hydrogeologist/Climate Change Vulnerability Specialist (Acting)	125 Resources Road, North Wing 2nd Floor	Toronto, ON	M9P 3V6	416-235-6240	helen.zhang@ontario.ca	Х

Filed: 2022-05-26 EB-2022-0003 Exhibit I.PP.13 Page 1 of 2

ENBRIDGE GAS INC.

Answer to Interrogatory from Pollution Probe ("PP")

INTERROGATORY

Reference:

[Exhibit F, Tab 1, Schedule 1]

"An Environmental Protection Plan ("EPP") will be developed for the Project prior to construction."

Question(s):

- a) Please explain why the EPP was not completed and filed in support of OEB approval in this application.
- b) There is significant soil contamination within the study area and specifically along and adjacent to the proposed route for the proposed temporary and permanent pipeline routes. Please describe what activities have been undertaken to assess the level of contamination and what mitigation measures are proposed.
- c) If the EPP has not been conducted, please provide details on how Environmental and Socio-economic mitigation measures costs were calculated for the proposed project.

Response

a) Please see EB-2020-0293, Exhibit I.PP.22 where Enbridge Gas explained both the requirements to file EPPs and the appropriate timing of submission of EPPs. Enbridge Gas also included similar information in response to Pollution Probe's submission regarding EPPs in EB-2021-0205.¹

Enbridge Gas does not create or file EPPs at the time of filing a leave to construct application with the OEB as the EPP is likely to require updates prior to construction to ensure all identified mitigation measures developed from consultations have been

¹ EB-2020-0205, Enbridge Gas Inc Reply Submission, January 21, 2022, pp. 17-18.

Filed: 2022-05-26 EB-2022-0003 Exhibit I.PP.13 Page 2 of 2

incorporated. The Company is not obligated to file an EPP for every project under development. Many of the environmental concerns addressed within an EPP are also addressed within an ER.

The EPP will include site-specific environmental management, monitoring and contingency plans to implement the mitigation and contingency measures outlined in the ER, as well as mitigation measures and conditions made as part of individual agency permits and approvals if required. As the OEB has not yet granted leave to construct for the Project, an EPP has not been created.

- b) Stantec completed a desktop review of potentially contaminated sites in the study area, which is outlined in Section 4.3.5 of the ER. The overview includes the location of active and closed landfill sites which were identified by reviewing the Ministry of Environment, Conservation and Parks ("MECP's") Waste Disposal Site Inventory, the City of Toronto Official Plan maps, and the MECP's lists of large and small landfill sites in Ontario. Additionally, Stantec has conducted a certificate of property use records review to evaluate current and historical information pertaining to sites in the areas surrounding the preferred and alternate routes. Mitigation measures are outlined in Table 5-1 of the ER; mitigation measures specific to Contaminated Sites are shown on page 70.
- c) Cost estimates were calculated based on the findings of the ER, the Company's historical experience with permitting agencies and the Company's historical experience estimating and implementing environmental and socio-economic mitigation measures.

Filed: 2022-05-26 EB-2022-0003 Exhibit I.PP.14 Page 1 of 1 Plus Attachment

ENBRIDGE GAS INC.

Answer to Interrogatory from Pollution Probe ("PP")

INTERROGATORY

Reference:

[Exhibit F, Tab 1, Schedule 1, Attachment 1]

Question(s):

Email correspondence is attached in the application that references letters submitted by TRCA. Please provide a copy of the letters submitted by the TRCA.

Response

Please see Attachment 1 to this response.

Filed: 2022-05-26, EB-2022-0003, Exhibit I.PP.14, Attachment 1, Page 1 of 38

From: Nathan Jenkins

To: <u>Hill, Laura; Tanya.Turk@enbridge.com</u>

Cc: NPS 20 Don River Relocation; Michael Noble; Chuck Reaney; Bill Snodgrass; Ken Dion; Beth Williston; Sharon

Lingertat; Brandon Hester; Maryam Iler

Subject: TRCA CFN 59825 - Enbridge Gas NPS20 Don River Relocation Project

Date: Thursday, November 18, 2021 4:54:48 PM

Attachments: <u>image001.png</u>

TRCA CFN 59825 20in Lower Don Pipeline EA NoC Nov 18-21.pdf

Hi Laura and Tanya,

Please see the attached TRCA response to the Notice of Study Commencement related to the Enbridge Gas NPS20 Don River Relocation Project. Please use TRCA's Central Filing Number (CFN) 59825 for future reference related to this file.

Please feel free to reach out with any questions or concerns you may have with TRCA staff comments.

Thank you,

Nathan Jenkins, H.B.Sc. (Env), M.Pl., RPP (he/him/his)

Planner

Infrastructure Planning and Permits | Development and Engineering Services

T: (416) 661-6600 ext. 5508 E: nathan.jenkins@trca.ca

A: 101 Exchange Avenue, Vaughan, ON, L4K 5R6 | trca.ca



From: Hill, Laura <Laura.Hill@stantec.com> **Sent:** Wednesday, November 17, 2021 4:02 PM **To:** Nathan Jenkins <Nathan.Jenkins@trca.ca>

Cc: NPS 20 Don River Relocation <EA-Replacement20@stantec.com>

Subject: RE: TRCA CFN 59825 - Enbridge Gas NPS20 Don River Relocation Project

Hi Nathan,

Thank you for your response. I look forward to reviewing the information provided by the TRCA.

Laura

Laura Hill M.Env.Sc.

Environmental Scientist, Project Manager

Mobile: 613-862-9895

Filed: 2022-05-26, EB-2022-0003, Exhibit I.PP.14, Attachment 1, Page 2 of 38



From: Nathan Jenkins < Nathan. Jenkins@trca.ca> Sent: Thursday, November 11, 2021 2:47 PM

To: NPS 20 Don River Relocation <EA-Replacement20@stantec.com>

Subject: TRCA CFN 59825 - Enbridge Gas NPS20 Don River Relocation Project

Good afternoon Laura,

Thank you for providing the Notice of Study Commencement (NoC) and information on the Virtual Open House for the NPS 20 Don River Relocation Project (CFN 59825). Please be advised that TRCA staff are currently reviewing the materials presented in the virtual open house and will be providing an NoC response letter clarifying TRCA's interests by next week.

Thank you,

Nathan Jenkins, H.B.Sc. (Env), M.Pl., RPP (he/him/his)

Planner

Infrastructure Planning and Permits | Development and Engineering Services

T: (416) 661-6600 ext. 5508 E: nathan.jenkins@trca.ca

A: 101 Exchange Avenue, Vaughan, ON, L4K 5R6 | trca.ca



From: NPS 20 Don River Relocation < <u>EA-Replacement20@stantec.com</u>>

Sent: Tuesday, October 26, 2021 3:58 PM

To: Beth Williston <<u>Beth.Williston@trca.ca</u>>; Brandon Hester <<u>Brandon.Hester@trca.ca</u>>; dpina@trca.on.ca; Laurie Nelson <<u>Laurie.Nelson@trca.ca</u>>; meg.stjohn@trca.on.ca; Renee Afoom-Boateng <<u>Renee.Afoom-Boateng@trca.ca</u>>; Robert Chan <<u>Robert.Chan@trca.ca</u>>; Sharon Lingertat <<u>Sharon.Lingertat@trca.ca</u>>

Cc: NPS 20 Don River Relocation < <u>EA-Replacement20@stantec.com</u>>

Subject: Enbridge Gas NPS20 Don River Relocation Project

Good Afternoon,

I'm writing to notify you of the Nominal Pipe Size 20-inch (NPS 20) Don River Relocation Project (the Project) that is being undertaken by Enbridge Gas.

Filed: 2022-05-26, EB-2022-0003, Exhibit I.PP.14, Attachment 1, Page 3 of 38

The existing pipeline currently provides the critical supply of natural gas to the City of Toronto and the relocation of the pipeline is required to facilitate the widening of the Keating Railway Bridge, as part of Waterfront Toronto's Port Lands Flood Protection Enabling Infrastructure Project. Further information about the Project is provided in your letter, attached.

A Virtual Open House for the Project will be held for two weeks, starting on November 1 and finishing on November 14, at www.solutions.ca/NPS20DonRiverRelocation to gather input.

Please do not hesitate to reach out should you have any questions.

Laura Hill M.Env.Sc.

Environmental Scientist, Project Manager

Phone: 613-784-2256

EA-Replacement20@stantec.com

Stantec

100-300 Hagey Blvd Waterloo, ON N2L 0A4



The content of this email is the confidential property of Stantec and should not be copied, modified, retransmitted, or used for any purpose except with Stantec's written authorization. If you are not the intended recipient, please delete all copies and notify us immediately.

Please consider the environment before printing this email.

Filed: 2022-05-26, EB-2022-0003, Exhibit I.PP.14, Attachment 1, Page 4 of 38



November 18, 2021

CFN 59825 XREF: 58638

BY E-MAIL ONLY (Tanya.Turk@enbridge.com)

Tanya Turk
Environmental Advisor
Enbridge Gas Inc.
3rd Floor, 101 Honda Boulevard
Markham, ON L6C 0M6

Dear Tanya Turk:

Re: Response to Notice of Study Commencement and Virtual Open House

Enbridge Gas Inc. NPS 20 Inch Don River Relocation Project

In Accordance with the Ontario Energy Board's Environmental Guidelines for the Construction

of Hydrocarbon Pipelines and Facilities in Ontario

Don River Watershed; City of Toronto - Toronto and East York

Toronto and Region Conservation Authority (TRCA) staff received the Notice of Study Commencement for the above noted Environmental Assessment (EA) on October 26, 2021, and have received publicly available reference materials as presented at the project's Virtual Open House on November 1, 2021. As a recognized commenting agency under the Ontario Environmental Assessment Act, TRCA has interests in this project.

PROJECT OVERVIEW

It is our understanding that this undertaking involves examining options for the relocation of a segment of Nominal Pipe Size (NPS) 20 inch vital gas main located in the lower Don Lands of the City of Toronto. Presently, the pipeline is carried over the Don River via the Keating Railway Bridge. However, the crossing has previously been identified as being subject to risk from significant weather events and in conflict with the scheduled Port Lands Flood Protection Enabling Infrastructure Project, led by Waterfront Toronto, as such the 20in pipeline is being relocated.

It is further understood that this pipeline relocation project was originally a component of the NPS 30 XHP relocation in the lower Don River (CFN 58638). However, due to constraints on construction timing, the original scope of work was divided into two separate projects. This Notice of Study Commencement is directly related to the Lower Don NPS 20in Relocation application previously withdrawn from the OEB as notified by Enbridge Gas Inc. in early 2021 in order to further assess potential route alternatives.

PROJECT REVIEW

TRCA staff has reviewed the above-noted submission and our concerns with this proposal are provided below.

- 1. As the preferred route for the relocated Enbridge line appears to be close to the Don Roadway Flood Protection Landform (FPL). It's important that the installation and removal of the pipeline does not effect the Don Roadway FPL. The ER should consider how the alignment of the temporary pipeline will avoid negatively impacting the FPL from installation, operation, to decommissioning. This will also need to be carried into detailed design and construction.
- 2. It is critical that any pipeline placement on the Lakeshore bridge be adequately protected from any shipping or dredging activities in the area in both Phase 1 and 2 of the Preferred Alternative. Please provide clarification on any setbacks for working in the vicinity of the pipeline that could interfere with Sediment and Debris Management Area operations.
- 3. This assessment of a preferred route should consider holistic assessment and study of all the various proposed alternative routes. As previously advised in the 2020 review of alternative routes for the proposed NPS 20 Relocation TRCA staff have significant concern with any relocation within 10 metres of the limits of the existing TRCA West Don Flood Protection Landform (FPL), including at the intersection of Queen Street, King Street and River Street. TRCA staff requires that the final Environmental Report (ER) consideration of 'Access and Land Requirements' include an evaluation of the relocations impacts to the FPL and associated socioeconomic impacts prior to any Leave to Construct. Should an alternative other than what is shown as the preliminary preferred route be chosen then site-specific field investigations and technical reports by a qualified specialist will be required to demonstrate that there will be no impact to the integrity, form and function of the FPL.
- 4. On confirmation from Enbridge that the proposed installation is not located within the FPL, TRCA staff will also require a site-specific enhanced construction plan for any work in close proximity of the existing West Don FPL, as needed. This enhanced monitoring plan must be designed by Enbridge to the satisfaction of TRCA for any of the Alternative and Tie-In Routes referenced above prior to any Leave to Construct for these routes.
- 5. TRCA also requests clarification on the requirement for Feeder Stations under the Preferred Alternative #1 as it remains unclear if Station A required with the preferred route and the proposed station is located within the floodplain of the Don River within the associated Special Policy Area.4. Additionally, during this ER assessment it must be demonstrated to TRCA that there will be no impacts on the Regional Flood Plain for the lower Don River. The assessment must consider access and ongoing maintenance requirements for under the Preferred Alternative Route as a part of the Sediment and Debris Management Area (SDMA) which requires regular dredging and mitigation for ice passage on the Don River.
- 6. Please also be advised of the Coxwell Bypass stormwater management tunnel and shaft connections, currently under construction, in the area of your works which may have the potential to affect the preferred alignment. Please coordinate with the City of Toronto regarding these works; in addition to potential tertiary impacts to parks, trails, and municipal real estate which may be impacted by this work.

TRCA COMMENTING ROLES

As detailed in TRCA's 2014 The Living City Policies (LCP), TRCA has a number of commenting roles relative to its review of this environmental assessment, including:

- 1. Regulatory Authority
- 2. Delegated Provincial Interests
- 3. Public Commenting Body
- 4. Resources Management Agency

Filed: 2022-05-26, EB-2022-0003, Exhibit I.PP.14, Attachment 1, Page 6 of 38

- 5. Service Provider
- 6. Land Owner
- 7. Source Protection Authority under the Clean Water Act

These are further detailed in **Appendix A: TRCA Commenting Roles**.

TRCA AREAS OF INTEREST

In relation to this application, TRCA staff have identified a number of areas of interest within the study area related to these various commenting roles, including:

- TRCA Program and Policy Areas
 - a. Natural System Programs and Policies
 - b. Sustainability Programs and Policies
- 2. Provincial Program Areas
- 3. Federal Program Areas

Further details are provided in **Appendix B: TRCA Areas of Interest**.

In relation to these areas of interest, please be advised that TRCA has select digital data available through an open data platform on the TRCA website that should be used to supplement the existing conditions analysis in the development of the environmental assessment. Upon request, TRCA can provide additional data for areas of interest not available on the web. Please contact the undersigned as needed.

ASSESSMENT OF ALTERNATIVES

In developing, evaluating and selecting alternatives, staff require the LCP policies be considered. TRCA staff recommends the preferred alternative meets the policies of Section 7. In particular, impacts to and opportunities for the following should be addressed:

- 1. Flooding, erosion or slope instability
- 2. Existing landforms, features and functions
- 3. Aquatic and terrestrial habitat and functions, including connectivity
- 4. TRCA property and heritage resources
- 5. Environmental best management practices that support climate change mitigation and adaptation
- 6. Community and public realm benefits

TRCA requires that the preferred alternative considers avoiding, minimizing, mitigating, and compensating impacts to the ecosystem, and avoid, mitigate or remediate hazards, in that order. In order to fulfil requirements of Ontario Regulation 166/06 at the detailed design stage, staff also requires that the preferred alternative meets LCP policies in Section 8.

In order to ensure TRCA concerns are addressed early in the review process, it is recommended that the TRCA planner be contacted when key project milestones are reached, as detailed in Appendix C: Recommended Contact Points. Please note that this appendix is based on the Municipal Class EA process, and should be adjusted to meet the requirements of the OEB process. Please contact the

Filed: 2022-05-26, EB-2022-0003, Exhibit I.PP.14, Attachment 1, Page 7 of 38

planner to discuss the appropriate time for a site visit; please ensure the TRCA planner is included in the technical advisory committee; and please add Nancy Gaffney (nancy.gaffney@trca.ca), Government and Community Relations Specialist to the project mailing list to receive any public information updates.

SUBMISSION REQUIREMENTS

As this project proceeds through the various stages of the environmental assessment process, please ensure the following is provided to TRCA for review and comment as the appropriate time:

Digital Submissions

- 1. All technical advisory committee meeting agendas, as well as draft and final meeting minutes
- 2. All TRCA technical meeting agendas, as well as draft and final meeting minutes
- 3. Draft public information boards, prior to public review
- 4. Notices of public meetings, including final display material and handouts
- 5. Draft Phase 1 and 2 Report, if applicable
- 6. Draft technical reports and associated materials, including a covering letter that outlines the project purpose and lists the reports enclosed for review
- 7. Draft evaluation criteria and matrices, including a summary that details how the criteria and weighting (if applicable) were established
- 8. Draft EA document, including a covering letter that outlines how previous TRCA comments have been addressed
- 9. Final EA document, including a covering letter that outlines how previous TRCA comments have been addressed
- 10. Ensure all materials are submitted in PDF format, with drawings pre-scaled to print on 11"x17"
- 11. Materials submitted through e-mail must be less than 25 MB.
- 12. Materials submitted through a file transfer protocol (FTP) site must be posted a minimum of two weeks.

Please note, prior to submitting the technical reports and materials, as well as appendices related to the draft and final EA documents, it is recommended that the project manager be contacted so that review requirements can be scoped to the TRCA areas of interest.

Should you have any questions, please contact me at extension 5508 or at Nathan.jenkins@trca.ca.

Regards,

Nathan Jenkins, B.Sc (Env), M.Pl.

Planner, Infrastructure Planning and Permits

Development and Engineering Services

/NJ

Filed: 2022-05-26, EB-2022-0003, Exhibit I.PP.14, Attachment 1, Page 8 of 38

Attached: Appendix A: TRCA Commenting Roles

Appendix B: TRCA Areas of Interest

Appendix C: Recommended TRCA Contact Points

BY E-MAIL

Chuck Reaney, Land Services, (chuck.reaney@enbridge.com) cc: Applicant:

Consultant: Laura Hill (EA.Replacement20@stantec.com)

City of Toronto: Michael Noble, Project Manager, Waterfront Secretariat

Bill Snodgrass, Source Water Protection

Waterfront Toronto: Ken Dion, Project Director - Port Lands

TRCA: Beth Williston, Associate Director, Infrastructure Planning and Permits

Sharon Lingertat, Senior Manager, Infrastructure Planning and Permits

Brandon Hester, Senior Property Agent

Maryam Iler, Manager, Restoration & Infrastructure

APPENDIX A: TRCA COMMENTING ROLES

TRCA COMMENTING ROLE	ES CONTRACTOR OF THE PROPERTY
Public Commenting Body	
Environmental Assessment Act	Pursuant to the federal and provincial Environmental Assessment (EA) Acts , conservation authorities are a commenting body. Conservation authorities are also responsible for comments made under environmental assessment (EA) exemption regulations, and the Ontario and National Energy boards. TRCA reviews and comments on environmental assessment that occur within TRCA's jurisdiction under these various forms of legislation.
Delegated Provincial In	terests
Hazard Lands	As outlined in the Conservation Ontario/ Ministry of Natural Resources and Forestry/ Ministry of Municipal Affairs and Housing Memorandum of Understanding on CA Delegated Responsibilities, CAs have been delegated the responsibility of representing the provincial interest on natural hazards encompassed by Section 3.1 of the PPS 2014.
Conservation Authoritie	es Act
Regulatory Authority	
Ontario Regulation 166/06, Development, Interference with Wetlands and Alterations to Shorelines and Watercourses	In accordance with Ontario Regulation 166/06 (Development, Interference with Wetlands and Alterations to Shorelines and Watercourses), a permit is required from the TRCA prior to any development (e.g. construction) if, in the opinion of TRCA, the control of flooding, erosion, dynamic beaches or pollution or the conservation of land may be affected. The Regulation Limit defines the greater of the natural hazards associated with Ontario Regulation 166/06 (listed below). NOTE: The Regulation Limit provides a geographical screening tool for determining if Ontario Regulation 166/06 will apply to a given proposal. Through site assessment or other investigation, it may be determined that areas outside of the defined Regulation Limit require permits under Ontario Regulation 166/06. In these instances, it is the text of the regulation that will prevail; modifications to the regulation line may be required. Any development within the Regulation Limit must comply with the applicable sections of The Living City Policies (2014).
Resources Managemen	t Agency
TRCA Programs	In accordance with Section 20 and 21 of the Conservation Authorities Act , CAs are local watershed-based natural resource management agencies that develop programs that reflect local resource management needs within their jurisdiction. TRCA has developed programs and policies related to our role as a resource management agency that include, but are not limited to, watershed plans, fisheries management plans, land management plans, ecosystem restoration programs, and The Living City Policy (2014), which are approved by the TRCA Board.

	Please confirm that the preferred alternative design for this project addresses
	TRCA concerns related to its program areas. These will be further defined through the EA review process.
Land Owner	the EA review process.
Lana Owner	TRCA is a major landowner in the GTA, owning close to 18,000 hectares of land.
TRCA Property	TRCA comments provided as a landowner are separate from comments provided under a technical, advisory or regulatory role.
	If TRCA property land transfer or easement is required for the implementation of the preferred alternative, permission and approval from TRCA and the Minister of Natural Resources and Forestry are required. The design must demonstrate that
Acquisition and Easement	TRCA program and policy objectives are met. Formal approval typically takes 12 to 18 months from the completion of the EA document.
	Please contact Brandon Hester, Property Agent at Brandon.Hester@trca.ca for additional information.
Service Provider	
	Service Level Agreements: TRCA has service level agreements to provide EA Review services to various partners within specific service delivery timelines. Fees are charged as per agreement stipulations; review fees are not charged for individual files.
Service Agreements	
and Memorandum of Understandings	Memorandum of Understandings: The provision of planning advisory services to municipalities is implemented through a Memorandum of Understandings (MOU) with participating municipalities or as part of a CA's approved program activity. In this respect, the CA is essentially acting as a technical advisor to municipalities. The agreements cover the CA's areas of technical expertise such as water management, natural hazards, and natural heritage.
Restoration	TRCA requires that the preferred alternative considers avoiding, minimizing, mitigating, and compensating impacts to ecosystems in that order. In areas where impacts are unavoidable, mitigation or compensation will be required. It is recommended that the costs associated with these impacts be factored into decisions made during the EA.
Opportunities	TRCA has identified opportunities for habitat restoration and enhancement on
	TRCA property and some privately owned lands, targeted to improve natural form and function based on goals in the watershed strategies. Should ecosystem restoration or compensation be required for this project, TRCA may be able to provide both restoration opportunities and restoration field services on a project specific basis. This will be further discussed through the EA review process.

Filed: 2022-05-26, EB-2022-0003, Exhibit I.PP.14, Attachment 1, Page 11 of 38

TRCA understands that the purpose of providing project-based community benefits is to provide measurable economic benefits to the local community, and that the purpose of providing public realm benefits is to support local opportunities for social and environmental improvements.

Community and Public Realm Benefits

As part of the 2013-2022 TRCA Strategic Plan (updated), TRCA has identified the need to achieve measurable positive impacts on the health of our watersheds and has developed a number of programs that actively engage with local communities to support a green, local economy. These programs include but are not limited to, Sustainable Neighbourhood Retrofit Action Plans, TRCA Conservation Land Care Program, TRCA Trails Program, TRCA Community Transformation Program and Partners in Project Green.

It is recommended that commitment be made to work with TRCA and other partners to develop a Community and Public Realm Benefits Strategy for this project. This will be further discussed through the EA review process.

APPENDIX B: TRCA AREAS OF INTEREST

TRCA PROGRAM AND PO	DLICY AREAS In and policy information may be available at <u>www.trca.ca</u> , or by request.
Natural System Program	
Systems Approach	TRCA follows a systems approach in which the natural features and water resources are considered in relation to each other and the broader landscape in which they occur. The systems approach recognizes the role that linkages and connectivity within the natural system has in supporting ecological and hydrologic processes and functions that are vital to maintaining a healthy and robust natural system that is resilient against the impacts of urbanization and climate change.
	TRCA may require an assessment of the existing systems, together with an evaluation as to how the proposal may impact the systems. The aquatic system includes watercourses, wetlands, and flora and fauna species. Aquatic species and habitat should be assessed based on their conservation status according to sensitivity to disturbance and specialized ecological needs, as well as rarity.
Aquatic Systems, Species and Habitat	TRCA has prepared watershed plans or strategies, as well as fisheries management plans for some watersheds. The proposal must prevent negative impacts to the aquatic system, and as such, TRCA may require an assessment of the existing aquatic system, an evaluation as to how the proposal will meet the objectives articulated in the watershed plan or strategy, and/or an evaluation as to how the proposal will meet the objectives of the fisheries management plan.
Terrestrial System, Species and Habitat	The terrestrial system includes landscape features, vegetation communities, and flora and fauna species. Terrestrial species and habitat should be assessed based on their conservation status according to sensitivity to disturbance and specialized ecological needs, as well as rarity. TRCA has identified the need to improve both the quality and quantity of terrestrial habitat. TRCA's Terrestrial Natural Heritage System Strategy sets measurable targets for attaining a healthier natural system by creating an expanded and targeted land base. It includes strategic directions for stewardship and securement of the land base, a land use policy framework to help achieve the target system, and other implementation mechanisms. TRCA may require an assessment of the existing terrestrial species and habitat, together with an evaluation as to how the proposal will meet the objectives articulated in the watershed plan or terrestrial natural heritage strategy, as well as prevent negative impacts to the terrestrial system.

Groundwater Systems	
Aquifers and Hydrogeological Features and Functions	Groundwater systems include aquifers and their functional connections to surface water. The extraction and discharge of groundwater has the potential to negatively impact surrounding natural features and their functions. Even small amounts of groundwater extraction may reduce contributions to groundwater dependent features such as wetlands, springs, or fish spawning habitat. In addition, the discharge of groundwater must be controlled to avoid impacts to watercourses and fish habitat from temperature, erosion and sedimentation, as well other water quantity and quality issues. TRCA may require geotechnical or hydrogeological investigations to confirm dewatering and discharge requirements, and to identify appropriate mitigation measures with respect to potential impacts to natural features and functions.
Surface Water Systems	
Watercourses	Typically, watercourses are associated with aquatic species, and direct or indirect habitat. Any alteration or interference to a watercourse (e.g., straightening, diverting, realigning, altering baseflow) has the potential to impact fish communities, but may also affect the Regulatory Flood Plain, erosion or other natural channel processes. TRCA may require an environmental study or site confirmation of watercourse locations.
Meander Belt	Channel migration has a significant impact on infrastructure, structures and property located near river systems. Determining channel stability is important to ensure that damage from erosion, down-cutting or other natural channel processes is avoided. TRCA may require a meander belt delineation study or fluvial geomorphology analysis to confirm that any development does not conflict with natural channel processes.
Regulatory Flood Plain	The Regulatory Flood Plain is the approved standard used in a particular watershed to define the limit of the flood plain for regulatory purposes. Within TRCA's jurisdiction, the Regulatory Flood Plain is based on the greater of the regional storm, Hurricane Hazel, and the 100-year flood. TRCA's framework for Flood Plain Management is the LCP. TRCA may require a flood study or hydraulic update to confirm that there will be no impacts to the storage or conveyance of flood waters.
Storm Water Management, including Green Infrastructure	Stormwater management is integral to the health of streams, rivers, lakes, fisheries and terrestrial habitats, and source water protection is integral for managing the quality and quantity of drinking water at its source. TRCA requires all development, infrastructure and site alteration meet the criteria in the TRCA 2012 Stormwater Management Criteria document for water

Filed: 2022-05-26, EB-2022-0003, Exhibit I.PP.14, Attachment 1, Page 14 of 38

	quantity, water quality, erosion control, discharge water temperature, and
	water balance for groundwater recharge and natural features.
	Green Infrastructure techniques, including Low Impact Development (LID) measures should be used to address issues related to stormwater management, as well as maximize ecosystem services and mitigate the impacts of urbanization and climate change.
	For further information, please refer to the <u>TRCA Introduction to Green Infrastructure</u> , the Sustainable Technologies Evaluation Program (STEP) - <u>Urban Runoff Green Infrastructure</u> and the STEP 2010 <u>Low Impact Development Stormwater Management Planning and Design Guide</u> .
Special Policy Areas	Developed areas have historically existed within a flood plain may be designated as Special Policy Areas (SPA) as permitted under the 2014 Provincial Policy Statement . Policies for development and land use in these areas address the social, economic and cultural factors that support the continuation of the community. SPAs allow development and land uses that would not otherwise be permitted by the provincial policies on flood plain management.
Flood or Erosion Control Structures	There is an existing flood or erosion control structure (e.g., dam, weir, berm, channel) located in the project vicinity that must be considered as the project proceeds. A meeting with TRCA should be arranged as early as possible.
Valley Slopes	
Crest of Slope	Valley and stream corridors are dynamic systems that provide important natural functions and linkages for the physical, chemical and biological processes of wildlife, watercourses, and other natural features. The crest of slope identifies the physical limit of these corridors; however, due to ecological sensitivities, development restrictions typically extend beyond the actual crest of slope.
	TRCA may require the determination of the long term stable crest of slope (or toe of slope) through a staking with TRCA staff, as well as a geotechnical assessment.
Sustainability Programs an	d Policies
Climate Change	In October 2017, MECP released a guideline under the Ontario environmental assessment legislation directing that all projects going through the EA process, including IEAs, Class EAs, and those governed by EA regulations, must consider impacts to and opportunities for climate change mitigation and adaptation, and consider the vulnerability of projects to climate change. It was further recommended that applicable policies in the 2014 Provincial Policy Statement be addressed, including but not limited to encouraging green infrastructure and strengthening stormwater management requirements; requiring consideration of energy conservation and efficiency, reduced greenhouse gas emissions and climate change adaptation (e.g. tree cover); and consideration of the potential
	impacts of climate change that may increase the risk associated with natural hazards (e.g. flooding due to severe weather).

The climate change section of the EA should include recommendations for Green Infrastructure, Sustainable Buildings and Sustainable Construction Practices, as further described below. It is recommended that a completed Sustainable Technologies for Green Building, Green Infrastructure, and <u>Sustainable Energy Design in Evaluation Matrix</u> be included in the EA document.

Sustainable Communities

The TRCA Living City vision is based on a foundation that includes Sustainable Communities. Planning for community sustainability requires the identification of the complex and inter-related social, economic and ecological systems involved; TRCA supports a systems approach to developing integrative and adaptive solutions to improve community sustainability. Key socio-economic systems include: transportation facilities (including trails, sidewalks & multi-use pathways), community greenspaces (including parks), urban forests, cultural heritage resources, and the local economy. For transportation projects, a context sensitive design/solutions framework are encouraged.

PROVINCIAL PROGRAM AREAS

The Clean Water Act ensures communities protect their drinking water supplies through prevention by developing collaborative, watershed-based source protection plans that are locally driven and based on science.

Clean Water Act and Credit Valley - Toronto & Region - Central Lake Ontario (CTC) Source **Protection Plan**

Please be advised that the subject property appears to fall within the Intake Protection Zone (IPZ), Highly Vulnerable Aquifers (HVA), vulnerable areas under the Credit Valley - Toronto and Region - Central Lake Ontario Source Protection Plan (CTC SPP). Please confirm that the preferred alternative design for this project conforms with the CTC SPP. Please also consult with the Risk Management Official as copied on this letter.

Please note that in accordance with Ontario Regulation 166/06, permits from TRCA may be required for mitigation solutions that are designed to ensure conformity with the CTC SPP.

PROVINCIAL PROGRAM AREAS

Please contact the Ministry of Natural Resources and Forestry to confirm if there are program interests related to this project for:

- **Areas of Natural and Scientific Interest (ANSI)**
- **Provincially Significant Wetlands (PSW)**
- **Provincially Endangered Species under the Species at Risk Act** (SARA)

Please be advised that this list is not inclusive and the onus is on the proponent and it consultants to consult with other provincial agencies, as required, to ensure that requirements of their respective legislation is met.

FEDERAL PROGRAM AREAS

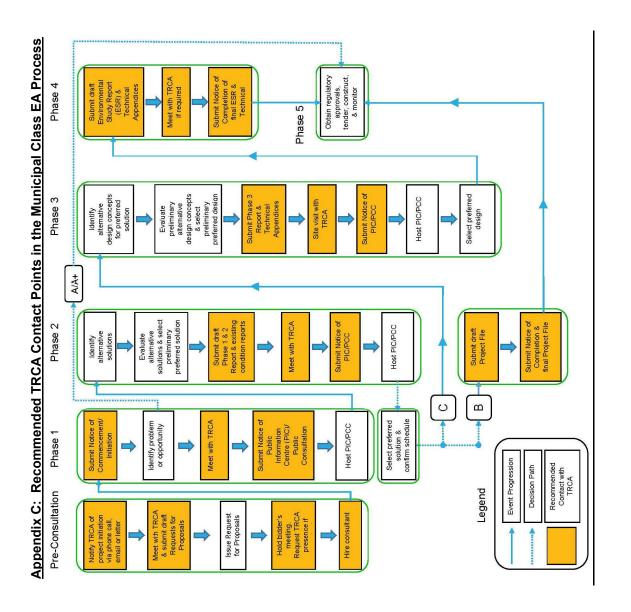
Please contact the relevant federal agency to confirm if there are issues related to:

Asian Long-horned Beetle Regulated Area

Filed: 2022-05-26, EB-2022-0003, Exhibit I.PP.14, Attachment 1, Page 16 of 38

- Federally Endangered Species under the Endangered Species Act (ESA)
- The Fisheries Act

Please be advised that this list is not inclusive and the onus is on the proponent and it consultants to consult with other provincial agencies, as required, to ensure that requirements of their respective legislation is met.



Filed: 2022-05-26, EB-2022-0003, Exhibit I.PP.14, Attachment 1, Page 18 of 38



Stantec Consulting Ltd. 100-300 Hagey Boulevard, Waterloo ON N2L 0A4

January 6, 2022 File: 160951293

Attention: Nathan Jenkins, B.Sc.(Env), M.Pl., Planner, Infrastructure and Permits
Toronto Region Conservation Authority
101 Exchange Avenue
Vaughan, Ontario L4K 5R6

Dear Nathan Jenkins,

Reference: TRCA Response to Notice of Study Commencement and Virtual Open House for Enbridge Gas Inc. NPS 20 Inch Don River Relocation Project (CFN 59825)

Enbridge Gas Inc. (Enbridge) circulated a Notice of Study Commencement and Virtual Open House for the NPS 20 Don River Relocation Project (the Project) to various agencies, including the Toronto and Region Conservation Authority (TRCA), on October 26, 2021. TRCA responded to that notice on November 18, 2021, indicating that the TRCA have reviewed the notice and the publicly available reference materials as presented at the project's Virtual Open House. In their response, the TRCA indicated their interest in the Project and provided comments back to Enbridge.

Enbridge's responses to these comments are provided in Table 1 (Attachment 1).

Enbridge would like to thank the TRCA for their comments and note that based on all the comments received as a result of the Virtual Open House and associated engagement activities, the preliminary preferred route has been selected as the preferred route.

Regards,

Stantec Consulting Ltd.

Laura Hill M.Env.Sc Project Manager Phone: 613-862-9895 Laura.Hill@stantec.com

Attachment: Table 1: Comment Responses

c. Tanya Turk, Enbridge Stephanie Muller, Enbridge Chuck Reany, Enbridge

 $h1 \cd1215-f01 \cdnorm= count \cdn$

Design with community in mind

Filed: 2022-05-26, EB-2022-0003, Exhibit I.PP.14, Attachment 1, Page 19 of 38

Attachment 1: Table 1: Comment Responses



Table 1: Comment Responses

TRCA Comment Number	TRCA Comment	Enbridge Response
1	As the preferred route for the relocated Enbridge line appears to be close to the Don Roadway Flood Protection Landform (FPL). It's important that the installation and removal of the pipeline does not effect the Don Roadway FPL. The ER should consider how the alignment of the temporary pipeline will avoid negatively impacting the FPL from installation, operation, to decommissioning. This will also need to be carried into detailed design and construction.	Enbridge notes that the Corktown Commons FPL is located approximately 350 m north of the preferred route and is not expected to be intersected or impacted by the preferred route or any temporary workspace.
2	It is critical that any pipeline placement on the Lakeshore bridge be adequately protected from any shipping or dredging activities in the area in both Phase 1 and 2 of the Preferred Alternative. Please provide clarification on any setbacks for working in the vicinity of the pipeline that could interfere with Sediment and Debris Management Area operations.	Enbridge will work with Ellis Don (and any other subcontractors assigned to the Waterfront Toronto PLFPEI project) so that the existing pipeline currently on the Keating Railway Bridge has the necessary protection from all shipping and dredging activities. As part of the protection methods in place for this pipeline, Enbridge Gas Damage Prevention will coordinate with the constructor to ensure there is Vital Main Standby in place which consists of an Enbridge Inspector who will remain on site while work is taking place around this gas main.
3	This assessment of a preferred route should consider holistic assessment and study of all the various proposed alternative routes. As previously advised in the 2020 review of alternative routes for the proposed NPS 20 Relocation TRCA staff have significant concern with any relocation within 10 metres of the limits of the existing TRCA West Don Flood Protection Landform (FPL), including at the intersection of Queen Street, King Street and River Street. TRCA staff requires that the final Environmental Report (ER) consideration of 'Access and Land Requirements' include an evaluation of the relocations impacts to the FPL and associated socio-economic impacts prior to any Leave to Construct. Should an alternative other than what is shown as the preliminary preferred route be chosen then site-specific field investigations and technical reports by a qualified specialist will be required to demonstrate that there will be no impact to the integrity, form and function of the FPL.	Enbridge notes that the Corktown Commons FPL is located approximately 350 m north of the preferred route and is not expected to be intersected or impacted by the preferred route or any temporary workspace.



Table 1: Comment Responses

TRCA Comment Number	TRCA Comment	Enbridge Response
4	On confirmation from Enbridge that the proposed installation is not located within the FPL, TRCA staff will also require a site-specific enhanced construction plan for any work in close proximity of the existing West Don FPL, as needed. This enhanced monitoring plan must be designed by Enbridge to the satisfaction of TRCA for any of the Alternative and Tie-In Routes referenced above prior to any Leave to Construct for these routes.	The Project is not in close proximity to the FPL.
5	TRCA also requests clarification on the requirement for Feeder Stations under the Preferred Alternative #1 as it remains unclear if Station A required with the preferred route and the proposed station is located within the floodplain of the Don River within the associated Special Policy Area.4. Additionally, during this ER assessment it must be demonstrated to TRCA that there will be no impacts on the Regional Flood Plain for the lower Don River. The assessment must consider access and ongoing maintenance requirements for under the Preferred Alternative Route as a part of the Sediment and Debris Management Area (SDMA) which requires regular dredging and mitigation for ice passage on the Don River.	No feeder station is required for the preferred route. See response to item 2 for considerations with respect to SDMAs.
6	Please also be advised of the Coxwell Bypass stormwater management tunnel and shaft connections, currently under construction, in the area of your works which may have the potential to affect the preferred alignment. Please coordinate with the City of Toronto regarding these works; in addition to potential tertiary impacts to parks, trails, and municipal real estate which may be impacted by this work.	Noted.

Filed: 2022-05-26, EB-2022-0003, Exhibit I.PP.14, Attachment 1, Page 22 of 38

From: Nathan Jenkins
To: Tanya Turk

Cc: NPS 20 Don River Relocation; Chuck Reaney; Hill, Laura; Michael Noble; Bill Snodgrass; Ken Dion; Beth Williston;

Sharon Lingertat; Maryam Iler

Subject: RE: TRCA CFN 59825 - Enbridge Gas Inc. - Don River Relocation Project ER Response Letter

Date: Tuesday, February 1, 2022 4:32:51 PM

Attachments: <u>image001.png</u>

TRCA CFN 59825 20in Lower Don Relocation Environmental Report Response Feb 1-22.pdf

Good afternoon Tanya,

Please see the attached Toronto and Region Conservation Authority (TRCA) Response Letter related to the Enbridge Gas Inc. – NPS 20 Inch Don River Relocation Project Environmental Report.

Thank you,

Nathan Jenkins, H.B.Sc. (Env), M.Pl., RPP (he/him/his)

Planner

Infrastructure Planning and Permits | Development and Engineering Services

T: <u>(416) 661-6600</u> ext. 5508 E: <u>nathan.jenkins@trca.ca</u>

A: 101 Exchange Avenue, Vaughan, ON, L4K 5R6 | trca.ca



From: Tanya Turk <Tanya.Turk@enbridge.com> Sent: Friday, December 17, 2021 3:55 PM

To: cory.ostrowka@infrastructureontario.ca; helma.geerts@ontario.ca;

jason.mccullough@ontario.ca; source protection screening@ontario.ca; dan.minkin@ontario.ca;

maya.harris@ontario.ca; environment.toronto@ontario.ca; tony.difabio@ontario.ca;

Zora.Crnojacki@oeb.ca; kmanouchehri@tssa.org; keith.johnston@ontario.ca;

James.hamilton@ontario.ca; karla.barboza@ontario.ca; Renee Afoom-Boateng <Renee.Afoom-

Boateng@trca.ca>; Robert Chan <Robert.Chan@trca.ca>; Brandon Hester

<Brandon.Hester@trca.ca>; Sharon Lingertat <Sharon.Lingertat@trca.ca>; Laurie Nelson

<Laurie.Nelson@trca.ca>; dpina@trca.on.ca; meg.stjohn@trca.on.ca; Beth Williston

<Beth.Williston@trca.ca>; Nathan Jenkins <Nathan.Jenkins@trca.ca>; bryan.bowen@toronto.ca;

Carly.Bowman@toronto.ca; michael.dandrea@toronto.ca; luis.dejesus@toronto.ca;

easton.gordon@toronto.ca; Barbara.Gray@toronto.ca; Suzanne.Hajdu@toronto.ca;

Anthony.Kittel@toronto.ca; Marc.Kramer@toronto.ca; gregg.lintern < gregg.lintern@toronto.ca>;

patrick.matozzo@toronto.ca; rmayber@toronto.ca; Sylvia.Mullaste@toronto.ca;

Fquaris@toronto.ca; parks@toronto.ca; leila.valenzuela@toronto.ca; irina.vasile@toronto.ca;

Derek.Waltho@toronto.ca; dsharma@toronto.ca

Cc: NPS 20 Don River Relocation <EA-Replacement20@stantec.com>; Chuck Reaney

Filed: 2022-05-26, EB-2022-0003, Exhibit I.PP.14, Attachment 1, Page 23 of 38

<Chuck.Reaney@enbridge.com>; Stephanie Muller <Stephanie.Muller@enbridge.com>; Patrick
Osland <patrick.osland@enbridge.com>

Subject: Enbridge Gas Inc. - Don River Relocation Project OPCC Review

Hello,

Enbridge Gas Inc. ("Enbridge") is proposing to construct the Don River Relocation Project ("the Project"). As part of Waterfront Toronto's Port Lands Flood Protection Enabling Infrastructure Project, the Keating Railway Bridge must be widened, in addition to the construction of the new Lake Shore Bridge. As such, Enbridge Gas has identified that a segment of a 20-inch vital natural gas main needs to be relocated in order to facilitate the Waterfront's construction project while maintaining the safe and reliable delivery of natural gas to customers in the City of Toronto. The Ontario Energy Board's Environmental Guidelines for the Location, Construction and Operation of Hydrocarbon Pipelines and Facilities in Ontario 7th Edition 2016 (Guidelines) recommend that a project proponent provide a copy of the Environmental Report (ER) for a project to the Ontario Pipeline Coordinating Committee for review and comment.

The ER can be downloaded at the link below (click on 'Regulatory Information' under the 'Project Information' tab).

https://www.enbridgegas.com/donriver

Please provide any comments on the ER for the Project by February 1st, 2022.

Comments should be directed to:

Tanya Turk
Advisor, Environment
Enbridge Gas Inc.
101 Honda Boulevard
Markham, Ontario
L6C 0M6

Cell: 416-371-8790

Email: <u>EA-Replacement20@stantec.com</u>

Have a safe and Happy Holiday,

Tanya Turk, M.Sc., P.Ag. (she/her) Advisor Environment **Lands, Permitting & Environment**

ENBRIDGE

TEL: 416-495-3103 | CELL: 416-371-8790 101 Honda Blvd. Markham, ON L6C 0M6

enbridge.com

Safety. Integrity. Respect. Inclusion.

Filed: 2022-05-26, EB-2022-0003, Exhibit I.PP.14, Attachment 1, Page 24 of 38

In the spirit of reconciliation, I mindfully acknowledge that I live and work on the Indigenous traditional territory and ancestral lands of the Anishinabek Nation, the Haudenosaunee Confederacy, the Mississaugas of Scugog, Hiawatha, and Alderville First Nations, Wendat and the Métis Nation. The treaties that were signed for this particular parcel of land are collectively referred to as the Williams Treaties of 1923.

Filed: 2022-05-26, EB-2022-0003, Exhibit I.PP.14, Attachment 1, Page 25 of 38



February 1, 2022

CFN 59825 XREF CFN 58638; 60215; 63062

BY E-MAIL ONLY (Tanya.Turk@enbridge.com)

Tanya Turk
Environmental Advisor
Enbridge Gas Inc.
3rd Floor, 101 Honda Boulevard
Markham, ON
L6C 0M6

Dear Tanya Turk:

Re: Final Environmental Report (ER)

Enbridge Gas Proposed 20 Inch Natural Gas Pipeline Relocation

In Accordance with the Ontario Energy Board's Environmental Guidelines for the Construction

of Hydrocarbon Pipelines and Facilities in Ontario

Don River Watershed; City of Toronto – Toronto and East York

Toronto and Region Conservation Authority (TRCA) staff received email confirmation of the final Environmental Report (ER) for the above noted project from Enbridge Gas Inc. on December 17, 2021, and have received a comment response letter to TRCA staff's Notice of Commencement comment letter on January 6, 2022.

PROJECT OVERVIEW

Staff understand that this study, completed under the Ontario Energy Board's (OEB) Guidelines for the Construction of Hydrocarbon Pipelines and Facilities in Ontario, has examined options for replacing an approximately 1.6 kilometre segment of Nominal Pipe Size (NPS) 20-inch natural gas pipeline located in the West Don Lands, in the City of Toronto. Presently, the pipeline is carried over the Don River via the Keating Railway Bridge. However, the crossing has previously been identified as being subject to risk from significant weather events and in conflict with the scheduled Port Lands Flood Protection Enabling Infrastructure Project, led by Waterfront Toronto, as such the 20-inch pipeline is being relocated.

The Preferred Route involves two phases: a temporary above ground by-pass phase, and final relocation phase. The temporary above ground by-pass installation is proposed to be located on the south side of the newly built and widened Lake Shore Bridge, and the final relocation is proposed to be in a dedicated utility corridor on the north side of the Keating Railway Bridge. The temporary above ground by-pass will include construction of approximately 209 metres of pipeline and the final relocation will include construction of approximately 166 metres of pipeline. Tie-ins to the existing Enbridge NPS20 pipeline will occur on the east and west side of each bridge.

Further details regarding prior communications between TRCA and Enbridge Gas staff in relation this this pipeline are provided below.

T: 416.661.6600 | F: 416.661.6898 | info@trca.ca | 101 Exchange Avenue, Vaughan, ON L4K 5R6 | ww.trca.ca

PROJECT BACKGROUND

It is TRCA staff's understanding that this pipeline relocation was originally a component of the NPS 30 XHP relocation in the lower Don River (CFN 58638). However, due to constraints on construction timing, the original scope of work was divided into two separate projects.

It is further understood that this pipeline relocation is directly related to the Lower Don NPS 20in relocation application previously withdrawn from the OEB as notified by Enbridge Gas Inc. in early 2021 in order to further assess potential route alternatives.

PROJECT REVIEW

TRCA staff were circulated a formal Notice of Project Commencement for this EA on October 26, 2021, with TRCA's response provided clarifying our interests in this study on November 18, 2021. TRCA requested to be circulated on a draft copy of the Environmental Report; this was not provided by Enbridge Gas Inc.. TRCA staff have not had the opportunity to clarify key commitments and requirements which should be incorporated within the ER to the satisfaction of TRCA staff.

TRCA acknowledges the proposal's goal of relocating the existing pipe off of the Keating Bridge as located immediately north of Lake Shore Boulevard, and a preferred route that attempts to avoid the existing West Don FPL; TRCA has always maintained the importance of ensuring that the proposed relocation exercise does not impact both the existing and future critical flood infrastructure and city building efforts by the TRCA, City of Toronto and Waterfront Toronto. Detailed comments are included in Appendix A; our support of this proposal is contingent on the following key requirements:

- 1) Don Roadway Flood Protection Landform (FPL): TRCA requires clarification on the potential impacts to the Don Roadway FPL footprint for the proposed works (removals, temporary relocation and permanent) along the Don Roadway. This includes the proposed alignment, associated construction activities shaft locations, construction staging, site access and surface structures/valves. TRCA requires confirmation of this in the final ER, prior to the Leave to Construct.
- 2) Sediment and Debris Management: It is critical that any pipeline placement on the Lake Shore bridge be adequately protected from any shipping or dredging activities in the area in both Phase 1 and 2 of the Preferred Alternative. Please provide clarification on any setbacks for working in the vicinity of the pipeline that could interfere with Sediment and Debris Management Area operations.
- 3) Ongoing Agency Consultation: TRCA formally requests that Enbridge coordinate with Waterfront Toronto and other affected agencies, prior to detailed design and the anticipated permit submission, to ensure coordination of multiple on-going construction activities within the area.

Moving forward, Enbridge must demonstrate how these requirements have been or are being incorporated into the proposal as part of the "Leave to Construct" application.

Should you have any questions, please contact me at extension 5508 or at Nathan.jenkins@trca.ca.

Filed: 2022-05-26, EB-2022-0003, Exhibit I.PP.14, Attachment 1, Page 27 of 38

Regards,

Nathan Jenkins, H.B.Sc (Env), M.Pl., RPP Planner, Infrastructure Planning and Permits **Development and Engineering Services**

Nathan Anhans

Attached: Appendix A: TRCA Comments

BY E-MAIL

Applicant: Chuck Reaney, Land Services, (chuck.reaney@enbridge.com) cc:

Consultant: Laura Hill (EA.Replacement20@stantec.com)

City of Toronto: Michael Noble, Project Manager, Waterfront Secretariat

Bill Snodgrass, Source Water Protection

Waterfront Toronto: Ken Dion, Project Director - Port Lands

TRCA: Beth Williston, Associate Director, Infrastructure Planning and Permits

Sharon Lingertat, Senior Manager, Infrastructure Planning and Permits

Maryam Iler, Manager, Restoration & Infrastructure

APPENDIX A: TRCA COMMENTS AND PROPONENT RESPONSES

ITEM	TRCA COMMENTS (November 18, 2021)	Enbridge/Stantec RESPONSE (January 6, 2022)	TRCA COMMENTS (February 1, 2022)
General	ral		
L	As the preferred route for the relocated Enbridge line appears to be close to the Don Roadway Flood	Enbridge notes that the Corktown Commons FPL is located approximately 350 m north of	Unaddressed - The West Don FPL (Corktown Commons FPL) is wholly separate in
	installation and removal of the pipeline does not effect the Don Roadway FPL. The ER should	intersected or impacted by the preferred route or any temporary workspace.	Roadway FPL. The Don Roadway FPL is located along the Don Roadway just south of
	consider how the alignment of the temporary pipeline will avoid negatively impacting the FPL		Lakeshore Blvd E, which is close to the proposed pipeline route. The latest design of
	from installation, operation, to decommissioning. This will also need to be carried into detailed		the Don Roadway FPL can be obtained from Waterfront Toronto.
	design and construction.		
			It remains unclear how the preferred route for the relocated Enbridge line will consider and
			avoid/mitigate impacts to the Don Roadway Flood Protection Landform (FPL) as this was
			not a consideration in the final ER.
			It is critical that the installation and removal of
			the Enbridge Phase 1 and 2, temporary and
			permanent pipeline, does not impact the Don
			addressed in the next phase of work as this
			will need to be carried into detailed design
			which considers how the alignment of the
			temporary pipeline will avoid negatively
			impacting the FPL from installation, operation,
			to decommissioning. This will also need to be
			carried into detailed design and construction in
			order to receive necessary permit authorization from TRCA under O.Reg 166/06.

F	TDCA COMMENTS (November 18, 2021)	Enbridge/Stantec RESPONSE (January 6,	TRCA COMMENTS (February 1, 2022)
		2022)	
2.	It is critical that any pipeline placement on the	Enbridge will work with Ellis Don (and any other sub-contractors assigned to the	Unaddressed
	any shipping or dredging activities in the area in	Waterfront Toronto PLFPEI project) so that	Future shipping and dredging activities in and
	both Phase 1 and 2 of the Preferred Alternative.	the existing pipeline currently on the Keating	around the preferred route should be
	working in the vicinity of the pipeline that could	from all shipping and dredging activities. As	marine shipping will be operating adjacent and
	interfere with Sediment and Debris Management	part of the protection methods in place for this	underneath the new Lake Shore Bridge.
	Area operations.	pipeline, Enbridge Gas Damage Prevention	i i
		Will coordinate with the constructor to ensure there is Vital Main Standby in place which	The design of the pipeline crossing must take these activities into account and Enbridge
		consists of an Enbridge Inspector who will	infrastructure must be properly protected to
		remain on site while work is taking place	allow long-term dredging activities to proceed
		around this gas main.	untettered.
			The Environmental Report should be revised
			to consider future dredging activities under the
c	F		socio-economic section of the report.
ν.	Ins assessment of a preferred route should	Enbridge notes that the Corktown Commons FPI is located approximately 350 m north of	Unaddressed
	various proposed alternative routes. As previously	the preferred route and is not expected to be	All evaluated alternative routes have the
	advised in the 2020 review of alternative routes for	intersected or impacted by the preferred route	potential to impact the West Don Flood
	the proposed NPS 20 Relocation TRCA staff have	or any temporary workspace.	Protection Landform (WDFPL), an existing
	significant concern with any relocation within 10		critical flood protection infrastructure for the
	metres of the limits of the existing TRCA West Don		Don River. While the preferred alternative
	Flood Protection Landform (FPL), including at the		route does not conflict with the WDFPL this
	intersection of Queen Street, King Street and River		should be considered in the holistic
	Street. I RCA staff requires that the final		assessment tor the pipeline's relocation.
	(Accepted to the Second Consideration of the Second Consid		C A signal of the signal of th
	Access and Land Requirements Include an evaluation of the relocations impacts to the EDI		Section 4.3.11 – Intrastructure, and section 6.0 Cumulative affects assessment should be
	and associated socio-economic impacts prior to		revised to include the existing and future
	any Leave to Construct. Should an alternative other		planned flood protection landforms as
	than what is shown as the preliminary preferred		constraints that were evaluated when
	route be chosen then site-specific field		generating route options for the pipeline.
	investigations and technical reports by a qualified		
	specialist will be required to demonstrate that there		

ITEM	TRCA COMMENTS (November 18, 2021)	Enbridge/Stantec RESPONSE (January 6, 2022)	TRCA COMMENTS (February 1, 2022)
	will be no impact to the integrity, form and function of the FPL.		If Enbridge does not plan to further update the ER please ensure these comments are carried forward to the design and permitting stage.
4	On confirmation from Enbridge that the proposed installation is not located within the FPL, TRCA staff will also require a site-specific enhanced construction plan for any work in close proximity of the existing West Don FPL, as needed. This enhanced monitoring plan must be designed by Enbridge to the satisfaction of TRCA for any of the Alternative and Tie-In Routes referenced above prior to any Leave to Construct for these routes.	The Project is not in close proximity to the FPL.	Please confirm this response also applies to the Don Roadway FPL.
က်	TRCA also requests clarification on the requirement for Feeder Stations under the Preferred Alternative #1 as it remains unclear if Station A required with the preferred route and the proposed station is located within the floodplain of the Don River within the associated Special Policy Area.4. Additionally, during this ER assessment it must be demonstrated to TRCA that there will be no impacts on the Regional Flood Plain for the lower Don River. The assessment must consider access and ongoing maintenance requirements for under the Preferred Alternative Route as a part of the Sediment and Debris Management Area (SDMA) which requires regular dredging and mitigation for ice passage on the Don River.	No feeder station is required for the preferred route. See response to item 2 for considerations with respect to SDMAs.	Noted
ဖ	Please also be advised of the Coxwell Bypass stormwater management tunnel and shaft connections, currently under construction, in the area of your works which may have the potential to affect the preferred alignment. Please coordinate with the City of Toronto regarding these works; in addition to potential tertiary impacts to parks, trails,	Noted.	Noted

Toronto and Region Conservation Authority | 6

ITEM	TRCA COMMENTS (November 18, 2021)	Enbridge/Stantec RESPONSE (January 6, 2022)	TRCA COMMENTS (February 1, 2022)
	and municipal real estate which may be impacted by this work.		
7.	ı	ı	Please be advised that the preferred route appears to fall within the Intake Protection Zone (IPZ), Highly Vulnerable Aquifers (HVA), vulnerable areas under the Credit Valley - Toronto and Region - Central Lake Ontario Source Protection Plan (CTC SPP). TRCA supports the legislated protection of municipal drinking water sources through the Clean Water Act and acts as a technical advisor to
œ̈́	ı		municipalities in their role for implementing some aspects of the CTC SPP. For more information please visit http://www.ctcswp.ca/. Please include the Greenbelt Plan in policy review as the Don River has been added as an Urban River Valley Area in 2017. Please address how the proposed works and abandonment will attempt to meet Section 6
TRCA	TRCA Permitting Requirements for Detail Design Applica	cation	https://files.ontario.ca/greenbelt-plan-2017-en.pdf
o.			As noted in the ER, permits in accordance with Ontario Regulation 166/06 are required from TRCA prior to project construction. Please submit the detailed design drawings,
			together with the appropriate reports and documents. The TRCA Complete Submission

Toronto and Region Conservation Authority | 7

H	TRCA COMMENTS (November 18, 2021)	Enbridge/Stantec RESPONSE (January 6,	TRCA COMMENTS (February 1, 2022)
		(7707)	Checklist for Infrastructure Projects is available on our website (https://trca.ca/app/uploads/2016/01/TRCA-PRE-CONSULTATION-CHECKLIST.pdf), and should be used as a mide to your pormit
			subductions be used as a guide to your permit submission. The permit application form, together with additional submission checklist and guidelines are also available on our website should be used as appropriate to inform the development of your application. These can be found under the Planning and
			Permitting, Environmental Assessment section of the TRCA website at: http://www.trca.on.ca/planning-services-permits/environmental-assessment.dot#check.
			Please include a digital copy of all submitted material. Materials must be submitted in PDF format, with drawings pre-scaled to print on
			11"x17" pages. Materials may be submitted via e-mail (if less than 25 MB), or through file transfer protocol (FTP) sites (if posted for a minimum of two weeks).
10.	-		TRCA staff encourage the Enbridge team to contact TRCA during detail design stages to ensure that the design has adequately
			considered impacts to, and caused by, the floodplain. Additionally, TRCA recommend locating all equipment staging, stockpiling and temporary facilities outside of the Regulatory
			floodplain. Staff can provide updated floodplain mapping if required by Enbridge.
11.	•	•	Erosion and sediment control (ESC) measures should be implemented to mitigate erosion
			and sediment processes during construction. At the detailed design stage, please provide

ITEM	TRCA COMMENTS (November 18, 2021)	Enbridge/Stantec RESPONSE (January 6, 2022)	TRCA COMMENTS (February 1, 2022)
			comprehensive ESC plans as part of associated applications. The ESC plan should be consistent with the Erosion and Sediment Control Guideline for Urban Construction (December 2019). The most up to date guideline can be found on the Sustainable Technologies Evaluation Program (STEP) website at www.sustainabletechnologies.ca
		1	Enbridge should identify appropriate design measures to mitigate the risk of debris hitting the pipeline during a Regional Storm event in detailed design.
	-		Under Section 7.2 'Contingency' a contingency plan should be created and submitted at the design stage to address the risk of flooding from the Don River during construction of the permanent and temporary pipeline replacement.
	•	ı	At the detailed design stage please include TRCA's Standard Notes to the drawings. The note can be found in the following links: http://www.trca.on.ca/dotAsset/93458.pdf

Filed: 2022-05-26, EB-2022-0003, Exhibit I.PP.14, Attachment 1, Page 34 of 38



Stantec Consulting Ltd. 100-300 Hagey Boulevard, Waterloo ON N2L 0A4

February 18, 2022

File: 160951293

Nathan Jenkins, H.B.Sc. (Env), M.PI., RPP Toronto Region Conservation Authority 101 Exchange Ave Concord, Ontario L4K 5R6

Dear Nathan Jenkins,

Reference: CFN 59825: TRCA Comments on Environmental Report prepared for NPS 20 Don River Pipeline Relocation Project

Enbridge Gas Inc. (Enbridge) circulated a Notice of Study Commencement and Virtual Open House for the NPS 20 Don River Relocation Project (the Project) to various agencies, including the Toronto and Region Conservation Authority (TRCA), on October 26, 2021. TRCA responded to that notice on November 18, 2021, indicating that the TRCA have reviewed the notice and the publicly available reference materials as presented at the project's Virtual Open House. Enbridge responded to these comments on January 5, 2022.

TRCA provided subsequent comments on February 2, 2022. Enbridge's responses to these comments are provided below in **Table 1**.

Enbridge would like to thank the TRCA for their comments and note their commitment to working with TRCA through the permitting phase of the Project. Enbridge would also like to reiterate that the Project is being conducted in coordination with and as a direct result of Waterfront Toronto's activities. As the OPCC review period has ended, and to ensure timely execution of the work, Enbridge will file its LTC application and continue to work with the TRCA to address any concerns with the Project prior to obtaining a permit.

If you have any questions or require anything further, please do not hesitate to contact the undersigned.

Regards,

Laura Hill M.Env.Sc. Project Manager Mobile: (613) 862-9895 laura.hill@stantec.com

c: Tanya Turk, Chuck Reany, Stephanie Muller (Enbridge) Zora Crnojacki, Chair, Ontario Pipeline Coordinating Committee

 $bk \label{label} $$ k \lcd1215-f01\work_group \label} $$ 1293\true-160951293\log_correspondence\log_correspondence_record\received\true_20220201\let_160951293_true-fn59825-2022021\let_response_fn1.dox $$$ $$ 1293\true-fn1.dox $$$ $$ 1293\true-fn1.dox $$$ 1293\tr$

February 18, 2022 Nathan Jenkins, H.B.Sc. (Env), M.Pl., RPP Page 2 of 5

Reference: CFN 59825: TRCA Comments on Environmental Report prepared for NPS 20 Don River Pipeline Relocation Project

Table 1: Comment Response

ITEM	TRCA COMMENTS	Enbridge/Stantec RESPONSE	TRCA COMMENTS	Enbridge/Stantec Response			
	(November 18, 2021)	(January 6,2022)	(February 1, 2022)	(February 18, 2022)			
Genera	General						
1.	As the preferred route for the relocated Enbridge line appears to be close to the Don Roadway Flood Protection Landform (FPL). It's important that the installation and removal of the pipeline does not effect the Don Roadway FPL. The ER should consider how the alignment of the temporary pipeline will avoid negatively impacting the FPL from installation, operation, to decommissioning. This will also need to be carried into detaileddesign and construction.	Enbridge notes that the Corktown Commons FPL is located approximately 350 m north of the preferred route and is not expected to be intersected or impacted by the preferred routeor any temporary workspace.	Unaddressed - The West Don FPL (CorktownCommons FPL) is wholly separate in geography and purpose from the Don Roadway FPL. The Don Roadway FPL is located along the Don Roadway just south of Lakeshore Blvd E, which is close to the proposed pipeline route. The latest design of the Don Roadway FPL can be obtained from Waterfront Toronto. It remains unclear how the preferred route forthe relocated Enbridge line will consider and avoid/mitigate impacts to the Don Roadway Flood Protection Landform (FPL) as this was not a consideration in the final ER. It is critical that the installation and removal of the Enbridge Phase 1 and 2, temporary and permanent pipeline, does not impact the Don Roadway FPL. Enbridge must ensure this is addressed in the next phase of work as this will need to be carried into detailed design which considers how the alignment of the temporary pipeline will avoid negatively impacting the FPL from installation, operation, to decommissioning. This will also need to be carried into detailed design and construction in order to receive necessary permit authorization from TRCA under O.Reg 166/06.	Enbridge is continuing to coordinate project activities with Waterfront Toronto for the temporary bypass location, on the south side of Lake Shore Boulevard. The location will be above ground, in line with and on-top of the south sidewalk of Lake Shore Bridge north of the Don Roadway FPL. The final pipeline placement will be further north, on the Keating Railway Bridge, within a designated, protected, utility corridor. The Don Roadway FPL is located at least 15 m south of the Lake Shore Bridge and is currently proposed to be separated from Lake Shore Bridge by a sheet pile wall			
2.	It is critical that any pipeline placement on the Lakeshore bridge be adequately protected from any shipping or dredging activities in the area in both Phase 1 and 2 of the Preferred Alternative. Please provide clarification on any setbacks for working in the vicinity of the pipeline that could interfere with Sediment and Debris ManagementArea operations.	Enbridge will work with Ellis Don (and any other subcontractors assigned to the Waterfront Toronto PLFPEI project) so that the existing pipeline currently on the Keating Railway Bridge has the necessary protection from all shipping and dredging activities. As part of the protection methods in place for thispipeline, Enbridge Gas Damage Prevention will coordinate with the constructor to ensure there is Vital Main Standby in place which consists of an Enbridge Inspector who will remain on site while work is taking place around this gas main.	Unaddressed Future shipping and dredging activities in and around the preferred route should be addressed in the report. Heavy equipment andmarine shipping will be operating adjacent andunderneath the new Lake Shore Bridge. The design of the pipeline crossing must take these activities into account and Enbridge infrastructure must be properly protected to allow long-term dredging activities to proceed unfettered. The Environmental Report should be revised to consider future dredging activities under the socio-economic section of the report.	Enbridge will continue to work with Waterfront Toronto on the locations for the gas pipeline for both Phase 1 and 2 of the relocation project to address the concerns of the TRCA. Specifically, with regards to the permanent pipeline location (Phase 2) in the Utility Corridor, Enbridge will work with Waterfront Toronto and seek confirmation from them that their Utility Corridor design incorporates the required safety considerations to ensure the protection of utilities (including the gas pipeline), in the Utility Corridor, against any maintenance and dredging activities required in the SDMA.			

February 18, 2022 Nathan Jenkins, H.B.Sc. (Env), M.Pl., RPP Page 3 of 5

Reference: CFN 59825: TRCA Comments on Environmental Report prepared for NPS 20 Don River Pipeline Relocation Project

Table 1: Comment Response

ITEM	TRCA COMMENTS	Enbridge/Stantec RESPONSE	TRCA COMMENTS	Enbridge/Stantec Response
	(November 18, 2021)	(January 6,2022)	(February 1, 2022)	(February 18, 2022)
3	This assessment of a preferred route should consider holistic assessment and study of all the various proposed alternative routes. As previously advised in the 2020 review of alternative routes for the proposed NPS 20 Relocation TRCA staff have significant concern with any relocation within 10 metres of the limits of the existing TRCA West Don Flood Protection Landform (FPL), including at the intersection of Queen Street, King Street and River Street. TRCA staff requires that the final Environmental Report (ER) consideration of 'Access and Land Requirements' include an evaluation of the relocations impacts to the FPL and associated socio-economic impacts prior to any Leave to Construct. Should an alternative other than what is shown as the preliminary preferred route be chosen then site-specific field investigations and technical reports by a qualified specialist will be required to demonstrate that there will be no impact to the integrity, form and function of the FPL.		Unaddressed All evaluated alternative routes have the potential to impact the West Don Flood Protection Landform (WDFPL), an existing critical flood protection infrastructure for theDon River. While the preferred alternative route does not conflict with the WDFPL thisshould be considered in the holistic assessment for the pipeline's relocation. Section 4.3.11 – Infrastructure, and section 6.0 Cumulative effects assessment, should be revised to include the existing and future planned flood protection landforms as constraints that were evaluated when generating route options for the pipeline. If Enbridge does not plan to further update the ER please ensure these comments are carriedforward to the design and permitting stage.	The presence of the WDFPL is discussed in Section 4.1.6 of the ER. There is no anticipated interaction identified between the preferred route and the WDFPL. As there is no anticipated interaction between the project and the WDFPL, there are no anticipated residual effects, and therefore, a cumulative effects assessment is not required. Enbridge will consider TRCA's comments during detailed design and during the TRCA permitting process.
4	On confirmation from Enbridge that the proposed installation is not located within the FPL, TRCA staff will also require a site-specific enhanced construction plan for any work in close proximity of the existing West Don FPL, as needed. This enhanced monitoring plan must be designed by Enbridge to the satisfaction of TRCA for any of the Alternative and Tie-In Routes referenced above prior to any Leave to Construct for these routes.	The Project is not in close proximity to theFPL.	Please confirm this response also applies to the Don Roadway FPL.	Confirmed. Please refer to the response to Item 1.
5.	TRCA also requests clarification on the requirement for Feeder Stations under the Preferred Alternative #1 as it remains unclear if Station A required with the preferred route and the proposed station is located within the floodplain of the Don River within the associated Special Policy Area.4. Additionally, during this ER assessment it must be demonstrated to TRCA that there will be no impacts on the Regional Flood Plain for the lower Don River. The assessment must consider access and ongoing maintenance requirements for under the Preferred Alternative Route as a part of the Sediment and Debris Management Area (SDMA) which requires regular dredging and mitigation for ice passage on the Don River.		Noted	-
6.	Please also be advised of the Coxwell Bypass stormwater management tunnel and shaft connections, currently under construction, in the area of your works which may have the potential to affect the preferred alignment. Please coordinate with the City of Toronto regarding these works; in addition to potential tertiary impacts to parks, trails, and municipal real estate which may be impacted by this work.	Noted.	Noted	-

February 18, 2022 Nathan Jenkins, H.B.Sc. (Env), M.Pl., RPP Page 4 of 5

Reference: CFN 59825: TRCA Comments on Environmental Report prepared for NPS 20 Don River Pipeline Relocation Project

Table 1: Comment Response

ITEM	TRCA COMMENTS	Enbridge/Stantec RESPONSE	TRCA COMMENTS	Enbridge/Stantec Response
	(November 18, 2021)	(January 6,2022)	(February 1, 2022)	(February 18, 2022)
7		-	Please be advised that the preferred route appears to fall within the Intake Protection Zone (IPZ), Highly Vulnerable Aquifers (HVA), vulnerable areas under the Credit Valley - Toronto and Region - Central Lake Ontario Source Protection Plan (CTC SPP). TRCA supports the legislated protection of municipal drinking water sources through the Clean Water Act and acts as a technical advisor to municipalities in their role for implementing some aspects of the CTC SPP. For more information please visit http://www.ctcswp.ca/ .	Noted.
8		-	Please include the Greenbelt Plan in policy review as the Don River has been added as an Urban River Valley Area in 2017. Please address how the proposed works and abandonment will attempt to meet Section 6 and Section 3.2.4 of the Plan. https://files.ontario.ca/greenbelt-plan-2017-en.pdf	Natural gas pipelines are included in the definition of "infrastructure" in the Greenbelt Plan (2017) and are permitted in Urban River Valley Areas (Section 6.2.3). The Project is a relocation of an existing pipeline that currently services the City of Toronto's needs. As noted in Section 6.2.4 of the Greenbelt Plan, Protected Countryside Policy 3.2.4 does not apply.
TRCA Permitting	Requirements for Detail Design Application			
9.		-	As noted in the ER, permits in accordance with Ontario Regulation 166/06 are required from TRCA prior to project construction. Please submit the detailed design drawings, together with	Noted.
			the appropriate reports and documents. The TRCA Complete Submission Checklist for Infrastructure Projects is available on our website (https://trca.ca/app/uploads/2016/01/TRCA-PRE-CONSULTATION-CHECKLIST.pdf), and	
			should be used as a guide to your permit submission. The permit application form, together with additional submission checklist and guidelines are also available on our website should be used as appropriate to inform the development of your application. These can be found under the Planning and Permitting, Environmental Assessment section of the TRCA website at:	
			http://www.trca.on.ca/planning-services-permits/environmental-assessment.dot#check.	
			Please include a digital copy of all submitted material. Materials must be submitted in PDF format, with drawings pre-scaled to print on 11"x17" pages. Materials may be submitted via e-mail (if less than 25 MB), or through file transfer protocol (FTP) sites (if posted for a minimum of two weeks).	

February 18, 2022 Nathan Jenkins, H.B.Sc. (Env), M.Pl., RPP Page 5 of 5

Reference: CFN 59825: TRCA Comments on Environmental Report prepared for NPS 20 Don River Pipeline Relocation Project

Table 1: Comment Response

ITEM	TRCA COMMENTS (November 18, 2021)	Enbridge/Stantec RESPONSE (January 6,2022)	TRCA COMMENTS (February 1, 2022)	Enbridge/Stantec Response (February 18, 2022)
10.	-	-	TRCA staff encourage the Enbridge team to contact TRCA during detail design stages to ensure that the design has adequately considered impacts to, and caused by, the floodplain. Additionally, TRCA recommend locating all equipment staging, stockpiling and temporary facilities outside of the Regulatory floodplain. Staff can provide updated floodplain mapping if required by Enbridge.	Noted. Enbridge requests that floodplain mapping be provided to Stantec.
11.	-	-	Erosion and sediment control (ESC) measures should be implemented to mitigate erosion and sediment processes during construction. At the detailed design stage, please provide comprehensive ESC plans as part of associated applications. The ESC plan should be consistent with the Erosion and Sediment Control Guideline for Urban Construction (December 2019). The most up to date guideline can be found on the Sustainable Technologies Evaluation Program (STEP) website at www.sustainabletechnologies.ca	Noted.
12.	-	-	Enbridge should identify appropriate design measures to mitigate the risk of debris hitting the pipeline during a Regional Storm event in detailed design.	Noted.
13.	-	-	Under Section 7.2 'Contingency' a contingency plan should be created and submitted at the design stage to address the risk of flooding from the Don River during construction of the permanent and temporary pipeline replacement.	Noted.
14.	-	-	At the detailed design stage please include TRCA's Standard Notes to the drawings. The note can be found in the following links: http://www.trca.on.ca/dotAsset/93458.pdf	Noted.

Filed: 2022-05-26 EB-2022-0003 Exhibit I.SEC.1 Page 1 of 1

ENBRIDGE GAS INC.

Answer to Interrogatory from School Energy Coalition ("SEC")

Reference:
[General]
Question:
Please confirm if EGI plans to file ICM application to recover the cost for proposed

Please confirm if EGI plans to file ICM application to recover the cost for proposed project. If yes, in what year.

Response

INTERROGATORY

At this time, Enbridge Gas is not planning to file an ICM application to recover the cost for the proposed Project.

Filed: 2022-05-26 EB-2022-0003 Exhibit I.SEC.2 Page 1 of 1

ENBRIDGE GAS INC.

Answer to Interrogatory from School Energy Coalition ("SEC")

INTERROGATORY

Reference:

[B-1-1 p.2-3; C-1-1 p.9]

Question:

Please confirm, if the Keating Railway Bridge segment (the 154m segment at issue) of the NPS 20 gas main is disrupted due to construction for 1 to 2 years, then there will be no alternative supplies of natural gas to customers identified in Figure 3.

Response

See the response at Exhibit I.PP.8 part a).

Filed: 2022-05-26 EB-2022-0003 Exhibit I.SEC.3 Page 1 of 2

ENBRIDGE GAS INC.

Answer to Interrogatory from School Energy Coalition ("SEC")

INTERROGATORY

Reference:

[B-1-1 p.7; C-1-1 p.6]

Question:

The conflict between the existing natural gas main on the Keating Railway Bridge and the PLFPEI project is identified in 2018 and the deadline for relocation is 2023. The need to relocate the pipeline is identified more than 3 years before its deadline, please explain why EGI does not consider IRP evaluation.

Response

The conflict with the PLFPEI project identified in 2018 gave rise to the project proposed in Enbridge Gas's EB-2020-0198 application, which was planned to be placed into service in 2022. That application was subsequently withdrawn in early 2020, as changes to the PLFPEI project schedule allowed for reassessment of previously unfeasible alternatives.

The changes to the PLFPEI project schedule and the termination of the Company's licence to occupy the Keating Railway Bridge by the City of Toronto resulted in significant changes to the timing and nature of the Project Need in early 2021. As a result, Enbridge Gas must remove the NPS 20-inch natural gas main from the Keating Railway Bridge by April 30, 2023.

As discussed in Exhibit C, Tab 1, Schedule 1, given that i) the IRP Framework was issued on July 22, 2021, long after the commencement of the preliminary stages of Project development; and ii) Enbridge Gas is legally obligated to remove the existing gas main in less than one year from the time of filing this response, it is not possible for Enbridge Gas to complete an IRP assessment, design a portfolio of IRPAs, propose and gain OEB approval for an IRP Plan, and subsequently implement and confirm the achievement of peak period demand reductions within this timeframe.

Filed: 2022-05-26 EB-2022-0003 Exhibit I.SEC.3 Page 2 of 2

Further, the NPS 20-inch natural gas main that is the subject of this application is critical infrastructure within the City of Toronto.

Filed: 2022-05-26 EB-2022-0003 Exhibit I.SEC.4 Page 1 of 1

ENBRIDGE GAS INC.

Answer to Interrogatory from School Energy Coalition ("SEC")

INTERROGATORY

Reference:

[B-1-1 p.7]

Question:

As the conflict is identified in 2018, please confirm if EGI and Waterfront Toronto have discussed the possibility of allowing EGI to relocate the Keating Railway Bridge segment before the construction of the PLFPEI project.

Response

Enbridge Gas and Waterfront Toronto discussed relocating the pipeline from the Keating Railway Bridge prior to the construction of the PLFPEI project. The only viable solution identified at that time to meet the required PLFPEI project schedule was proposed as part of the Company's EB-2020-0198 application. As a result of the change in the timing of the PLFPEI project schedule, Enbridge Gas reassessed several project alternatives that were originally deemed infeasible. This reassessment assisted Enbridge Gas in the development of the current proposed Project. The proposed Project requires the south half of the Lake Shore Bridge to be constructed and widened (as part of the PLFPEI project) to allow for the Temporary Bypass to be installed. The Permanent Relocation requires completion of the proposed utility corridor on the north side of the new Keating Railway Bridge (as part of the PLFPEI project). Please see Exhibit B, Tab 1, Schedule 1, Pages 7-11 for further details on project history.

Filed: 2022-05-26 EB-2022-0003 Exhibit I.SEC.5 Page 1 of 2

ENBRIDGE GAS INC.

Answer to Interrogatory from School Energy Coalition ("SEC")

INTERROGATORY

Reference:

[B-1-1 Attachment 4 p.1; D-1-1 Attachment 1 p.2]

Question:

EGI's original position regarding the cost responsibility of the project is that Enbridge Gas should be reimbursed for 100% of the project costs while EGI eventually agreed to that Waterfront Toronto will contribute \$5 million, or 21.3%, to the \$23.5 million budget. Please discuss the rationale for supporting EGI's original 100% reimbursement position and justify the \$5 million contribution from Waterfront Toronto.

Response

At the time of the EB-2020-0198 Application, it was Enbridge Gas's position that Waterfront Toronto was not an agent acting on behalf of the City of Toronto, resulting in the Project being treated as a third-party rebillable project where Waterfront Toronto would be responsible for 100% of the costs related to the relocation of the pipeline.

The City of Toronto did not agree with Enbridge Gas's position and on October 30, 2020, the City of Toronto submitted a Notice of Termination to Enbridge Gas indicating that the license to occupy the Keating Railway Bridge was terminated. The City of Toronto required Enbridge Gas to remove the NPS 20-inch natural gas main from the Keating Railway Bridge by May 2, 2022, which was subsequently extended to August 31, 2022.

The City of Toronto then commenced an application under Rule 14.05(3)(d) of the *Rules of Civil Procedure*, RRO 1990, Reg 194 against Enbridge Gas for an order requiring it to remove the NPS 20-inch natural gas main from the Keating Railway Bridge by August 31, 2022, at the sole expense of Enbridge Gas. The Court held that

¹ Exhibit B, Tab 1, Schedule 1, Attachment 1.

Filed: 2022-05-26 EB-2022-0003 Exhibit I.SEC.5 Page 2 of 2

Enbridge Gas will be liable to the City of Toronto for damages as a trespasser if it has not removed the pipeline from the Keating Railway Bridge by August 31, 2022². Following the Court Order, Enbridge Gas, Waterfront Toronto, and the City of Toronto negotiated a timeline that would allow Enbridge Gas to fully examine a lower cost alternative and meet the timelines provided by Waterfront Toronto. Additionally, Enbridge Gas secured a \$5 million contribution from Waterfront Toronto for the pipeline relocation and Waterfront Toronto agreed to cover the costs (i.e., construction, coordination, and consultation costs which the Court recognized as significant undertaking for an infrastructure project of this size) associated with building the utility corridor. Absent the negotiations, Waterfront Toronto and the City of Toronto had provided no upfront contribution towards the relocation of the pipeline off the Keating Railway Bridge.

For additional context, please see the response to Exhibit I.STAFF.3 part a) and part b) i) for justification of the \$5 million contribution from Waterfront Toronto.

² Exhibit B, Tab 1, Schedule 1, Attachment 2.

Filed: 2022-05-26 EB-2022-0003 Exhibit I.SEC.6 Page 1 of 1

ENBRIDGE GAS INC.

Answer to Interrogatory from School Energy Coalition ("SEC")

INTERROGATORY

Reference:

[C-1-1 p.2-3]

Question:

Please explain whether the permanent relocation of the 154m of NPS 20 gas main to the location of the proposed temporary bypass is possible.

Response

It is not possible to use the location of the Temporary Bypass for the permanent relocation of the pipeline. The Temporary Bypass will rest upon temporary supports located along a pedestrian sidewalk on the Lake Shore Bridge. This temporary location is only possible during PLFPEI project construction when access to the public is restricted.

Filed: 2022-05-26 EB-2022-0003 Exhibit I.SEC.7 Page 1 of 2

ENBRIDGE GAS INC.

Answer to Interrogatory from School Energy Coalition ("SEC")

INTERROGATORY

Reference:

[D-1-1 p.1]

Question:

Regarding project cost and economics, please:

- a) provide explanations specific to this project that justifies the 30% contingency included in the cost estimates;
- b) provide cost details for each item in Table 1;
- c) provide EGI's proposed depreciation plan for the cost of the proposed project;
- d) explain whether EGI will treat any of the cost associated with the temporary bypass as capital expenditure and future rate base for cost recovery purpose?

Response

- a) Please see the response to Exhibit I.STAFF.3 part f).
- b) Cost details are provided in Table 1 below.

Table 1: Cost Details

<u>Item</u>	Description	Explanation
<u>Item</u> <u>No.</u>		
		Costs related to materials to build the Temporary
1.0	Material Costs	Bypass and Permanent Relocation.
		Costs related to the construction contractor and sub-
2.0	Labour Costs	contractors.
	External Permitting,	Costs related to permitting and land easements and/or
3.0	Land	temporary workspace.

Filed: 2022-05-26 EB-2022-0003 Exhibit I.SEC.7 Page 2 of 2

		Costs for all consulting services and other vendor costs that aren't related to the construction contractor costs, such as survey/topographical studies, drafting, environmental assessments, environmental protection,
		engineering, geotechnical, NDE, regulatory,
4.0	Outside Services	hydrostatic testing and legal costs.
5.0	Direct Overheads	Costs include overheads directly related to the project, expenses, and internal labour.
6.0	Contingency Costs	Costs applied to the various Project components that are reflective of each component's level of development, risk profile and expected construction characteristics.
7.0	Direct Capital Costs	Summation of Items 1.0 - 6.0.
8.0	Indirect Overheads	Overhead costs that can be linked to the creation of capital and support the production or construction of an asset however cannot be directly associated with any particular asset or working group. Examples include Engineering, Finance and Procurement support.
9.0	IDC	Capitalized interest is calculated by taking the previous month end account balance of the Project plus one half of the current month end additions multiplied by the OEB prescribed interest rate using the simple interest method.
10.0	Total Project Costs	Summation of Items 7.0 – 9.0.
11.0	Less: CIAC	Costs contributed to the project by Waterfront Toronto.
12.0	Net Project Costs	Total Project Costs (Item 10.0) less CIAC (Item 11.0).

- c) Please see the responses to Exhibit I.ED.3 and Exhibit I.PP.5.
- d) Please see response to Exhibit I.PP.7 a).

Filed: 2022-05-26 EB-2022-0003 Exhibit I.Toronto.1 Page 1 of 1

ENBRIDGE GAS INC.

Answer to Interrogatory from City of Toronto ("Toronto")

INTERROGATORY

Question(s):

Please confirm that Enbridge will, upon request by Toronto, provide updated alignment sheets for the Project to Toronto.

Response

Confirmed. Enbridge Gas will circulate the final alignment plan to the City of Toronto for approval during the Toronto Public Utilities Coordinating Committee drawing circulation process. Should the alignment need to change once construction commences, the City of Toronto will be engaged.

Filed: 2022-05-26 EB-2022-0003 Exhibit I.Toronto.2 Page 1 of 1

ENBRIDGE GAS INC.

Answer to Interrogatory from City of Toronto ("Toronto")

INTERROGATORY

Question(s):

Please confirm that Enbridge will, if requested by Toronto, provide as-built plans of its Project to Toronto.

Response

Confirmed. As per standard company practice, Enbridge Gas will supply as-built drawings once the project construction has been completed.

Filed: 2022-05-26 EB-2022-0003 Exhibit I.Toronto.3 Page 1 of 1

ENBRIDGE GAS INC.

Answer to Interrogatory from City of Toronto ("Toronto")

INTERROGATORY

Reference:

Application and Evidence EB-2022-0003, Exhibit C, Tab 1, Schedule 1, page 1 of 12

Preamble:

Enbridge's "Figure 1: Location of the Project and Preferred Route" and associated text indicates that its proposed temporary bypass and its proposed permanent relocation of its pipeline pass over the mouth of the Don River.

Question(s):

Please confirm that Enbridge will provide, if requested by Toronto complete, sitespecific water crossing plans and specifications for the Project.

Response

A water crossing plan is normally developed for a pipeline crossing a watercourse using an open cut or trenchless technology construction method. This Project involves a temporary above-ground bypass installed on the proposed sidewalk on the south side of the Lake Shore Bridge, followed by the permanent relocation to the above-ground utility corridor located on the north side of the proposed Keating Railway Bridge. Neither phase of the project will be crossing through or under the watercourse.

For each of the two phases related to this project, Enbridge Gas will consult with the City of Toronto Bridges, Structures and Expressway ("BSE") team and partake in the Toronto Public Utilities Coordinating Committee drawing review process per City of Toronto standards for third-party construction. These drawings will detail the proposed running line and specifications for the construction of the Project. The Project Environmental Report, found at Exhibit F, Tab 1, Schedule 1, Attachment 1, includes details on all environmental measures to be put in place as part of this Project. Enbridge Gas will obtain all required municipal consent permits/approvals.

Filed: 2022-05-26 EB-2022-0003 Exhibit I.Toronto.4 Page 1 of 1

ENBRIDGE GAS INC.

Answer to Interrogatory from City of Toronto ("Toronto")

INTERROGATORY

Reference:

Application and Evidence 2022-02-24, Exhibit F, Tab 1, Schedule 1, page 5 of 7

Preamble:

Enbridge indicates that it will prepare an Environmental Protection Plan for the Project.

Question(s):

Please:

- a) confirm that Enbridge will provide the Project-specific Environmental Protection Plan on request to Toronto;
- b) if this Environmental Protection Plan has not been completed, confirm when it will be completed, and;
- c) if it has not been completed, consult with Toronto on its preparation.

Response

- a) Confirmed.
- b) The EPP will be prepared prior to construction of the Project.
- c) Enbridge Gas will consult with the City of Toronto so that any specific environmental sensitivities of concern to the City of Toronto are captured within the EPP.

Filed: 2022-05-26 EB-2022-0003 Exhibit I.Toronto.5 Page 1 of 2

ENBRIDGE GAS INC.

Answer to Interrogatory from City of Toronto ("Toronto")

INTERROGATORY

Reference:

Environmental Report, page 72

Preamble:

Enbridge's Environmental Report states: "Although rare in occurrence, it is plausible that accidents or emergency events may arise due to an unforeseen chain of events during the project's construction or operational life. Due to the rarity and magnitude of such events, they have not been assessed here, as they are extreme in nature when compared to the effects of normal construction and operation activities and require separate response plans.

Question(s):

Please:

- a) confirm that Enbridge will, on request by Toronto, provide its emergency response plans for the construction and operation of the Project;
- b) confirm if Enbridge will have an emergency response team available in the event of an emergency in its proposed pipeline, and their response time (accounting for downtown traffic conditions):
- c) advise if Enbridge will conduct emergency training exercises for the proposed pipeline. If so:
 - i. please describe these exercises, and;
 - ii. will Enbridge share details of, and invite Toronto emergency staff to observe and participate in, these exercises.

Response

a) Confirmed.

Filed: 2022-05-26 EB-2022-0003 Exhibit I.Toronto.5 Page 2 of 2

b) Enbridge Gas has an emergency response team available on-call 24/7 as part of regular operations. The nearest field office is located at Enbridge's Station B facility (405 Eastern Ave). This facility is located approximately 4 km from the Project area. The Company aims to achieve a 45-minute response time.

c) Enbridge Gas provides natural gas Awareness training to first responders in its distribution area as part of its external outreach program. Enbridge Gas's Emergency Programs Office and Technical Training Department continually offer and deliver this awareness training and simulated exercises to municipal fire and emergency services departments. The first responders can participate in training sessions at the Technology and Operations Centre's ("TOC") Streetscape in Markham, Ontario. The Streetscape is the hallmark of the Technology and Operations Centre and was designed to provide the most comprehensive and realistic training facility for a natural gas utility in Canada. The Streetscape's distribution system can operate with compressed air to simulate natural gas, offering a flexible and safe environment for training. This allows participants to practice emergency procedures in a safe, realistic environment and see the tools and equipment Enbridge Gas uses when called to an emergency. This natural gas awareness training can be coordinated and set up with the City of Toronto's first responders upon request by the City of Toronto.

Filed: 2022-05-26 EB-2022-0003 Exhibit I.Toronto.6 Page 1 of 1

ENBRIDGE GAS INC.

Answer to Interrogatory from City of Toronto ("Toronto")

INTERROGATORY

Question(s):

Please confirm:

- a) the name of the corporate entity(s) that will (1) own and (2) operate Enbridge's proposed pipeline, and;
- b) if there are multiple corporate entities, their relationship to each other.

Response

a) and b) The name of the corporate entity that will own and operate the proposed pipeline is Enbridge Gas Inc.

Filed: 2022-05-26 EB-2022-0003 Exhibit I.Toronto.7 Page 1 of 1

ENBRIDGE GAS INC.

Answer to Interrogatory from City of Toronto ("Toronto")

INTERROGATORY

Question(s):

Please confirm that Enbridge will comply with all Toronto bylaws and obtain all necessary approvals, permits, licences, and certificates required to construct, operate and maintain the Project.

Response

Confirmed.